# Traffic Management & **Road Safety Committee Agenda & Reports**

3 September 2024

### **Our Vision**

A City which values its heritage, cultural diversity, sense of place and natural environment.

A progressive City which is prosperous, sustainable and socially cohesive, with a strong community spirit.

City of Norwood Payneham & St Peters 175 The Parade, Norwood SA 5067

Telephone 8366 4555

Email Website townhall@npsp.sa.gov.au www.npsp.sa.gov.au

Socials

f /cityofnpsp @cityofnpsp



Norwood Payneham & St Peters

### To all Members of the Traffic Management & Road Safety Committee

### **Committee Members**

- Cr Kevin Duke (Presiding Member)
- Cr Garry Knoblauch
- Cr Hugh Holfeld
- Mr Shane Foley (Specialist Independent Member)
- Mr Nick Meredith (Specialist Independent Member)
- Mr Charles Mountain (Specialist Independent Member)

### Staff

- Carlos Buzzetti (General Manager, Urban Planning & Environment)
- Gayle Buckby (Manager, Traffic & Integrated Transport)
- Rebecca van der Pennen (Engineer, Traffic & Integrated Transport)

#### NOTICE OF MEETING

I wish to advise that pursuant to Sections 87 and 88 of the Local Government Act 1999, the next Ordinary Meeting of the Traffic Management & Road Safety Committee, will be held in the Mayors Parlour, Norwood Town Hall, 175 The Parade, Norwood, on:

### Tuesday 3 September 2024, commencing at 10.00am

Please advise Gayle Buckby on 83664542 or email gbuckby@npsp.sa.gov.au, if you are unable to attend this meeting or will be late.

Yours faithfully

Mario Barone

**CHIEF EXECUTIVE OFFICER** 

City of Norwood Payneham & St Peters 175 The Parade, Norwood SA 5067

Telephone 8366 4555

Email Website townhall@npsp.sa.gov.au www.npsp.sa.gov.au

Socials





Norwood Payneham & St Peters

Page No.

1.		FIRMATION OF MINUTES OF THE TRAFFIC MANAGEMENT & ROAD SAFETY COMMITTEE TING HELD ON 15 AUGUST 2023	
2.	PRES	SIDING MEMBER'S COMMUNICATION	1
3.	STAF	F REPORTS	1
	3.1	PETITION – DAVIS ROAD, GLYNDE – TRAFFIC MANAGEMENT	2
	3.2	CONSULTATION REPORT FOR PROPOSED TRAFFIC MANAGEMENT DEVICES IN MARDEN AND ROYSTON PARK	8
4.	ОТНЕ	ER BUSINESS	. 18
5.	NEXT	Г MEETING	. 18
6.	CLOS	SURE	. 18

**VENUE** Mayors Parlour, Norwood Town Hall

**HOUR** 

**PRESENT** 

**Committee Members** 

Staff

APOLOGIES Mr Nick Meredith (Specialist Independent Member)

**ABSENT** 

### **TERMS OF REFERENCE:**

The Traffic Management & Road Safety Committee is established to fulfil the following functions:

- To make a final determination on traffic management issues which are referred to the Committee in accordance with the requirements of the Council's Local Area Traffic Management Policy ("the Policy"); and
- To consider proposals and recommendations regarding traffic and parking which seek to improve traffic management and road safety throughout the City, other than when the Manager has delegation to investigate and determine the matter.
- 1. CONFIRMATION OF MINUTES OF THE TRAFFIC MANAGEMENT & ROAD SAFETY COMMITTEE MEETING HELD ON 15 AUGUST 2023
- 2. PRESIDING MEMBER'S COMMUNICATION
- 3. STAFF REPORTS

### 3.1 PETITION - DAVIS ROAD, GLYNDE - TRAFFIC MANAGEMENT

**REPORT AUTHOR:** Manager, Traffic & Integrated Transport

GENERAL MANAGER: General Manager, Urban Planning & Environment

**CONTACT NUMBER:** 8366 4542 **FILE REFERENCE:** qA152007

ATTACHMENTS: A

### **PURPOSE OF REPORT**

The purpose of this report is to advise the Traffic Management & Road Safety Committee ("the Committee") of a Petition which has been received by the Council at its meeting held on at its meeting held on 3 June, 2024, regarding traffic management concerns on Davis Road, Glynde at the entry/exit to the Glynde Lodge Retirement Village (*Glynde Lodge*).

### **BACKGROUND**

The Petitioners are concerned that parked vehicles and street trees restrict visibility for motorists exiting the Glynde Lodge and have requested that the Council remove on-street parking and prune trees to provide sufficient sight distance.

A copy of the Petition is contained in Attachment A.

The Glynde Lodge Retirement Village is an established retirement living community consisting of 81 independent and assisted living units.

The Petition has been signed by a total of 74 citizens, which includes approximately 28 signatories who do not reside at the *Glynde Lodge*.

In accordance with the Council's *Privacy Policy*, the personal information of the Petitioners, (i.e. the street addresses) have been redacted from the Petition. The names of the signatories and the suburb which have been included on the petition have not been redacted from the petition.

### **RELEVANT STRATEGIC DIRECTIONS & POLICIES**

The relevant Goals contained in CityPlan 2030 are:

Outcome 1: Social Equity

Objective 1.2: A people friendly, integrated and sustainable transport network.

### Strategy:

1.2.4 Provide appropriate traffic management to enhance residential amenity.

### FINANCIAL AND BUDGET IMPLICATIONS

Not Applicable.

### **EXTERNAL ECONOMIC IMPLICATIONS**

Not Applicable.

### **SOCIAL ISSUES**

Not Applicable.

#### **CULTURAL ISSUES**

Not Applicable.

### **ENVIRONMENTAL ISSUES**

Not Applicable.

### **RESOURCE ISSUES**

Not Applicable.

### **RISK MANAGEMENT**

Risk have been managed by using professional engineering judgement to assess the traffic data (speed, volume and crash), the street layout and environment, and compliance with the relevant traffic-related Australian Standards and Guidelines.

The investigations outlined in this report have not identified any specific risk factors associated with the subject site.

### CONSULTATION

### Committee Members

Councillors Duke, Knoblauch and Holfeld are aware of the petition as it was tabled at the Council Meeting held on 3 June 2024.

### Staff

General Manager, Urban Planning & Environment City Aborist

### Community

Not Applicable.

### Other Agencies

Not Applicable.

### **DISCUSSION**

Glynde Lodge is located at 10-20 Davis Road, Glynde (north side) and there are two (2) driveway crossovers that provide both access and egress to the property. Correspondence with the Convenor of the Petition has confirmed that the concerns raised in the Petition apply to both crossovers.

### **Traffic Investigations**

Davis Road is 8.35 metres wide which allows for two-way movement as well as on-street car parking on both sides of the road. There are two (2) crossovers at Glynde Lodge, both of which provide entry and exit movements in a forward direction as set out below:

- the western-most crossover is 4.4 metres wide at the property boundary and 6.9 metres wide at the kerb, and is located sixty (60) metres to the east of the intersection of Davis Road and Barnes Road, refer *Photo 1*, below; and
- the eastern-most crossover (the main gate), is six (6) metres wide at both the boundary and at the kerb and is located fifty-five (55) metres to the east of the westernmost crossover, refer *Photo 2*, below.



Photo 1: Western driveway crossover



Photo 2: Eastern driveway crossover rand fire hydrant

Site inspections have been undertaken on four (4) separate occasions and at different times of the day and the following observations were made:

- there was a very low demand for on-street carparking during the site observations, with a maximum of four (4) cars parked near the Glynde Lodge at any one time;
- the eastern-most gate (main gate), has higher traffic volumes than the western-most gate because it
  provides access to a higher number of dwellings, the community centre, reception and visitor parking;
  and
- several residents of the Glynde Lodge were using mobility scooters and were observed to exit the site
  and ride illegally on the road.

Traffic data was collected on Davis Road, near Glynde Lodge in August 2020 and the results are set out below:

- the weekday traffic volume on Davis Road is considered as a local road, with 1940 vehicles per day (936 vehicles eastbound and 1004 vehicles westbound);
- the 85th percentile speed is 47km/h and the average speed is 40.2km/h;
- the morning peak hour is 217 vehicles from 8:00am to 9:00am (50 vehicles eastbound and 167 vehicles westbound);
- the afternoon peak hour is 175 vehicles from 3:00pm to 4:00pm (95 vehicles eastbound and 80 vehicles westbound); and
- no collisions have been reported to the Department for Traffic & Infrastructure within 200 metres of the Glynde Lodge within the five (5) years of available traffic data (2018-2022).

### Petition - Resident Concerns and Responses

There are four (4) specific issues raised in the Petition, which are listed below and a response to each issue is provided below each concern.

1. Residents of Glynde Lodge are faced with dangerous situations as they exit the property by car or as a pedestrian.

Responses to the concerns that relate to exiting the property by car are addressed in points 2 and 3 and responses to the concerns relating to pedestrian safety are set out below:

- The driveways within the Glynde Lodge property do not provide a separated footpath and as such, pedestrians are required to share the driveway with vehicles. The Glynde Lodge may consider improving pedestrian access by providing a dedicated pedestrian path and gate that is separated from vehicular traffic.
- Motorists exiting the eastern-most driveway have restricted visibility to pedestrians walking on the
  footpath from the east, caused by the solid front wall of Glynde Lodge that does not have a corner
  cutoff. The Glynde Lodge may consider improving sight lines to pedestrians on the footpath by
  reducing the height of the wall or providing a corner cut-off.

2. There are often cars parked on both sides of the road requiring cars travelling in both directions to weave in and out the parked cars.

There is a common perception that it is difficult for two cars to pass each other on streets that are between 7.1 metres and 9 metres wide, when there are cars parked on both sides of the road. Davis Road is 8.35 metres wide and as such, falls within this category.

Streets of this category are called 'yield' streets which require one motorist to yield to another motorist to pass. Depending on the number of parked vehicles, a 'yield' street becomes a single lane requiring slower, cooperative driving. This arrangement results in a natural traffic calming effect and as such, improves road safety.

The site inspections observed an extremely low on-street car parking demand and confirmed that Davis Road operates satisfactorily as a 'yield' street.

3. Cars are regularly parked on the road right up to the edge of the exits/entrances of Glynde Lodge, requiring drivers to move too far onto the road creating a dangerous hazard. The residents of, and visitors to Glynde lodge propose no parking areas be implemented at the entrances and clearly marked with yellow lines.

Parking on both sides of a driveway is a typical situation throughout the City and sight distance constraints caused by parked vehicles at the interface of a driveway and roadway are common. Parked vehicles are a temporary obstruction, and it is generally possible to achieve sufficient visibility by manoeuvring a vehicle slowly and using gaps in the parking. Residents of Glynde Lodge have an advantage over other residents in the street, because they exit in a forward direction which enables better visibility that when reversing from a driveway.

In accordance with the Australian Road Rules, vehicles are permitted to park up to the edge of a driveway but must not obstruct the driveway. As such, the Council does not install parking restrictions on either side of a driveway unless there are extenuating circumstances that restrict access.

The eastern-most crossover (main gate) provides access to most of the Glynde Lodge dwellings, as well as the reception building and visitor parking. As such, this driveway generates a higher traffic volume than a typical private driveway, which could justify the need for a higher provision of sight distance. As such, parking restrictions could be provided on the western side of the driveway to provide better visibility to vehicles approaching from the west.

It is noted that the eastern-most crossover does not include a splay (i.e. the crossover is not wider at the kerb line that at the property boundary) and as such, exiting drivers cannot commence their turning manoeuvre until they have exited the property. The Glynde Lodge could consider applying to the Council to widen their crossover at the kerb to provide a splay. This would also result in forcing parked vehicles further from the exit on the east side and may improve visibility to vehicles approaching from the east.

4. The trees planted on the Northern side of Davis Road between Barnes Road and an entrance to Glynde Lodge are dense and obscure vision of cars turning from Barnes Road into Davis Road. The residents of, and visitors to Glynde Lodge request these trees are pruned allowing better visibility.

A sight distance assessment has been undertaken, and it was identified that exiting vehicles can position themselves to sufficiently see past the street trees. In addition, the City Aborist inspected the trees and provided the following advice.

"The subject trees are species Magnolia grandiflora 'little gem' and have been selected for this location following the substantial removal of trees in and around the adjacent site to allow for the recently completed development of 12 new dwellings on the corner of Davis Road and Barnes Road, Glynde.

The trees are typically quite shrubby in form whereby lower lateral branches extend from just above ground level from the trees main stem. To retain amenity and tree health, it is recommended the trees establish with this natural form, thus providing a substantial contribution to the cooling and a visual softening, as well as aesthetic value to this (increasing) densely built-up area.

Further to the above, Glynde has been identified as the area within this Council as that with lowest level of tree canopy cover, with a total of 12%. The suburb is typically hard to find suitable tree planting locations due to a mixture of industrial and residential use.

Whilst it is fairly typical for recently planted trees to provide some form of sight line obstruction in their establishment, this can occasionally be managed by careful formative pruning. This is also the case with the magnolia, however for the reasons outlined above it is preferred that this is avoided.

If deemed necessary, the trees could be formatively pruned to allow for greater sight line where the pruning does not remove more than 30% of the total crown mass, in this instance, thanks to successful establishment and planting (growth rates), the trees will be suitable for pruning, if necessary, within the next 4-5 years.

It is considered from an arboricultural and liveability perspective that the benefits of these trees to the greater community far outweighs the need for a slightly elevated level of driver awareness and care. As such, it is hoped that all other options are reasonably exhausted before the consideration of any tree removal, for example, the establishment of a yellow line west of the subject driveway crossover".

### **Future Traffic Management**

The Council has allocated funds in the 2023-2024 Budget to implement a 40km/h speed limit in the residential streets in the suburb of Glynde which includes Davis Road. The Council is currently waiting for final approval from the Department of Infrastructure and Transport and implementation will occur once received. An evaluation of the traffic data in Stepney, Maylands and Evandale found that vehicle speeds decreased overall by approximately 3-4km/h. As such, it is anticipated that vehicle speeds in Davis Road will reduce once the 40km/h is implemented which will provide more time for residents exiting the Glynde Lodge driveway.

The Glynde, Firle, Payneham, Trinity Gardens and St Morris Traffic Study undertaken in 2023, recommended that traffic calming measures be implemented in Davis Road, Glynde to reduce traffic speed. The multi-criteria analysis identified Davis Road as a *Priority 4* Action. The Council is currently preparing designs for the priority 1 and 2 actions, and Priority 3 and 4 actions will subsequently be undertaken, subject to evaluation of the outcome of the implementation of the 40km/h speed limit and future budget considerations.

### CONCLUSION

The traffic investigations and site observations concluded that the layout of the street and driveway are acceptable and there is no requirement to remove car parking or trees to increase sight distance when exiting the Glynde Lodge. However, it is acknowledged that the traffic volume at the main gate is higher than the volume at a typical driveway and may justify some car parking restrictions to provide a higher degree of visibility to approaching vehicles.

### **COMMENTS**

Older pedestrians can be vulnerable when walking or driving because a higher proportion of older people are frail, which can result in a higher crash severity, or they may have mobility, vision or hearing impairments that make walking and/or driving more difficult.

Traffic investigations do not generally consider the specific vulnerability of older road users because it is obligatory that people issued with Drivers Licences can are able to manage their own risk by driving in accordance with the Australian Road Rules and with consideration of the specific conditions of the road.

The Council regularly receives concerns from older citizens regarding difficulty egressing driveways and requests to remove on-street car parking either opposite their driveway or each side of their driveway. If these requests are acceded to without robust traffic engineering justification, there would be a significant loss of on-street parking across the City.

The Committee needs to consider whether there is justification to remove on-street car parking in front of Glynde Lodge as a special consideration to assist older drivers.

### **OPTIONS**

The Committee has the following options in respect to addressing the concerns of the petitioners.

#### Option 1

Do nothing. The Committee can decide that the investigations as set out in this report do not provide justification for the Council to remove car parking at this location.

This option is not recommended because it is acknowledged that the eastern-most crossover (main gate) generates higher traffic volumes than a typical private driveway.

### Option 2

The Committee can recommend to the Council that special consideration should be given residents of Glynde Lodge because they are older drivers that have specific needs. As such, a yellow line could be installed for a distance of ten (10) metres on both sides of both driveways, similar to the parking restrictions that are implemented at a public roadway. This option would improve sight distance for cautious drivers and allow more gaps between the Magnolia trees on the northern side of the western driveway.

This option is not recommended because it is not warranted and would set a precedent for the Council, that result in a significant loss of on-street car parking across the City.

### Option 3

The Committee can recommend to the Council that the investigations have identified that the traffic volume generated at the eastern-most driveway and crossover (main gate) is higher than at a typical private driveway and as such, it is justified to improve sight distance to vehicles approaching from the west by installing a No Stopping line for a distance of ten (10) metres.

This option is recommended because it provides a practical solution based on professional engineering judgement.

### **RECOMMENDATION**

- 1. That the Petition (as contained in **Attachment A**), that was received by the Council at its meeting held on 3 June, 2024, be received and noted.
- 2. That a ten (10) metre long section of parking be removed on the west side of the eastern-most crossover (main gate) to provide improved sight distance to vehicles approaching from the west.
- 3. That the Petitioners be informed that there are future traffic management initiatives that the Council is introducing that include Davis Road that will improve road safety as set out below:
  - an area-wide 40km/h speed limit that includes Davis Road will be implemented in the coming months; and
  - the Glynde, Firle, Payneham, Trinity Gardens and St Morris Traffic Study identified that traffic calming in Davis Road is a Priority 4 Action, to be undertaken in the future.
- 4. That the Petitioners be informed that some safety initiatives have been identified that could be undertaken by the Glynde Lodge within the property, namely:
  - pedestrian safety could be improved by providing a dedicated pedestrian path and gate adjacent to the driveways that is separated from vehicular traffic;
  - visibility to pedestrians on the footpath could be by reducing the height of the front wall or providing a corner cut-off at the main gate;
  - the eastern-most crossover could be reconstructed to provide a splay to improve vehicle manoeuvrability; and
  - educate residents that it is illegal for users of mobility scooters to ride on a public roadway, except when crossing a road.
- That the Petitioners be thanked for bringing their concerns to the Council's attention and be advised of the outcomes of the investigations which have been undertaken.

# **Attachment A**

Petition Davis Road, Glynde Traffic Management

### STATUTORY DECLARATION

State of South Australia - Oaths Act 1936

MR28 08/21

DECEMEN

I,	Janne McDonald Todd	(Chairperson Resi	FRONT COUNTER dents' Committee)
		[full name]	Z * MAT 2024
do sol	lemnly and sincerely declare th	hat	CITY OF NORWOOD PAYNEHAM & ST PETERS

The statements below are true and relevant.

- The residents of Glynde Lodge 10-20 Davis Road Glynde are faced with dangerous situations as they exit the property by car or as a pedestrian.
- 2. There are often cars parked on both sides of the road requiring cars travelling in both directions to weave in and out the parked cars.
- Cars are regularly parked on the road right up to the edge of the exits/entrances of Glynde Lodge, requiring drivers to move too far onto the road creating a dangerous hazard.
- 4. The residents of, and visitors to Glynde lodge propose no parking areas be implemented at the entrances and clearly marked with yellow lines.
- The trees planted on the Norther side of Davis Road between Barnes road and an entrance to Glynde Lodge are dense and obscure vision of cars turning from Barnes Road into Davis Road.
- 6. The residents of, and visitors to Glynde Lodge request these trees are pruned allowing better visibility.
- The residents of Glynde Lodge urge the City of Norwood, Payneham and St
  Peters to take immediate action on this matter before an injury, or death occurs
  because of poor visibility.

The signatures on the petition are genuine

And I make this solemn declaration conscientiously believing the same to be true, and by virtue of the provisions of the *Oaths Act 1936*.

Declared at \_\_\_\_\_\_ in the State of South Australia, this \_\_\_\_\_ day of \_\_\_\_\_\_ 20 MAY 2024 20 \_\_\_\_\_ Signature of person making this declaration [to be signed in front of an authorised witness]

Before me,

Signature of authorised witness

Craig William Dreyer
JP 33338
A Justice of the Peace
for South Australia

The residents of Glynde Lodge, 10-20 Davis Road Glynde, are faced with dangerous situations every day as they exit the property in cars, or as pedestrians, negotiate crossing the road.

The road is narrow, and cars are frequently parked on both sides of the road requiring cars travelling in both directions to weave in and out of the parked cars. Because cars are often parked on the road right up to the edge of the exit/entrance of Glynde Lodge, drivers are forced to encroach too far onto the road to see oncoming traffic creating a hazard for cars travelling along the road.

Additionally street trees have been planted along Davis Road in front of (address of property next door). The foliage of these trees is very dense from the ground to (measure)

According to SafeWork Australia, there were 1,292 road traffic accidents involving pedestrians from 2003-2016 (SafeWork Australia). While not all these accidents occurred due to poor visibility caused by inappropriate parking, it is clear that road safety is an issue that needs addressing.

We propose that no-parking zones be implemented, and clearly marked with yellow lines, near exits/entrances to Glynde Lodge. This simple change can significantly improve visibility for both drivers and pedestrians—making our roads safer for everyone.

We urge local authorities of the City of Norwood, Payneham and St Peters take immediate action on this matter before it's too late.

Please sign this petition if you believe in safer exits and streets for all residents and visitors to Glynde Lodge, 10-20 Davis Road, Glynde.

Name	Unit Number OR Address	Signature	Date
MKEANE	7		2/4/24
R Saccore	_		2/4/24
P. SACCOURE			2/4/24
5. Harris			is .
M. REILLY			24/24
R. TALOBI			2/4/24
K. DAVIES			2/4/24
A. COOMBS			2/4/24
Sue Butler			2/4/24
A. Stry Bos			3/4/24
R. Charleswork			3/4/24
Vicki Pselsel			3/4/24.
D. SCHNEEMILCH			5/4/24
PIPITZGERALIS			5/4/24
J. Cannon			5/4/24

Name	Unit Number OR Address	Signature	Date '
Declar P			4/5/24
Emma Trenaman	Lewiston		415124
farriet McClune	Nest Croydon		04/05/24
Julie Henley	Finder		4/8/24
Brig Henter	FINDON		4/8/24
Cathy Squillace	- Findon		4/5/24
Rae Summerton	Findon		4/5/24
Mara Chiera	Magill		415124
Mat Harris	Valelk		4/5/24
Matt Potter	SefforP		4.5.24
BANIELTURNES	Seral		4/5/24
PODIE HARRIS	CRAFERSW		4/5/24
THERON PHILS	CRAPERS WEST		45/24
INGUS RANKIME	NT BARKE		4/5/24
Jeb Smith	Codon Hills		4.5124
Ete Son M	Elath		4/5/24
Robat MORRIS	9/4ndo		4/5/
Alec Shan	Forute		4157
Ras Packer	Fairview		4/5/55
manda Kankine	Mr. Barker.		
tolly Keid	Rd Ath		4/5/34
Jain Reed	Ashta		415/24
Rosie Dubiel	colorettic		4-2-24
Janel Surma			415/24
Angela Honne	<u> </u>		4/5/24
1500ge MANAS			4/5/24
MICHAEZ MADDIGAN	2 (Existe		4/\$/24
Bronwyn Iruran			11/11

## 3.2 CONSULTATION REPORT FOR PROPOSED TRAFFIC MANAGEMENT DEVICES IN MARDEN AND ROYSTON PARK

**REPORT AUTHOR:** Manager, Traffic & Integrated Transport

GENERAL MANAGER: General Manager, Urban Planning & Environment

**CONTACT NUMBER**: 8366 4542 **FILE REFERENCE**: qA97859 **ATTACHMENTS**: A – D

### PURPOSE OF REPORT

The purpose of this report is to present a report to the Committee regarding the outcomes of the community consultation that was undertaken for the proposed installation of traffic management devices in the suburbs of Marden and Royston Park.

The report was considered by the Council at its meeting held on 1 July, 2024 and the Council resolved to refer the matter to the Traffic Management & Road Safety Committee for review.

#### **BACKGROUND**

There have been several steps which have culminated in the proposal to implement the installation of traffic management devices in the suburbs of Marden and Royston Park and these are set out below:

- The Council's Traffic Management & Road Safety Committee (the Committee), at its meeting held on 18
  August 2020, considered road safety concerns that have been raised by residents and property owners,
  and initial investigations that have been undertaken by staff and it was noted by the Committee that a
  detailed traffic report was warranted to assist in developing solutions to reduce traffic speed and
  volumes in Marden, Royston Park, Joslin and St Peters (east of Stephen Terrace).
- In 2021, the Council engaged Tonkin (Traffic Engineers) to prepare a detailed traffic report and prepare the *Marden, Royston Park, Joslin & St Peters Traffic Review (the Tonkin report)*.

The Committee considered the investigations, findings and recommendations set out in the *Tonkin Report* and recommended to the Council that:

- a 40km/h speed limit be implemented in the residential streets of Marden and Royston Park, the suburbs that carried the highest volumes of traffic (currently in progress); and
- three traffic management options be prepared in the suburbs that were identified as highest priority, in the suburbs of Marden & Royston Park.

At its meeting held on 1 November 2021, the Council subsequently endorsed the recommendations made by the Traffic Management & Road Safety Committee.

- In 2022, Infraplan and Intermethod (Traffic Engineers and Community Consultation Consultants), were engaged by the Council to undertake detailed traffic investigations, specifically for the suburbs of Marden and Royston (bound by Lower Portrush Road, Payneham Road, Battams Road and the O-Bahn Busway corridor) and prepare three (3) traffic management options for consideration by the Council, that would address the key traffic issues that were identified. This work included the facilitation of a community consultation process to identify which of the three options, if any, would be preferred by the community. Consultation was undertaken in April 2022 and a report was prepared, titled, 'Traffic Management in Marden & Royston Park: Community Consultation and recommendations' (the Infraplan/Intermethod report).
- The Committee subsequently considered the investigations, findings and recommendations set out in the *Infraplan/Intermethod Report* at its meeting held on 21 February 2023 and recommended to the Council that the traffic management devices as recommended in the report be implemented. The report was considered, and the Minutes of the Committee meeting are contained in **Attachment A**.

In November 2023, Intermethod (Traffic Engineers and Community Engagement Specialists) were
engaged by the Council to refine the concept designs and conduct community consultation regarding
the proposed traffic management devices proposed to be installed in the suburbs of Marden and
Royston Park, in the area bound by Lower Portrush Road, Payneham Road, Battams Road and the OBahn Busway corridor.

The outcomes of this consultation process are the subject of this report. A copy of the community consultation material (which includes the concept designs) is contained in **Attachment B**, and the report prepared by *Intermethod*, titled '*Engagement Feedback*, *Local Area Traffic Management in Marden and Royston Park*' (the consultation report), is contained in **Attachment C**.

### **RELEVANT STRATEGIC DIRECTIONS & POLICIES**

Reducing traffic speed in residential streets has the potential to support and facilitate the outcomes and objectives of the Council's Strategic Management Plan, *City Plan 2030.* 

### **Outcome 1: Social Equity**

A connected, accessible and pedestrian-friendly community.

- Objective 1.2: A people-friendly, integrated and sustainable transport and pedestrian network.
- Strategy 1.2.2: Provide safe and accessible movement for all people.
- Strategy 1.2.4: Provide appropriate traffic management to enhance residential amenity.
- Objective 1.4: A strong, healthy, resilient, and inclusive community.
- Strategy 1.2.2: Encourage physical activity to achieve healthier lifestyles and well-being.
- Strategy 1.4.3 Encourage the use of spaces and facilities for people to meet, share knowledge and connect.

### FINANCIAL AND BUDGET IMPLICATIONS

The Council has allocated \$280,000 in its Draft 2024-2025 Budget to undertake the preparation of detailed design and subsequent construction of the proposed traffic management in the suburbs of Marden and Royston Park.

### **EXTERNAL ECONOMIC IMPLICATIONS**

Not Applicable.

### **SOCIAL ISSUES**

Not Applicable.

### **CULTURAL ISSUES**

Not Applicable.

### **ENVIRONMENTAL ISSUES**

Not Applicable.

### **RESOURCE ISSUES**

The project is managed by staff, within existing resources. However, if the Council determines to endorse the preparation of alternative concept designs, this may delay the delivery of other projects and day-to-day tasks.

#### **RISK MANAGEMENT**

The Council has a duty of care to address concerns associated with traffic management and either eliminate, mitigate or manage risks that are identified following the analysis of data.

In doing so, the installation of physical traffic management devices or other traffic management controls are not always supported by the community. As such, the Council needs to consider and balance the reputational risk of implementing traffic control devices that are not supported by the majority of the community.

Risk Event	Risk Event	Impact Category	Risk Rating	Primary Mitigation	Impact Category	Residual Rating
	Vehicle collision resulting in death or serious injury	People	High 7	Installing traffic management devices	People	Medium 17
1		Reputation	Substantial 12		Reputation	Low 21
	Community not supporting the recommendations	People	Medium 19	Not installing traffic management devices	People	Low 21
		Reputation	Medium 19		Reputation	Low 21

### CONSULTATION

### Elected Members

All Elected Members have been informed of the proposed traffic management devices through previous Council reports.

### Staff

General Manager, Urban Planning & Environment General Manager, Infrastructure & Major Projects Manager, Strategic Communications and Advocacy.

### Community

The community consultation summary and processes are set out in the Discussion section of this report.

### • Other Agencies

The following agencies have been consulted:

- Department for Infrastructure and Transport (DIT)
- South Australian Public Transport Authority (SAPTA)
- SAPOL

#### DISCUSSION

Intermethod (consultants) was engaged by the Council to refine and consult affected citizens and other stakeholders, on the concept designs for the traffic management devices in the suburbs of Marden and Royston Park, in the area bound by Lower Portrush Road, Payneham Road, Battams Road and the O-Bahn Busway corridor.

The Council initiated this project in 2021, in response to ongoing concerns that have been raised by residents regarding speeding and "rat running" through the precinct. Initial consultation was undertaken in 2022 for the purposes of identifying the type of traffic management options that are preferred by residents and the outcomes of this process informed the development of the concept designs that were presented for community consultation in 2024 (the subject of this report).

The proposed traffic management devices are based on best-practice traffic management design and include landscaped slow points, kerb build-outs and median islands, all of which are aimed at reducing traffic speed and volume, improve pedestrian crossings and provide streetscaping opportunities. An important component of the proposal included a median island along Battams Road (similar to the median islands along Osmond Terrace and St Peters Street), that aims to deter 'rat-runners' by increasing the number of turns that motorists would need to make to cross Battams Road and to also provide a significant opportunity for tree planting.

A map showing the location of the proposed traffic management devices is depicted in Figure 1, below.

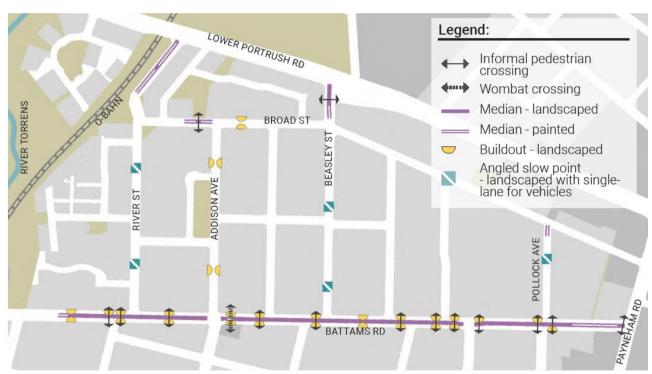


Figure 1: Locations and type of proposed traffic management devices in Marden & Royston Park

### Summary of the outcomes of the consultation

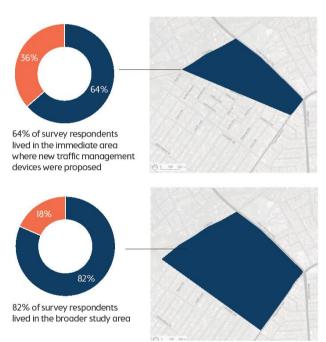
The community consultation period commenced on 16 February 2024 and concluded on 15 March 2024. Citizens were encouraged to share their feedback by completing a survey or contacting a member of the project team by email or telephone. A community information evening that was held on 6 March 2024 at the Payneham Community Centre offered an opportunity for direct face-to-face engagement.

Community consultation was promoted as follows:

- Letters were individually addressed and delivered via Australia Post to all owners and occupiers of residents and businesses in the area bound by Lower Portrush Road, Lambert Road, Payneham Road and the O-Bahn Busway;
- · background information and survey on the Council's website;
- a Latest News article;
- social media (Facebook and Instagram);
- · posters at the Council's Libraries and Citizen Service Centre; and
- coreflute posters on poles within the Hackney to Marden precinct.

A summary of the key consultation outcomes is provided below.



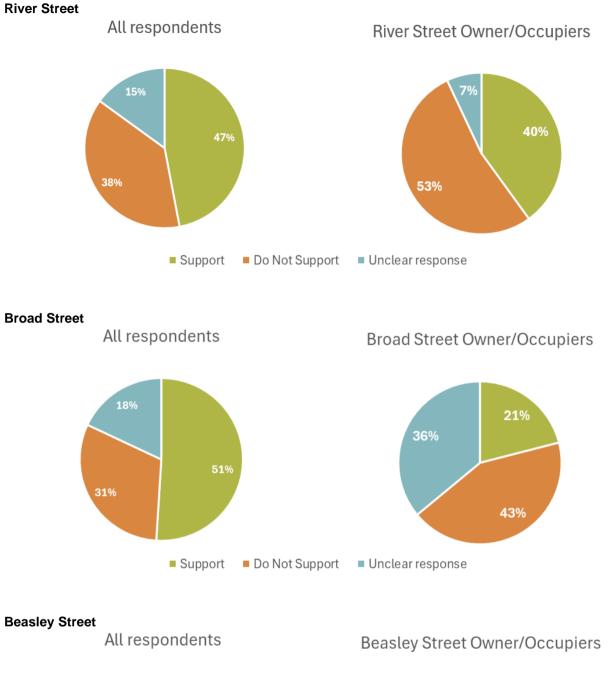


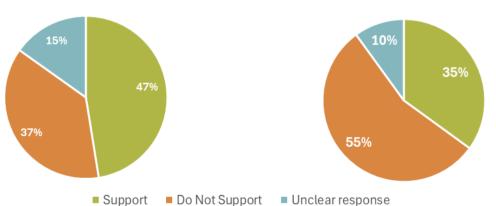
This project has initiated a robust discussion regarding the merits of and need for the proposed traffic management devices, and the responses encompassed a variety of divergent views.

The Survey Form asked for feedback on a street-by-street basis. Analysis of the comments has identified that most residents <u>supported</u> the proposed traffic management devices in other streets but <u>did not</u> support the installation of traffic management devices in their own street. Battams Road is the one exception to this theme, where a majority of submissions from all streets, did not support the installation of a median island because of the removal of direct access across intersections and driveways.

This outcome highlights the residents' desire to have the area calmed while simultaneously expressing reluctance to endorse changes directly in front of their properties or their street.

The pie charts below illustrate the nature of the feedback that has been received, by depicting the percentages of support from *all respondents*' side by side with the percentage of support from *residents of each specific street in question.* 

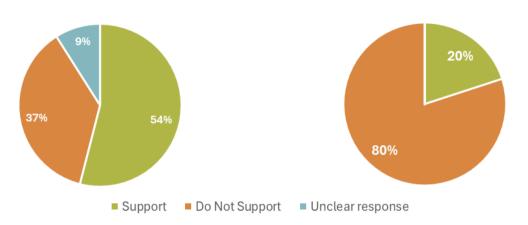




### **Addison Avenue**



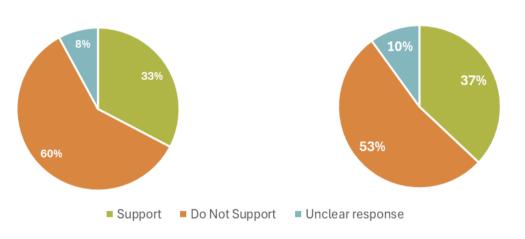
### Addison Avenue Owner/Occupiers



### **Battams Road**

All respondents

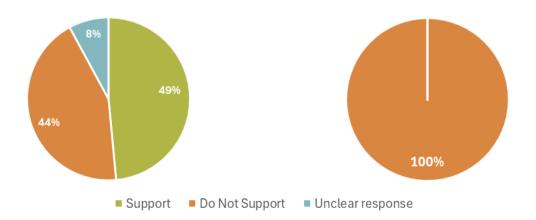
Battams Road Owner/Occupiers



### **Pollock Avenue**

All respondents

Pollock Avenue Owner/Occupiers



A considerable number of respondents have suggested that their preferred alternative option would be the installation of *road humps*. Although road humps can effectively reduce speed, such devices are not generally adopted by the Council because they have historically been unpopular due to resulting noise that occurs when vehicles drive over the humps and are only used in circumstances where there are no other options. In addition, one of the aims of the proposed traffic management framework, (as identified as a priority in the Stage 1 consultation), was to provide greening opportunities. The installation of road humps provides minimal opportunities for landscaping/streetscaping.

There was general support for the installation of traffic islands at both junctions of Lower Portrush Road with River Street and Beasley Street, with the proviso that both left turn and right turn out movements can be maintained.

In addition, a Petition was received by the Council at its meeting held on 2 April 2024, regarding the proposal to install a median island along Battams Road that formed part of the 'Marden & Royston Park Community Consultation for Traffic Management', that is the subject of this report.

The petition was signed by a total of thirty-three (33) people. Seventeen (17) of the signatories identified that they resided in the suburbs of Marden or Royston Park. The Council should consider the contents of the Petition in weighing up the warrant or otherwise to install the proposed traffic intervention device on Battams Road. A copy of the Petition is contained in **Attachment D**.

In accordance with the Council's *Privacy Policy*, the personal information of the petitioners, (i.e. the street addresses) have been redacted from the petition. The names of the signatories and the suburb which have been included on the petition have not been redacted from the petition.

#### **OPTIONS**

The Committee has the following options in respect to progressing this project.

### Option 1

Do nothing.

The Committee could determine that the comments that have been received through the consultation process is too divisive, and the community as a whole is not willing to accept integrated traffic management intervention at this point in time and on this basis not proceed with the installation of the traffic management devices.

This option is not recommended because the traffic speed and volume data that was identified in *the Tonkin Report* and *the Infraplan/Intermethod Report*, concluded that there is a justifiable warrant for traffic management intervention in Royston Park and Marden, to improve traffic safety and reduce 'rat-running'.

#### Option 2

Develop a set of alternative concept designs.

The Committee could recommend to the Council that the installation of the proposed traffic management devices, would result in too many adverse impacts in the suburbs of Marden and Royston Park and that alternative solutions that result in less impacts to parking or access to properties should be developed.

Such traffic management devices could include small islands and/or signs at junctions and intersections, however they would not provide opportunities for greening.

This option would not necessarily address the core issues that have been identified in *the Tonkin Report* and *the Infraplan/Intermethod report*. As such, this option is not recommended.

### Option 3

Implement the installation of the proposed traffic control devices.

The Committee could determine that notwithstanding the concerns that have been raised in the most recent community consultation, that the installation of the proposed traffic control devices is warranted. This option responds to the many ongoing citizen requests for traffic management intervention and because the traffic management intervention aligns with evidence-based and best practice traffic engineering principles.

Implementation of Option 3 is not recommended based on the results of the community consultation.

### Option 4

Place the Project on hold.

The Committee could determine that the comments that have been received through the consultation process on the implementation of traffic management devices, is too divisive and the community as a whole is not willing to accept integrated traffic management intervention at this point in time.

Given that the implementation of a 40km/h speed limit is imminent (subject to approval by the Department for Infrastructure & Transport), it could be considered more appropriate to evaluate the outcomes of the reduced speed prior to the installation of traffic management devices. As such, the traffic management devices in Marden and Royston Park would be given further consideration, only if the reduced speed limit does not moderate traffic speed and volume and if citizen complaints continue to be received on a frequent basis.

This option is recommended because it addresses the outcomes of the community consultation at this point in time and allows traffic management devices to be installed in the future, only if the need at that time, is identified.

#### CONCLUSION

The installation of traffic management devices in the suburbs of Marden and Royston Park, were selected as best-practice approaches to address the speeding and "rat-running" issues through the area that are caused by motorists avoiding the traffic congestion and delays at the Lower Portrush Road and Payneham Road intersection.

Although the scheme was supported by many residents, the significant level of strong opposition demonstrates that the community as a whole is not ready for the installation of traffic calming devices that simultaneously will result in inconvenience, such as the removal of on-street car parking and/or direct access to properties.

The imminent reduction of speed limits in the area to 40km/h, is likely to have some impact on traffic speeds and possibly, as a consequence, on traffic volumes. As such, the monitoring and evaluation of the outcomes of the speed reduction will inform the need and direction for the installation of traffic management devices in the future.

### **COMMENTS**

The Council receives a significant number of concerns from residents regarding high traffic speed and volume through local areas.

These concerns obviously need to be verified through the collection of data upon which decisions are then based. Some isolated issues can be resolved with simple solutions such as pavement marking and/or signage however area-wide issues require a more strategic approach. However, the trade-off is that the installation of effective traffic management devices usually will result in some level of inconvenience to citizens.

The Committee will need to weigh up the benefits and dis-benefits of the proposals and determine the extent to which it is prepared to introduce traffic management devices to address the concerns of some residents or retain the status quo and rely on the imminent introduction of a reduced speed limit to mitigate some of those outstanding concerns.

The Committees recommendations will then be forwarded to the Council for consideration.

#### RECOMMENDATION

- 1. That the outcomes of the community consultation in respect to the installation of traffic management devices in Marden and Royston Park, as outlined in this report, be received and noted.
- 2. The Committee notes that the implementation of a 40km/h speed limit in the suburbs of Marden and Royston Park is currently pending, subject to approval by the Department for Infrastructure & Transport and that an evaluation of the outcomes of the reduced speed limit will be undertaken to identify if there are any locations where excessive vehicle speeds remain a safety concern and whether there is a need to undertake further, more detailed investigations to assess and determine the need or otherwise for additional traffic management measures.
- 3. That the implementation of traffic management devices, contained in the *Infraplan/Intermethod report* dated 2022, that have been the subject of community consultation between 16 February 2024 and 15 March 2024, be placed on hold until the outcomes of the evaluation of the 40km/h speed limit is completed, and the need for traffic management devices is determined at that time.
- 4. That the petitioners and all citizens who made a submission on the proposed installation of the traffic management devices during the community consultation period, be advised of the Committee's decision.

## **Attachment A**

Consultation Report for Proposed Traffic Management Devices in Marden and Royston Park

Item 5.1

#### 5.1 MARDEN & ROYSTON PARK TRAFFIC MANAGEMENT

**REPORT AUTHOR:** Manager, Traffic & Integrated Transport

GENERAL MANAGER: General Manager, Urban Planning & Environment

CONTACT NUMBER: 8366 4542 FILE REFERENCE: qA97859 ATTACHMENTS: A - C

### **PURPOSE OF REPORT**

The purpose of this report is to provide the Traffic Management & Road Safety Committee (the Committee) with the key findings of the report which has been prepared by Infraplan and Intermethod, titled, Traffic Management in Marden and Royston Park: Community Consultation and Recommendations ('the Traffic Management Plan').

#### **BACKGROUND**

The preparation of the *Traffic Management Plan* was undertaken to address traffic and road safety concerns which had been raised by some residents regarding high traffic speed and cut-through traffic in some streets in Marden, Royston Park, Joslin and St Peters and was further verified by the *Marden, Royston Park, Joslin & St Peters Traffic Review* prepared by Tonkin in 2021 (*the Tonkin Report*).

The findings of *the Tonkin Report* were presented to the Committee at its meeting held on 15 June 2021 and the Committee made the following recommendations which were subsequently endorsed by the Council at its meeting held on 1 November 2021.

The following traffic management initiatives, which aim to discourage excessive through traffic and speeding in Marden, Royston Park, Joslin and St Peters, be combined into a traffic management framework and released for community consultation in the affected suburbs:

- a) reducing the speed limit to 40km/h in the residential streets bound by Lower Portrush Road, Payneham Road, North Terrace, Hackney Road and the River Torrens;
- b) preparation of three concept design options for traffic management devices that aim to discourage excessive through traffic along River Street, Beasley Street, Battams Road and Lambert Road. These may include, but not be limited to, horizontal deflection devices, mid-block median treatments and/or line marking and signage.

A copy of the Minutes from the Committee meeting is contained in Attachment A.

To address recommendations a) and b) above, the Council engaged Consultants InfraPlan and Intermethod to undertake the Marden & Royston Park Traffic Management Plan (the Traffic Management Plan), which included the development of traffic management options, community consultation on those options and recommendations based on the consultation outcomes.

A copy of the *Traffic Management Plan* is contained in **Attachment B**.

The Committee's consideration of the Traffic Management Plan and any advice it provides to the Council, will inform the Council's future consideration of funding for the implementation of the prioritised recommendations.

Minutes of the Meeting of the Traffic Management & Road Safety Committee held on 21 February 2023

#### **RELEVANT STRATEGIC DIRECTIONS & POLICIES**

The relevant Outcomes and Objectives of the Council's City Plan 2030 are:

### **Outcome 1: Social Equity**

### A connected, accessible and pedestrian-friendly community.

Objective 1.2: A people-friendly, integrated and sustainable transport and pedestrian network.

Strategy 1.2.2: Provide safe and accessible movement for all people.

Strategy 1.2.4: Provide appropriate traffic management to enhance residential amenity.

Objective 1.4: A strong, healthy, resilient and inclusive community.

Strategy 1.2.2: Encourage physical activity to achieve healthier lifestyles and well-being.

Strategy 1.4.3 Encourage the use of spaces and facilities for people to meet, share knowledge and connect.

### **Outcome 2: Cultural Vitality**

Objective 2.4: Pleasant, well designed and sustainable urban environments.

Strategy 2.4.2 Encourage sustainable and quality urban design outcomes.

Strategy 1.4.3 Maximise the extent of green landscaping provided in new development & in the public realm.

### **Outcome 4: Environmental Sustainability**

Objective 4.2: Sustainable streets and open spaces

Strategy 4.2.1 Improve the amenity and safety of streets for all users including reducing the impact of urban heat island effect

Strategy 4.2.5 Integrate green infrastructure into streetscapes and public spaces.

### FINANCIAL AND BUDGET IMPLICATIONS

The Council has not allocated any funds to undertake further consultation, design or implementation of any infrastructure works recommended in the Traffic Management Plan.

The cost to implement all of the recommendations contained in the Plan is in the order of \$2,000,000 and therefore, the recommended approach is to stage the works over a period of time and evaluate the outcomes of each stage prior to proceeding with further works.

The Council's 2022–2023 Budget includes an allocation of \$529,825 for pavement reconstruction and kerb patching along Battams Road (from Second Avenue to Addison Road). These works are currently on-hold until a decision is made regarding the recommendation contained in the Traffic Management Plan for traffic management devices to be installed along Battams Road. If this recommendation is endorsed by the Council, the pavement reconstruction, kerb patching and traffic management works would be integrated as one design and construction package.

### **EXTERNAL ECONOMIC IMPLICATIONS**

Not Applicable.

### **SOCIAL ISSUES**

Excessive traffic volumes, speed and associated noise can reduce community liveability and safety of residential streets. The installation of traffic management devices can reduce traffic speed and volume but also cause inconvenience to some residents, due to increased travel time and/or changes to access. As such, the implementation of traffic management devices is not always not supported by all residents.

### **CULTURAL ISSUES**

Not Applicable.

#### **ENVIRONMENTAL ISSUES**

The recommendations of the *Traffic Management Plan* have incorporated traffic management devices that can be landscaped to contribute to a greener, cooler and more liveable City as set out in the Council's *Tree Strategy*.

### **RESOURCE ISSUES**

If endorsed by the Council, the outcomes of the *Traffic Management Plan* report will require further consultation, detail design and infrastructure works. These resources would be managed by Council staff and undertaken by Consultants and Contractors.

### **RISK MANAGEMENT**

A number of streets within the Study Area have been identified as carrying traffic speed greater than the default urban speed limit of 50km/h and traffic volumes that are high for a local street. This has resulted in some citizens having concerns regarding road safety and loss of residential amenity. High traffic speeds and volumes can result in personal injury, particularly to vulnerable road users such as pedestrians and cyclists, and does not encourage citizens to consider active transport as a legitimate form of travel. The Council has a duty of care to consider how to address road safety and residential amenity and the Council's Consultant has provided recommendations to mitigate or manage the known risks. These include the implementation of traffic calming devices at key locations and an area-wide reduction of the speed limit from 50km/h to 40km/h.

Risk Event	Risk Event	Impact Category	Risk Rating	Primary Mitigation	Impact Category	Residual Rating
	Council not endorsing the Report recommendations	People	High 7	Provision of detailed Council Report	People	Substantial 13
1		Reputation	Extreme 4		Reputation	Medium 19
		Services / programs	High 9		Services/programs	Medium 19
	Community not supporting the recommendations	People	High 7		People	Medium 19
2		Reputation	High 7	Communication & education strategy	Reputation	Medium 19
		Services / programs	Medium 19		Services / programs	Low 23

### **CONSULTATION**

### Elected Members

On 23 February 2022, an Information Session was held with Elected Members at which the Council's Consultant outlined the proposed traffic management options that would be distributed for community consultation.

### Community

Community consultation was undertaken between 1 April and 29 April 2022. The methodology and outcomes are provided in the *Discussion* section of this report.

### Staff

General Manager, Urban Planning & Environment Manager, Urban Planning & Sustainability Manager, City Assets Other Agencies
 South Australian Public Transport Authority (SAPTA)
 SA Police (SAPOL)

### **DISCUSSION**

### The Key Traffic Issues

The *Traffic Management Plan* Study Area is bound by Lower Portrush Road, Payneham Road, Lambert Road and the River Torrens. This Study Area was selected to address traffic concerns which have been raised by citizens and Elected Members in the streets that had the highest speeds and volumes, and were closest to the source of the problem, namely cut-through traffic from Lower Portrush Road. The intent is that traffic management in this Study Area would also have flow-on traffic management outcomes in the streets of Joslin and St Peters.

The *Traffic Management Plan* considers all road users, namely motorists, cyclists, pedestrians and Metro Adelaide bus users. The Plan is comprehensive and includes all background information, traffic data, consultation outcomes and staged (prioritised) traffic management recommendations. The key findings and outcomes of the *Traffic Management Plan* are summarised herein, with the understanding that the *Traffic Management Plan* contained in **Attachment B** is to be read for detailed information.

Traffic queues on the nearby arterial roads are the major reason why motorists choose to find short-cuts through the Study Area. Data analysis shows that the travel speeds along Lower Portrush Road and Payneham Road at the AM (between 8:00AM and 9:00AM) and PM (between 5:00PM and 6:00PM) peak periods are below 30km/h, well below the speed limits on the local street network.

The existing grid-like street layout with long, wide streets, provides long sight distance, minimal disruption and high movement permeability through Marden and Royston Park. As a result, the *Google Journey Planner* identifies that in the PM peaks, the travel time from Payneham Road to Lower Portrush Road can be reduced by four (4) minutes by entering the local road network, instead of being idle in congested traffic on the arterial roads.

Origin-destination surveys undertaken in 2017 and 2021, identified that during the PM peak, approximately 51% of vehicles entering River Street and 19% of vehicles entering Beasley Street, were "cutting through" the Study Area between Lower Portrush Road and Payneham Road. In the AM peak, these percentages were 38% entering River Street and 37% entering Beasley Street. River and Beasley Streets are the only two access points to Lower Portrush Road which results in the high concentration of traffic in these two streets, which subsequently filters through several streets in Joslin and St Peters, particularly Sixth Avenue, First Avenue and Second Avenue.

The Council does not have a defined road hierarchy but the Council's *Local Area Traffic Management Policy* sets out that local roads can typically carry up to 2,000 vehicles per day (vpd), while collector roads are those roads that carry 2,000 to 3,000 vpd. Using this criterion, most streets in the Study Area act as Local Roads, with the exception of River Street, Battams Road, Sixth Avenue and Beasley Street, which act as Collector Roads.

Traffic speeds exceeding 50 km/h were recorded in a number of streets in the Study Area and streets with the highest levels of speeding are First Avenue, Second Avenue, River Street, Battams Road and Blanden Avenue.

Cycling is popular through the Study Area, particularly given the close proximity to the River Torrens Linear Park and the direct access across Lower Portrush Road at the pedestrian signals near Beasley Street. Ninth Avenue is the busiest cycling route because cyclists exit the Linear Park at the Ninth Avenue and Battams Road junction to avoid a long, winding section of the River Torrens Linear Park.

Two (2) Metro-Adelaide bus routes navigate through Marden and Royston Park, along Sixth Avenue, Addison Avenue, Grivell Road, Caleb Street and Beasley Street. Walking to and from the bus stops, increases pedestrian activity in the area, with an average daily boarding of Stops, between 45 to 90 passengers.

Crash data identified that during the last five (5) years, there were 18 (eighteen) crashes on Local Roads within the Study Area. The majority of crashes involved right turn collisions, hitting a parked vehicle or hitting a fixed object, such as a stobie pole. There was one report of a hit pedestrian. The crashes occurred in Sixth Avenue, Lambert Road and Battams Road.

### **Traffic Management Design Options**

The analysis of the traffic data provided an evidence-base for the Consultants to develop a range of traffic management design options for the purpose of community consultation.

The community was consulted on the following three traffic management options.

### Option 1: Road Closures (allowing cyclist and bus access)

This option included road closures at key access points that would be a cost-effective option to eliminate all rat-running and significantly reduce traffic volumes and speed in the Study Area. However, this option would result in an inconvenience to residents who would no longer be able to access their properties from Lower Portrush Road.

### Option 2: Median Islands

This option included median islands along the long, wide east-west streets (Battams Road and Lambert Road) to reduce lane widths and create minor detours for right-turning traffic at some locations. This option would improve road safety and create longer, circuitous routes to discourage rat-running and speeding, and would result in only a minor inconvenience for some residents.

### Option 3: Traffic Calming

This option included slow points and median islands to reduce traffic speed, and as a consequence improve road safety and discourage rat-running. The traffic management devices could either be implemented in the streets with the highest traffic volume only, or the devices could be installed in most streets to reduce the potential of traffic diverting from one street to another to avoid the traffic calming devices.

Options 2 and 3 would also provide space in the traffic calming devices for additional landscaping/greening of the area.

### 40km/h speed limit

A 40 km/h speed limit is widely recognised as a suitable traffic management initiative for local streets, as it creates a safer environment for all road users and reduces the negative effects of noise and air pollution caused by travelling vehicles. The default speed limit on Adelaide streets is 50 km/h and therefore, introduction of a lower speed limit needs to meet the relevant guidelines set out by the State Government.

The Council has previously endorsed the investigation of a 40km/h speed limit throughout the City, with investigations to be undertaken on a precinct by precinct, staged approach. A 40km/h speed limit has been introduced in the suburbs of Evandale, Stepney, Maylands, Norwood and Kent Town, and it was previously identified that the next stage for investigation would be the precinct bound by Lower Portrush Road, Payneham Road, North Terrace, Hackney Road and the River Torrens, which includes all streets in the Study Area (Marden and Royston Park).

The speed data within the Study Area was analysed and it was identified that the requirements set out in the Department of Infrastructure & Transport (DIT), Speed Limit Guidelines for South Australia (2017), were met and therefore, a 40km/h speed could be implemented without the installation of physical speed control measures (subject to approval by DIT).

However, speed limited areas also need to have clearly defined boundaries such as main roads, rivers or rail lines to create legible 40km/h precincts. This assists drivers in recognising that they have entered an area where the speed limit has changed and reduces the risk of non-compliance. As such, the 40km/h area speed limit would be required to extend beyond the Study Area boundary to Stephen Terrace as a minimum. This accords with the Council's previous decision to investigate a 40km/h area speed limit that extends from Lower Portrush Road to Hackney Road.

### **Community Consultation**

The Have Your Say! consultation campaign ran for the month of April, 2022 and included:

- 1,288 postcards letterbox dropped to every property in the Study Area;
- posters on street poles outside of the Study Area, in Joslin and St Peters;
- · posters at Council buildings; and
- promotion on the Council's website, Social Media pages and a paid Facebook advertisement.

The invitation included a QR Code and link to the project's webpage on the Council's website and an invitation to meet the project team at an optional drop-in session on 12 April 2022. Citizens were also able to request the information in a hard-copy format if required, and/or telephone the Consultant directly if they preferred to ask questions or submit their views verbally.

The webpage contained a consultation pack that included background information that described the purpose of the project and an illustrated description of the three traffic management options. Residents were invited to fill out a survey to advise the Council of their views on traffic management in the area and their level of support for the traffic management options provided (contained in **Attachment C**).

### **Consultation Responses**

More than 400 citizens participated in the *Have your Say!* campaign. 367 people completed the survey, 89 people attended the drop-in session and fifteen (15) people telephoned the Consultants.

Details of the consultation responses are provided in The *Traffic Management Plan* report, contained in **Attachment B**, and a summary of the key survey responses are set out below.

- 87% of respondents considered high traffic speeds were important to address and 65% of respondents considered that cut-through traffic ('rat-running') was important to address.
- Respondents rated their order of importance for additional street improvements, as follows:
  - 1. Improved walking conditions (81%);
  - 2. Improved stormwater drainage (81%);
  - 3. Improved street lighting (79%);
  - 4. Additional greenery (77%);
  - 5. Improved cycling conditions (66%); and
  - 6. Improved parking conditions (59%).
- The road closure options (1A and 1B) were given the least support by survey respondents (23%), due to increased travel time and loss of permeability to Lower Portrush Road. Respondents who supported a road closure option commented that this option would resolve the traffic issues.
- The planted median options (2A, 2B and 2C), were supported by 50% to 54% of survey respondents, with a preference for Option 2C (which comprised a combination of planted median and mid-block pedestrian islands). Respondents who supported this option noted that planted medians would be aesthetically pleasing and could slow traffic and reduce rat-running. Respondents who did not support Option 2 were concerned that the roads would be too narrow, access would be restricted and parking would be impacted.
- Option 3A, which proposed traffic calming in key streets only, was supported by 64% of survey
  respondents and Option 3B, which proposed traffic calming in most streets, was supported by 44% of
  survey respondents. Respondents commented that Option 3A was a more cost-effective solution and a
  good compromise.
- 60% of survey respondents supported the introduction of a 40km/h speed limit in Marden and Royston Park.

In addition to the survey responses, a petition, signed by 111 residents, was convened by a resident of First Avenue, St Peters, to inform the Council of their preferred options. There is some difficulty in integrating the comments from the petition because signatories of the petition may have also completed the survey which would skew the results. In summary, the petitioners supported the road closure options (1A and 1B), the planted median along Lambert Road and Battams Road (Option 2A) and traffic calming in most streets (3B).

A number of key themes for traffic management have emerged from the consultation responses namely:

- traffic calming is the key priority, followed by rat-running;
- the introduction of a 40km/h speed limit is supported;
- preference to integrate broader street improvements into traffic management solutions where possible, to improve walking, stormwater drainage, street lighting and increased greenery;
- median island designs should be a combination of planted medians and mid-block pedestrian islands;
- traffic management devices should be installed on key streets only. The effectiveness of this approach
  can be evaluated after a 12-month period to ascertain whether additional traffic management is
  required; and
- road closures are not supported by the majority of residents in the Study Area.

### Multi-Criteria Analysis and Prioritisation of works

Traffic management infrastructure is costly and disruptive and it is important that works are installed in a prioritised, staged approach to best utilise Council's limited resources. It is a practical approach to implement one stage of works and monitor and evaluate the outcomes to determine the success of the works. This analysis can inform the following stages and adjustments can be made if required.

To identify the highest priorities and develop the staged recommendations, the Consultants undertook a multi-criteria analysis (MCA). Six criteria were incorporated into the MCA to provide a score from 1 (poor performance), to 7 (good performance), which are listed in **Table 1**.

**TABLE 1: CRITERIA FOR MCA** 

Criterion	Notes	Low score	High score
Street width	Street width of 6 metres allows two cars to comfortably pass one another. Street widths greater than 6 metres are likely to attract speeding, unless buildouts into a road reduce the width of the travel path. Widths for each street were measured in several locations to arrive at a 'typical' width.	9 metres wide or more	6 metres wide or less
Street length	The criterion measured the longest street section length that does not require the driver to slow down or give way at intersections roundabouts of any speed lowering devices.	300 metres of more	120 metres or less
Actual vehicle speed	Desirable 'design' speeds in residential areas are 30km/h or less. At speeds of 50km/h the risk of injury in an event of a crash is very high.	50km/h	30km/h
Crashes (last 5 years)	Crash events were counted for each street. Crashes at intersection were counted twice, once for each of the intersecting streets.	6 crashes	0 crashes
Rat-running	Additional criterion (low score '1') was applied to several streets which would significantly benefit from the following improvements: landscaping, resurfacing (new road and/or footpath pavement) or accessibility y(ease of crossing). These were established in discussion with the Council.	1	n/a
In need of general street improvements	Additional criterion (low score 1) was applied to several streets which would significantly benefit from the following improvements: landscaping, resurfacing (new road and/or footpath pavement) or accessibility (safe pedestrian/cyclist crossing).	1	n/a

The MCA enabled the streets to be ranked in the order of priority for traffic management works and was further analysed in association the street layout, traffic data and consultation feedback, to develop a practical approach to implementation of traffic management initiatives. It was identified that a 40km/h speed limit should be implemented first, followed by installation of traffic management devices in the area between Lower Portrush Road and Battams Road. If subsequent evaluation of these two stages identified that further measures were required, the traffic management devices in the area between Battams Road and Lambert Road should be installed.

The traffic management recommendations are described below, and the locations of the *Stage 2 and 3* works are depicted on a plan contained in **Attachment C**.

### **Traffic Management Recommendations**

### Stage 1:

The Stage 1 recommendation is to Implement an area-wide 40km/h speed limit that includes all streets bound by Lower Portrush Road, Payneham Road, North Terrace and Hackney Road. Stephen Terrace is under the care and control of DIT and currently has a speed limit of 60km/h. The Council has previously advocated for the speed limit of Stephen Terrace to be reduced to 50km/h, but were informed that a speed limit reduction would not be considered by DIT. As such, Stephen Terrace would be excluded from the area proposed for a 40km/h speed limit.

The implementation of a 40km/h area-wide speed limit was supported by the majority of residents in the Study Area. Further consultation would be required with residents of Joslin, St Peters, College Park and Hackney, to ensure majority support throughout the entire area that is proposed for the speed limit change.

The cost estimate to consult, design and install the 40km/h area-wide speed limit would be in the order of \$80,000.

### Stage 2:

The *Stage 2* recommendation is to install traffic management devices in the area between Lower Portrush Road and Battams Road, as set-out below:

- Two (2) Single-lane Slow Points in River Street, south west of Broad Street;
- two (2) Landscaped Median Islands in River Street, between Lower Portrush Road and Broad Street;
- two (2) Single-lane Slow Points in and Beasley Street, south west of Broad Street;
- one (1) Landscaped Median Island in Beasley Street, between Lower Portrush Road and Broad Street;
- a series of Landscaped Median Islands along the length of Battams Road;
- a Wombat Crossing in Battams Road, opposite the Royston Park Café;
- two (2) Landscaped Kerb Buildouts in Addison Avenue; and
- a landscaped median island and kerb buildout in Broad Street.

The cost estimate for the Stage 2 works is in the order of \$1,000,000.

### Stage 3:

It is recommended that the impacts resulting from the *Stage 1 and 2* works be evaluated prior to consideration of the *Stage 3* recommendations, which include the installation of traffic management devices in the area between Battams Road and Lambert Road, as set-out below:

- A series of Landscaped Median Island salong Lambert Road, between Second Avenue and Seventh Avenue:
- A Wombat Crossing on Lambert Road, just north of Sixth Avenue;
- Two (2) Landscaped Median Islands on Sixth Avenue;
- Two Single-lane Slow Points and a Landscaped Median Island on Second Avenue; and
- Two Single-lane Slow Points and a Landscaped Island on First Avenue.

The cost estimate for the Stage 3 works is in the order of \$1,020,000.

#### **OPTIONS**

Given that the investigation for a Citywide 40km/h area speed limit on a precinct-by-precinct basis, has already been endorsed by the Council, the *Stage 1* recommendation does not require consideration from the Committee. The initial technical investigations for a 40km/h speed limit in the residential streets bound by Lower Portrush Road, Payneham Road, North Terrace and Hackney Road are almost complete and community consultation to ascertain whether or not residents of the precinct support this initiative, is planned to commence in 2023.

Subsequent to *Stage 1*, 40km/h speed limit implementation, the extent of the installation of physical traffic management devices will largely be dependent on the Council's financial position and priorities. It is likely that the *Stage 2* works would need to be implemented over more than one budget period, and as such, Council staff have listed key considerations for the *Stage 2* works as set-out below:

- Battams Road is already on the works program for reconstruction and given that it carries high traffic volume and speed, it is considered prudent that the recommended Median Island and Wombat Crossing be integrated into the road reconstruction program to deliver a cost-efficient, 'complete streets' design approach.
- The level of success of the 40km/h speed limit and traffic management works in Battams Road, will not be known until the outcomes have been monitored and evaluated. Therefore, one option would be to measure the success of these initiatives prior to the implementation of any additional further traffic control devices.
- 3. The streets in *Stage 2* that have the highest traffic speeds and volumes are Battams Road, River Street and Beasley Street. One-Lane Slow Points have been recommended in River Street and Beasley Street, which are effective in mitigating both volume and speed and it is therefore considered that the implementation of these works would result in a significant improvement to road safety and residential amenity in the precinct.
- 4. The recommendations for Landscaped Islands in River Street, Broad Street and Beasley Street and Landscaped Kerb Buildouts in Broad Street and Addison Avenue, would further strengthen traffic management in this precinct and reduce the level of traffic diversion from one street to another. The timing for implementation of these devices could either be staged at the same time as the works in Battams Road, River Street and Beasley Street, or be staged after evaluating the success of previous works.
- 5. The remaining recommendation in *Stage 2* is for a One-Lane Slow Point in Pollock Road. Given that the traffic volume in Pollock Street is currently low (546 vpd), this device would only be required if the devices implemented in other streets diverted traffic into Pollock Street and significantly increased the volume.

The Options for the Committee to consider are set-out below.

### Option 1: Minimal Change.

The Committee could determine that the *Stage 1* recommendation of the implementation of a 40km/h area wide speed limit be undertaken (previously endorsed by the Council, but subject to community consultation with citizens of Joslin, St Peters, College Park and Hackney) and that no other measures are required until an evaluation of the 40km/h speed limit has been completed to understand the outcomes and level of success of this initiative.

This option is precinct-wide and is cost-effective because a recent evaluation study of the 40km/h areawide speed limit in Stepney, Maylands and Evandale, identified that overall, the 85<sup>th</sup> percentile traffic speeds had reduced by 2.5km/h hour.

Option 2: Install the Battams Road components of the Stage 2 recommendations.

The Committee could recommend to the Council that the landscaped median islands and Wombat Crossing in Battams Road be installed in conjunction with the 40km/h area-wide speed limit. The multi-criteria analysis ranked Battams Road as the highest priority recommendation for the *Stage 2* works, and this would coincide with the 2022-2023 budget allocation for road renewal works in Battams Road (from Addison and Second Avenues).

This option would be relatively cost-effective when considering the entire scheme of recommendations and would reduce speeding in Battams Road and reduce some through traffic by restricting direct access across Battams Road into some streets. The works could be monitored and evaluated to determine the outcomes prior to installing further *Stage 2* Works.

Option 3: Install all Stage 2 traffic management devices.

The Committee could recommend to the Council that all Stage 2 traffic management devices be installed in conjunction with the 40km/h area-wide speed limit. The staging of these works would be dependent on the allocated budget and could be staged over a period of approximately three (3) years.

The Stage 2 traffic management devices are located in the area between Lower Portrush Road and Battams Road as set-out below:

- Two (2) Single-lane Slow Points in River Street, south west of Broad Street;
- two (2) Landscaped Median Islands in River Street, between Lower Portrush Road and Broad Street;
- two (2) Single-lane Slow Points in and Beasley Street, south west of Broad Street;
- one (1) Landscaped Median Island in Beasley Street, between Lower Portrush Road and Broad Street;
- a series of Landscaped Median Islands along the length of Battams Road;
- a Wombat Crossing in Battams Road, opposite the Royston Park Café;
- two (2) Landscaped Kerb Buildouts in Addison Avenue; and
- a Landscaped Median Island and kerb buildout in Broad Street.

This option would result in the most successful outcome because it would directly mitigate traffic speeding and volume issues across a broad area, including the streets located at the source of the problem (Lower Portrush Road). The implementation of all *Stage 2* devices at one time would reduce the potential of traffic to divert from one street to another, simply shifting the problem from one street to another.

Although this option would require significant funding from the Council, it is the preferred option because the physical devices would strengthen the compliance of the 40km/h speed limit and discourage non-local through traffic. The implementation of these devices could be staged over a period of say, three (3) years.

Option 4: Develop an alternative combination of traffic management works.

The Committee could consider the findings of the *Traffic Management Plan* report and recommend an alternative combination of works to be installed.

Given the number of recommendations, there are numerous combinations of works that could be considered. As such, the Committee has the option to recommend an option other than the options suggested by Council staff.

### CONCLUSION

The traffic management recommendations which have been identified by the Council's Consultant based on data analysis and community consultation, have been outlined in this report.

The recommendations have been prioritised and staged according to a Multi-Criteria Analysis that has considered a number of road safety and street improvement criterion. The cost of the recommended works is significant and it is likely that the works would need to be implemented over a number of years, to align with planned road reconstructions, grant funding opportunities and financial and budgetary considerations.

The Stage 1 recommendation to investigate an area-wide 40km/h speed limit in all streets bound by Lower Portrush Road, Payneham Road, North Terrace and Hackney Road (except Stephen Terrace), has already been endorsed by the Council. It was supported by the majority of residents in the Study Area, but further consultation is required with the residents of Joslin, St Peters, College Park and Hackney, to ensure majority support throughout the entire area that is proposed for the speed limit change.

The traffic issues and recommendations which have been outlined in this report enable the Committee to consider the issues and recommendations and provide advice to the Council as part of its considerations of endorsing the Traffic Management Plan for the undertaking of the *Stage 2* consultation phase.

### **COMMENTS**

The costs associated with *Stage 2 and 3* are significant and implementation will be dependent on future budget allocations and the Councils ability to fund these works.

It is noted that the *Glynde, Payneham, Firle, Trinity Gardens and St Morris Traffic Study* was undertaken concurrently with the Marden & Royston Park Traffic Study. This study identified a considerable number of locations in need of traffic management interventions, that would also require significant funding.

#### RECOMMENDATION

- 1. That the report prepared by InfraPlan and Intermethod Consultants, dated 6 October, 2022 and titled *Traffic Management in Marden and Royston Park: Community Consultation and Recommendations,* as contained in **Attachment B**, be received and noted.
- 2. That the Committee notes that the *Stage 1* recommendation to implement a 40km/h area-wide speed limit in the residential streets bound by Lower Portrush Road, Payneham Road, North Terrace and Hackney Road (subject to consultation), has previously been endorsed by the Council and given that the consultation undertaken for the *Marden & Royston Park Traffic Management Plan* identified that a 40km/h speed limit was supported by the majority of residents of Marden and Royston Park, consultation will now proceed with residents of Joslin, St Peters, College Park and Hackney to ascertain if these residents also support the introduction of a 40km/h speed limit.
- 3. That having considered the information contained in this report, the Committee recommends to the Council that the *Stage 2* traffic management devices be implemented as set out below:
  - Two (2) Single-lane Slow Points in River Street, south west of Broad Street;
  - two (2) Landscaped Median Islands in River Street, between Lower Portrush Road and Broad Street
  - two (2) Single-lane Slow Points in and Beasley Street, south west of Broad Street;
  - one (1) Landscaped Median Island in Beasley Street, between Lower Portrush Road and Broad Street
  - a series of Landscaped Median Islands along the length of Battams Road;
  - a Wombat Crossing in Battams Road, opposite the Royston Park Café;
  - two (2) Landscaped Kerb Buildouts in Addison Avenue; and
  - a Landscaped Median Island and Kerb Buildout in Broad Street.
- 4. That the Committee notes that the citizens who engaged with the Council during the community consultation stage of the *Traffic Management Plan* will be informed of the proposed works and will be given an opportunity to comment on concept designs prior to detail designs being prepared.
- 5. That the Committee notes that the *Stage 2* traffic management devices would be staged over approximately three (3) years and that implementation would be subject to funding allocations as part of the Council's annual budget setting process.
- 6. That the Committee notes that if the *Stage 2* recommendations are endorsed and implemented, the traffic calming measures will be monitored and evaluated to assess the outcomes, prior to consideration of the need for the *Stage 3* recommendations.

#### Cr Knoblauch moved:

- 1. That the report prepared by InfraPlan and Intermethod Consultants, dated 6 October, 2022 and titled Traffic Management in Marden and Royston Park: Community Consultation and Recommendations, as contained in Attachment B, be received and noted.
- 2. That the Committee notes that the Stage 1 recommendation to implement a 40km/h area-wide speed limit in the residential streets bound by Lower Portrush Road, Payneham Road, North Terrace and Hackney Road (subject to consultation), has previously been endorsed by the Council and given that the consultation undertaken for the Marden & Royston Park Traffic Management Plan identified that a 40km/h speed limit was supported by the majority of residents of Marden and Royston Park, consultation will now proceed with residents of Joslin, St Peters, College Park and Hackney to ascertain if these residents also support the introduction of a 40km/h speed limit.
- 3. That having considered the information contained in this report, the Committee recommends to the Council that the Stage 2 traffic management devices be implemented as set out below:
  - Two (2) Single-lane Slow Points in River Street, south west of Broad Street;
  - two (2) Landscaped Median Islands in River Street, between Lower Portrush Road and Broad Street:
  - two (2) Single-lane Slow Points in and Beasley Street, south west of Broad Street;
  - one (1) Landscaped Median Island in Beasley Street, between Lower Portrush Road and Broad Street;
  - a series of Landscaped Median Islands along the length of Battams Road;
  - a Wombat Crossing in Battams Road, opposite the Royston Park Café;
  - two (2) Landscaped Kerb Buildouts in Addison Avenue; and
  - a Landscaped Median Island and Kerb Buildout in Broad Street.
- 4. That the Committee notes that the citizens who engaged with the Council during the community consultation stage of the Traffic Management Plan will be informed of the proposed works and will be given an opportunity to comment on concept designs prior to detail designs being prepared.
- 5. The Committee recommends to the Council that Stage 2 traffic control devices set out in Part 3 of the resolution be implemented as a priority and that adequate resources and funding be allocated by the Council to facilitate the implementation of the devices.
- 6. That the Committee notes that if the Stage 2 recommendations are endorsed and implemented, the traffic calming measures will be monitored and evaluated to assess the outcomes, prior to consideration of the need for the Stage 3 recommendations.

Seconded by Mr Charles Mountain and carried unanimously.

# **Attachment B**

Consultation Report for Proposed Traffic Management Devices in Marden and Royston Park



Monday, 12 February 2024

Dear Resident,

# TRAFFIC MANAGEMENT DEVICE INSTALLATION IN YOUR NEIGHBOURHOOD UPDATE

We are writing to advise you about the Council's proposal to install traffic management devices in your neighbourhood.

As you may recall, these devices were requested by the community following an extensive consultation process in Marden and Royston Park.

For those citizens who did not take part in the community consultation, or may be new to the community, please see a short background summary for your information below.

### **Background**

In 2021, the Council engaged Traffic Engineering Consultants to investigate safety concerns caused by high traffic speed and volumes in some streets of Marden, Royston Park, Joslin and St Peters, which were raised by residents. Analysis of traffic data verified these concerns and identified that traffic management devices were required.

As a result, extensive community consultation was undertaken in 2022 to find out what type of traffic management devices would be preferred by residents in the identified areas.

The Council received more than 400 survey responses to this stage of community consultation, and the majority of the respondents were in support of traffic management devices in order to address safety concerns.

The feedback identified that road closure devices were not supported by the majority of the respondents, instead, slow points and landscaped islands were supported.

It is important to understand that traffic management devices strategically work together in a network which means each device relies on each other to have effect.

These traffic management devices aim to reduce traffic speed, improve walking and cycling amenity, discourage non-local through traffic and increase landscaping opportunities.

### Looking ahead

The Council is now at the stage of installing these devices and you are invited to review the proposed traffic management designs in Marden and Royston Park (between Lower Portrush Road and Battams Road) and provide comments by Friday, 15 March 2024.

To see detailed concept plans of each traffic management device in your neighbourhood, please visit the Council's website www.npsp.sa.gov.au/our\_community/community\_consultation and/or come along to the Community Information Evening.

175 The Parade Norwood SA 5067

PO Box 204 Kent Town SA 5071

Telephone 8366 4555

Facsimile 8332 6338

Email townhall@npsp.sa.gov.au

Website www.npsp.sa.gov.au



100% Australian Made Recycled Paper

Community Well-being is...

Social Equity

**Cultural Vitality** 

**Economic Prosperity** 

Environmental Sustainability

### **Have Your Say**

You are invited to share feedback on the proposed traffic management device designs by completing the survey online or by speaking with us.

### Community Information Evening:

Payneham Community Centre, 374 Payneham Road, Payneham Wednesday, 6 March, 6.00pm to 8.00pm

### Online survey:

Provide your comments by Friday, 15 March 2024.

#### Visit our website:

www.npsp.sa.gov.au/our\_community/community\_consultation or scan the QR code below.

### Hard-copy survey:

Please visit one of our Citizen Service Centre, Libraries or contact the below for a hard copy to be delivered.

### Contact:

### Intermethod

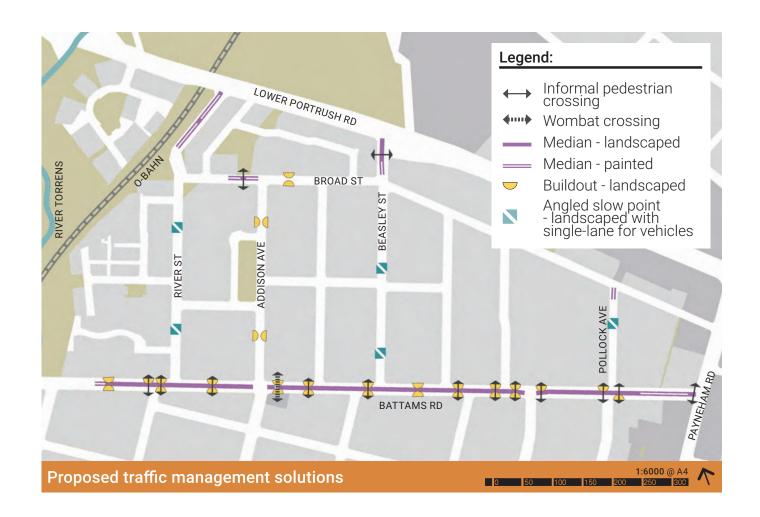
Project Lead, Natalya Boujenko Telephone: 0413 570 229

### Council's Citizen Services

Telephone: 8366 4555



For more information or to visit the website scan the QR Code.





# **Information pack**

### Marden and Royston Park Traffic Management Stage 1

The City of Norwood Payneham & St Peters invites the local community to review the proposed traffic management designs and provide suggestions for potential refinements by Friday 15 March 2024.

### About this project

In 2021, the Council initiated a project to improve traffic management in Marden and Royston Park. After consulting residents and road users in 2022, and evaluating various street redesign options, the Council is now advancing Stage 1 works.

Stage 1 is the area bounded by the O-Bahn corridor, Lower Portrush Road, Payneham Road, and Battams Road, as indicated on the map below. The focus is on creating a calmer and safer local environment, aligning with community feedback and best practice.

This information pack provides details on all proposed new design elements within the study area, including the locations indicated by property numbers on the aerial maps. Artist's impressions have

been incorporated to visualise anticipated appearance of the proposed traffic management designs.

### **About consultation**

The consultation period spans four weeks: from Friday 16 February to Friday 15 March 2024. Residents are encouraged to share feedback on the proposed traffic management layout either through the survey or by submitting written comments to the Council.

### Have your say

### Survey

www.npsp.sa.gov.au/ our\_community/community\_ consultation

Please contact the Council's Citizen Services to request a printed copy of the survey to be mailed to you by phoning 8366 4555.

### Community drop-in session

You are invited to discuss this project with us at:

# Payneham Community Centre

374 Payneham Road, Payneham

Wednesday 6 March, 6:00 pm to 8:00 pm

### Speak with us

Project Lead (Intermethod) Natalya Boujenko T: 0413 570 229

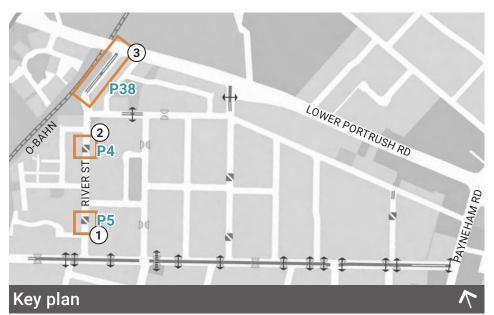
Council's Citizen Services T: 8366 4555



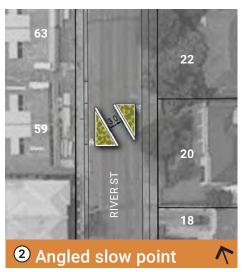


Norwood Payneham & St Peters

### **River Street**









- Landscaped one lane angle slow points to reduce vehicle speeds.
- Vehicles up to 12.5 metres in length can pass through these devices using the fully mountable area.
- Additional parking restrictions will be needed.
- Bicycle bypasses are provided.
- Lighting levels to be checked to ascertain whether additional lighting is required.

(3A)

Landscaped pedestrian island to create a gateway to the suburb, to reduce vehicle speeds and to provide a two stage pedestrian crossing. Island forms part of a continuous median treatment.

(3B)

Landscaped island to reduce vehicle speeds. Any vehicle size can pass this device. Used with a painted median treatment.



### Legend



Landscaped with concrete kerbs

20

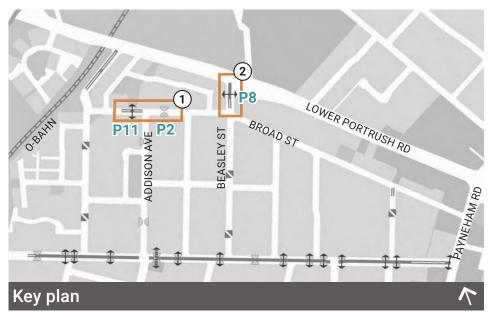


Painted median

P38, P5, P4 Number of parking spaces removed related to specific locations (P4=4 parking spaces)



# **Broad Street and Beasley Street north**

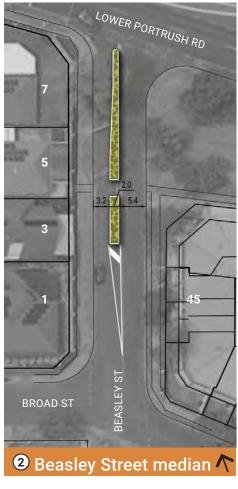


-(1A)-

Landscaped pedestrian island to provide side friction, slowing traffic speeds, and to provide a two stage crossing for pedestrians, located near Willow Bend Reserve.

1B)-

Landscaped buildouts to narrow road width to 5.5m. Landscaped island with pedestrian crossing to slow vehicle speeds, provide a gateway treatment and to improve crossing opportunities and safety.









Painted median

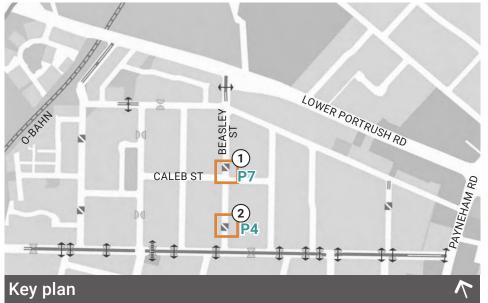
concrete kerbs



Number of parking spaces removed



# **Beasley Street south**






1-2

- Landscaped one lane angle slow points to reduce vehicle speeds.
- Vehicles up to 12.5 metres in length can pass through these devices using the fully mountable area.
- Additional parking restrictions will be needed.
- Bicycle bypasses are provided.

Additional street lighting will be required.





1:750 @ A4

10 20 30

Legend

Landscaped with

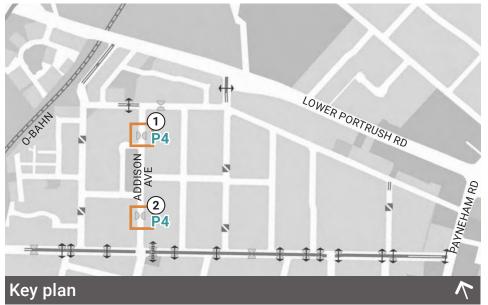
concrete kerbs

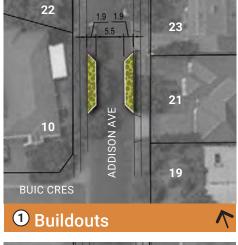
P7, P4 Number of parking spaces removed





# **Addison Avenue**





(1)-(2)

Landscaped kerb extensions to narrow road width to 5.5m.

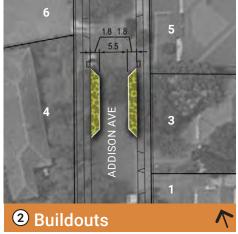
### Legend



Landscaped with concrete kerbs



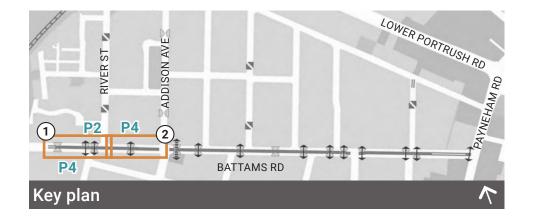
Number of parking spaces removed







### **Battams Road west**



### Legend



Landscaped with concrete kerbs



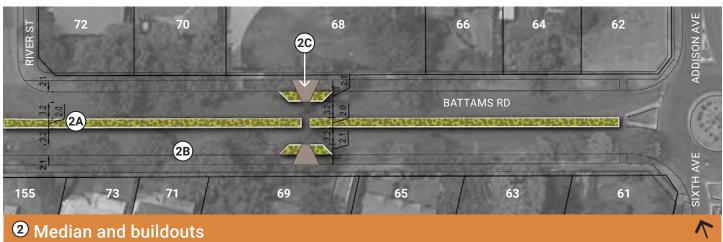
Pavement - concrete to match existing

P4, P2

Number of parking spaces removed

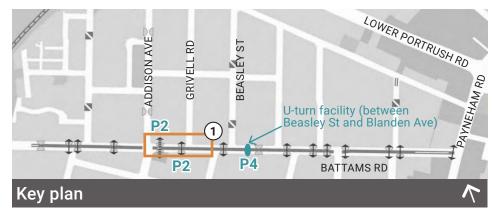
- Kerb protuberances placed every 75m to 125m to create side friction and reduce vehicle speeds.
- 3.2m lane width allows for a reverse parallel parking manoeuvre.
- 1.5m gaps to allow cyclists to turn right.
- Landscaped kerbed median to provide side friction and to dissuade unwanted through traffic. Width varies from 2.6m to 2m.
- Kerb protuberances at informal pedestrian crossing locations.
- On-street parking is under utilised and therefore will not hinder a vehicle passing a broken down vehicle.







### Battams Road - retail area



### Legend



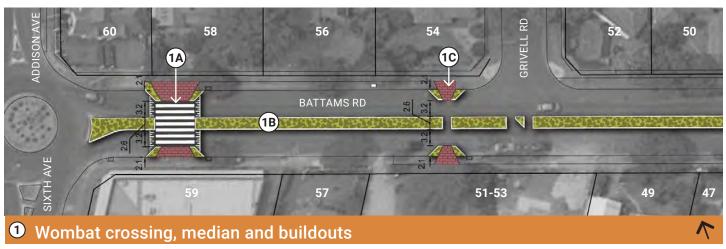
Landscaped with concrete kerbs



Pavement - brick to match existing

P4, P2

Number of parking spaces removed



(1A)-

Wombat crossing opposite retail outlets.

1:750 @ A4 D | 10 | 20 | 30

(1B)-

2.6m wide landscaped kerbed median to create side friction and reduce speeds



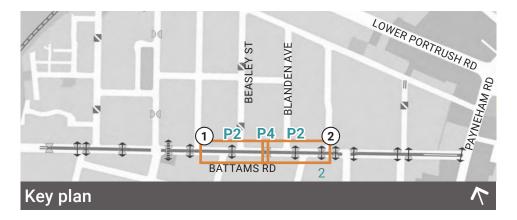
Kerb protuberances at informal pedestrian crossing location, near retail outlets and post box. Offset from existing location to allow for domestic crossover.







### **Battams Road - central**



### Legend



Landscaped with concrete kerbs



Pavement - brick to match existing

P4, P2

Number of parking spaces removed

-(1A)-(2A)

2.6m wide landscaped kerbed median to create side friction and reduce speeds.

2 Median and buildouts

(1B)

Kerb protuberances at informal pedestrian crossing location, along Beasley-Fifth desire line.

(2B)

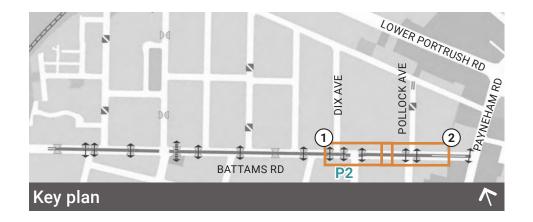
Kerb protuberances placed every 75m to 100m to create side friction and reduce vehicle speeds.







### Battams Road - east



### Legend



Landscaped with concrete kerbs



Pavement - brick to match existing



Pavement - concrete to match existing



Number of parking spaces removed

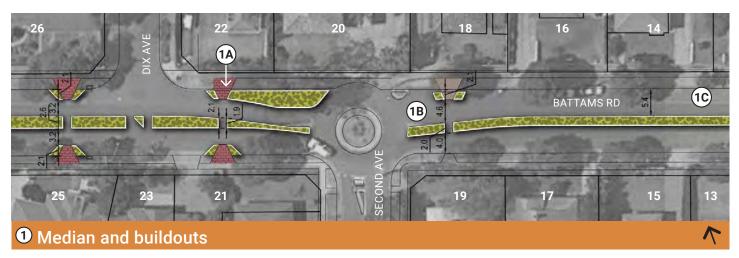


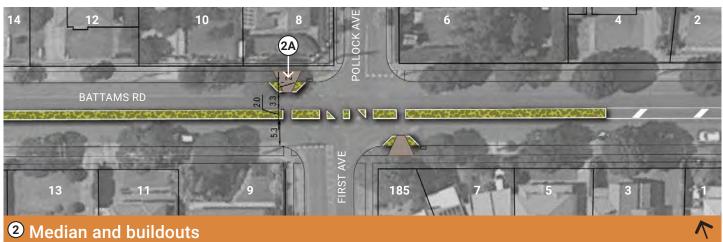
1B ac

Wide lanes at roundabout to accommodate heavy vehicle movements.

Under-utilised on-street parking provides passing places for broken down vehicle scenario. Parking survey may be required to gauge exact parking utilisation.

Kerb protuberances at informal pedestrian crossing location, along Pollock-First desire line.

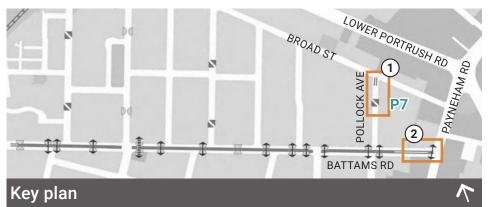




10 20



# Battams Road entry and Pollock Avenue



### Legend



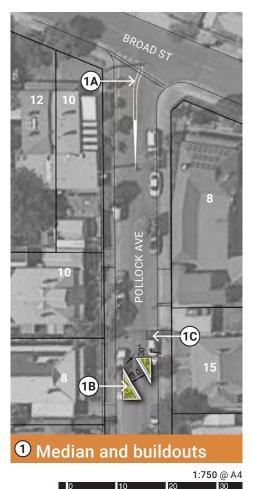
Landscaped with concrete kerbs



Painted median



Number of parking spaces removed





-(1A)-

- Short pavement bar median to reduce turning speeds.
- Pavement bars placed to avoid spoon drain and pedestrian crossing desire line.
- Parking restrictions extended to improve compliance with Australian Road Rules 208 parking adjacent to a continuous dividing line.

(1C)

Existing tree planters will need to be removed to allow cyclists to bypass the device.



Median to provide a gateway to the traffic calmed area and a two stage crossing for pedestrians.

\_(1B)

- Landscaped one lane angle slow point to reduce vehicle speeds.
- Vehicles up to 12.5 metres in length can pass through these devices using the fully mountable area and additional parking restrictions will be needed.
- A bicycle bypass is provided.
- Lighting levels to be checked to ascertain whether additional lighting is required.

# YOUR SAY SURVEY MARDEN AND ROYSTON PARK TRAFFIC MANAGEMENT DESIGNS

Before completing this survey, please review traffic management designs presented in the information pack via our consultation webpage: https://www.npsp.sa.gov.au/our\_community/community\_consultation

ABOUT YOU ———	
	Are you a (please tick all that apply to you)
First name	Resident of Marden/Royston Park
Last name	Property owner in Marden/Royston Park
	Visitor to Marden/Royston Park
Street address	Worker in Marden/Royston Park
Suburb	Travel through Marden/Royston Park
Email address	Under 18 18-24 25-34 35-44 45-54 55-64 65-74
	Your age group
YOUR FEEDBACK ——	
Please share your comments	regarding the traffic management proposal for River Street:

# MARDEN AND ROYSTON PARK TRAFFIC MANAGEMENT DESIGNS SURVEY

2.	Please share your comments regarding the traffic management proposal for Broad Street:
3.	Please share your comments regarding the traffic management proposal for Beasley Street:
4.	Please share your comments regarding the traffic management proposal for Addison Avenue:

# **MARDEN AND ROYSTON PARK** TRAFFIC MANAGEMENT DESIGNS SURVEY

5.	Please share your comments regarding the traffic management proposal for Battams Road:
6.	Please share your comments regarding the traffic management proposal for Pollock Avenue:
7.	Do you have any further comments about traffic management in Marden or Royston Park?



City of Norwood Payneham & St Peters 175 The Parade, Norwood SA 5067

Email Website Socials

Telephone 08 8366 4555 townhall@npsp.sa.gov.au www.npsp.sa.gov.au @cityofnpsp

# **Attachment C**

Consultation Report for Proposed Traffic Management Devices in Marden and Royston Park



# **ENGAGEMENT FEEDBACK**

# LOCAL AREA TRAFFIC MANAGEMENT IN MARDEN AND ROYSTON PARK

Prepared for the City of Norwood, Payneham & St Peters May 2024



### **©2**

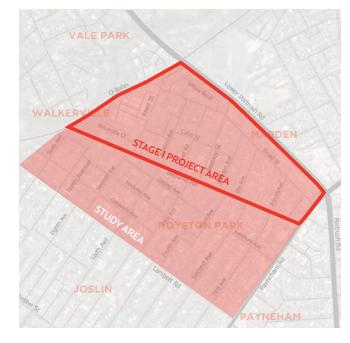
# **EXECUTIVE SUMMARY**

# ENGAGEMENT FEEDBACK LOCAL AREA TRAFFIC MANAGEMENT IN MARDEN AND ROYSTON PARK

### INTRODUCTION

Intermethod was engaged by the City of Norwood, Payneham and St Peters (the Council) to conduct consultation with local residents regarding proposed traffic management plans in the Marden and Royston Park suburbs bound by Lower Portrush Road, Payneham Road, Battams Road and the O-Bahn Busway corridor. This project is Stage I of the two-stage project covering a broader study area bound by Lower Portrush Road, Portrush Road, Payneham Road, Lambert Road and the O-Bahn Busway corridor.

The Council initiated this project in 2021 in response to ongoing concerns raised by local residents regarding speeding and "rat running". The Council elected to proceed with design development in two stages, commencing with Stage I as delineated by the orange border on the map. Building upon feedback gathered during consultation process in 2022 that explored several options for the study area and in alignment with the Council's directives, local area traffic management designs were refined into a consolidated proposal for this Stage I area, which underwent consultation in 2024.



### CONSULTATION

The consultation period for Stage I project area began on 16 February 2024 and concluded on 15 March 2024. Residents were encouraged to share their feedback by completing a survey or contacting a member of the project team by phone. A community information evening held on 6 March 2024 at the Payneham Community Centre offered an opportunity for direct face-to-face engagement.

people participated in engagement activities

people completed a survey (250 online and 16 - in a paper format)

people engaged in conversation with a member of the project team via phone

people attended a community workshop on 6 March 2024

people submitted a response in writing (via e-mails or letters)

**64%** of survey respondents lived in the immediate area where new traffic management devices were proposed (Stage I area) and

82% lived in the broader study area.

### **FEEDBACK**

The project spurred a robust community debate regarding its merits and necessity, leading to varying perspectives among residents. Feedback encompassed a variety of divergent views: a significant portion of individuals expressed support and advocated for the project's implementation, while also a similar proportion of individuals voiced objections, preferring the area to remain unchanged.

#### Feedback revealed:

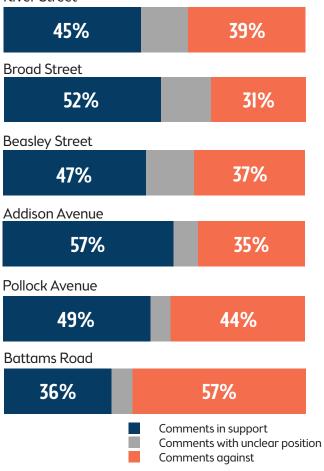
- When analysing responses from residents residing on streets with proposed designs, a majority of respondents voiced their lack of support for the proposals. Nonetheless, when evaluating feedback from residents across the entire study area, a greater proportion expressed support for the proposals compared to those who opposed them, with the exception of Battams Road. This highlights the residents' desire to have the area calmed while simultaneously expressing reluctance to endorse changes directly in front of their properties.
- The proposals elicited a high degree of division, with support and opposition almost evenly balanced in numbers. Consequently, there will likely be significant disappointment if the proposals fail to proceed, along with strong opposition if they proceed.
- ▶ The Battams Road proposals garnered the least support from respondents among all streets in the study area, primarily due to concerns regarding decreased accessibility, inconvenience caused by turn restrictions and the loss of parking spaces. Opinions were divided regarding

- the necessity of the wombat crossing and whether losing parking spaces was justified for the limited pedestrian traffic in the area.
- Among the supportive feedback received, respondents emphasised the importance to address fast vehicle speeds through the area and, to a lesser degree, address unnecessary traffic cutting through the area. Numerous comments expressed support for the proposal, encouraging the Council to proceed with it.
- Among the opposing feedback received, key concerns included:
  - » Perception that the issue was minor or nonexistent, hence not warranting a response
  - » Major inconvenience to local traffic movements that would outweigh any benefits
  - » Likely increase in travel time
  - » Traffic relocation to other streets in the study area
  - » Loss of car parking
  - » Inhibiting access by larger vehicles, such as waste collection vehicles, buses, trailers and campervans
  - » Requests to address the primary cause of "rat running", being congestion on adjacent arterial roads.
- Residents suggested alternative approaches and designs, such as implementing a speed limit reduction to 40 km/h without additional physical installations, opting for speed humps instead of landscaped buildouts and incorporating additional roundabouts within the area.

# SURVEY COMMENTS SENTIMENT ANALYSIS

To gauge the collective stance of respondents toward the proposed development, comments were categorised as either supportive or opposing, based on the evident nature of the comments. The charts below illustrate sentiment analysis for 82% of survey respondents who lived in the study area.

#### River Street



### 'Engagement feedback: Local area traffic management in Marden and Royston Park'

vI, 15 May 2024 Report prepared for:



Norwood Payneham & St Peters

Report prepared by:



### © Intermethod Pty Ltd

This work is intended solely for the use of the Client. Intellectual Property (IP) rights for this report, its findings and conclusions rest with the Client. Intermethod retain their rights as authors under Australian copyright law. The IP for any processes developed for analysis documented in this report is retained by Intermethod. The IP for any data used for this report rests with the identified supplier of that data.

# **CONTENTS**

BACKGROUND	1
Introduction2	
Traffic management proposal3	
Consultation approach4	
Consultation feedback analysis5	
ENGAGEMENT FEEDBACK SUMMARY	6
Consultation respondents7	
River Street10	
Broad StreetII	
Beasley Street12	
Addison Avenue13	
Pollock Avenue14	
Battams Road	
Further feedback16	
DETAILED COMMUNITY FEEDBACK	17
River Street	
Broad Street30	
Beasley Street	
Addison Avenue46	
Pollock Avenue51	
Battams Road59	
General comments84	
Written submissions105	

APPENDIX: CONSULTATION MATERIALS DISTRIBUTED IN THE STUDY AREA

# BACKGROUND

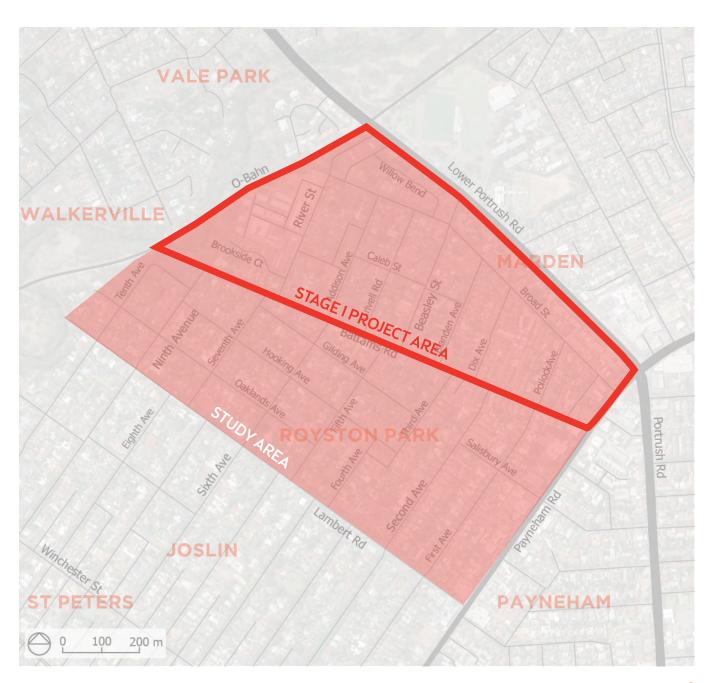


### INTRODUCTION

Intermethod was engaged by the City of Norwood, Payneham and St Peters (the Council) to conduct consultation with local residents regarding proposed traffic management plans in the Marden and Royston Park suburbs bound by Lower Portrush Road, Payneham Road, Battams Road and the O-Bahn Busway corridor. This project is Stage I of the two-stage project covering a broader study area bound by Lower Portrush Road, Portrush Road, Payneham Road, Lambert Road and the O-Bahn Busway corridor.

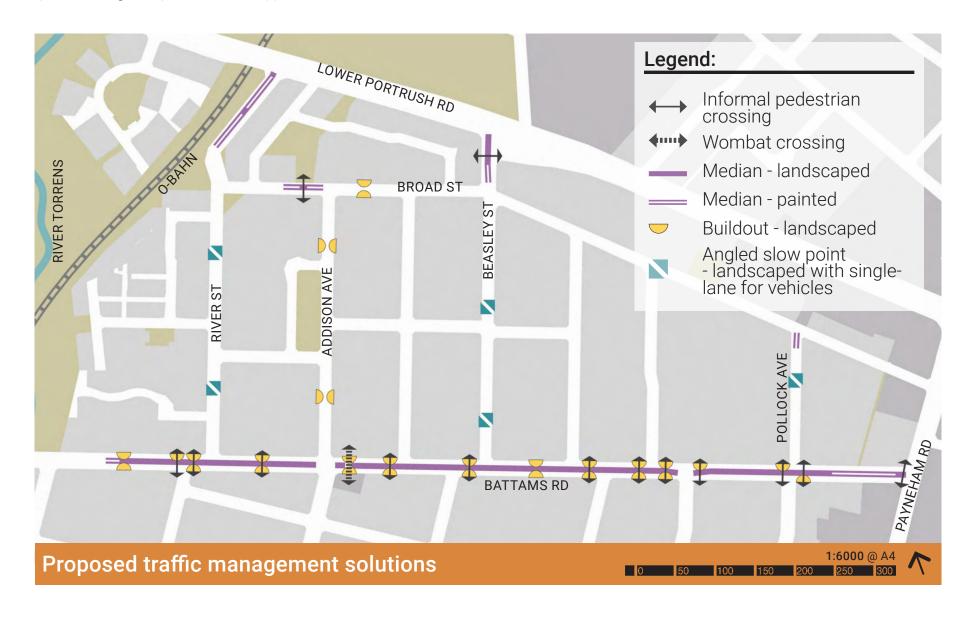
The Council initiated this project in response to ongoing concerns raised by local residents regarding speeding and "rat running". These issues were thoroughly investigated, and traffic management options were developed for the extent of the study area (shown in in orange on the map) and consulted on in 2022. The findings and community engagement feedback were compiled in a project report titled 'Traffic Management in Marden and Royston Park: Community consultation and recommendations' (Intermethod and InfraPlan, 2022), available on the Council's website.

The Council elected to proceed with design development in two stages, commencing with Stage I as delineated by the orange border on the map. Building upon feedback gathered in 2022 and in alignment with the Council's directives, local area traffic management designs were refined into a consolidated proposal for this Stage I area, which underwent consultation in 2024. This report documents the feedback received during this consultation process.



### TRAFFIC MANAGEMENT PROPOSAL

The map on this page outlines the conceptual plan for the devices proposed within the Stage I area. The complete consultation pack, inclusive of artist's impressions (photomontages), is provided in the Appendix.



### CONSULTATION **APPROACH**

The consultation period for Stage I of the study area began on 16 February 2024 and concluded on 15 March 2024. Residents were encouraged to share their feedback through various channels:

- Completing an online survey
- Filling out a hard copy survey
- Contacting a member of the project team via phone
- Submitting feedback via email.

All residents within the study area were invited to participate in this consultation. Residents were informed about the consultation process through a letter hand-delivered to their mailboxes. The letter, included in the Appendix, outlined the feedback methods available.

### INFORMATION SESSION

On 6 March 2024, a community information evening was hosted at the Payneham Community Centre from 6 pm to 8 pm. This event marked three weeks into the consultation period, during which over 30 individuals had already reached out to the project team with comments, questions, and feedback. Drawing upon these interactions, a 40-minute presentation was crafted to address frequently asked questions.

The information session featured readily available hard copy drawings and surveys. Large-format project information was displayed on the walls of the community centre, providing attendees with ample opportunity to engage, seek clarification or voice concerns with members of the project team. Six team members were on hand to engage with residents, along with the presence of two Ward

Councillors. Hard copy surveys were available during the session for providing feedback during or after the session.

The session attracted a robust turnout, with approximately 50 community members in attendance.



# CONSULTATION FEEDBACK ANALYSIS

The project spurred a robust community debate regarding its merits and necessity, leading to divergent views among residents. Feedback encompassed a variety of divergent views: a significant portion of individuals expressed support and advocated for the project's implementation, while also a similar proportion of individuals voiced objections, preferring the area to remain unchanged.

A total of 266 survey feedback forms were submitted, accompanied by 40 phone calls and eight written submissions.

### Categorisation and grouping of feedback

The survey specifically solicited responses regarding streets affected by the project, and therefore this report organises feedback on a street-by-street basis.

All comments from the survey were categorised into generalised topics, facilitating the grouping of feedback for better coherence. For instance, if a predominant concern centred around parking, the comment was categorised under the 'parking' theme, allowing for the majority of parking-related comments to be presented together.

Furthermore, some residents offered detailed responses addressing multiple topics for each street. In some cases, lengthy comments were divided into two parts (or three in the case of Battams Road, which garnered the highest volume of feedback), and attribute to two categories, enabling a more

thorough analysis. Comments were split only if the overall meaning would not be lost or diluted.

### Feedback sentiment analysis

To gauge the collective stance of respondents toward the proposed development, comments were categorised as either supportive or opposing, based on the evident nature of the comments. This categorisation was carried out alongside the thematic grouping of comments into generalised topics. As a result, it is conceivable that within any given topic—such as speed—there would be comments both in favour and against the proposals, considering the impact on vehicle speeds.

The next section of this report, titled 'Engagement feedback summary', provides a high-level analysis of the feedback, focussing on sentiment and generalised topics.

### Verbatim survey feedback

The 'Detailed community feedback' section of this report contains verbatim feedback provided by residents. Each bullet point represents the viewpoint of a different respondent. Comments are presented exactly as submitted by the residents, without any editing for grammar or spelling. References to individuals have been omitted to protect their privacy.

### Phone conversations

Phone conversations have been summarised and included in the 'Detailed community feedback' section, after survey feedback. Each bullet point captures a conversation with a distinct caller. Where

callers occasionally followed up via email or text messages, these have been incorporated alongside their phone feedback.

### Written submissions

Written submissions are included in full at the end of the 'Detailed community feedback' section with personal details redacted.

# ENGAGEMENT FEEDBACK SUMMARY



### **CONSULTATION RESPONDENTS**

300+ people participated in engagement activities

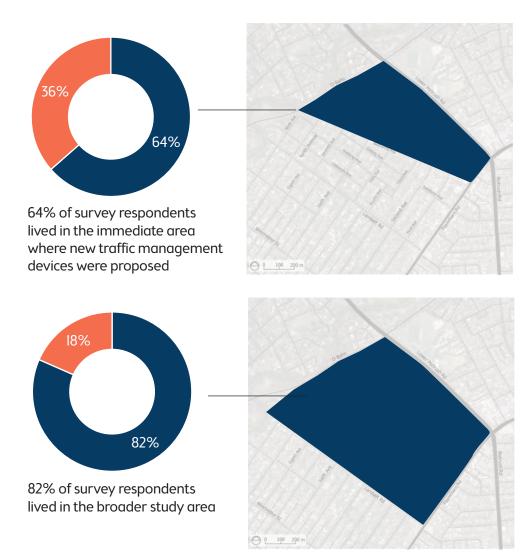
people completed a survey (250 online and 16 - in a paper format)

people engaged in conversation with a member of the project team via phone

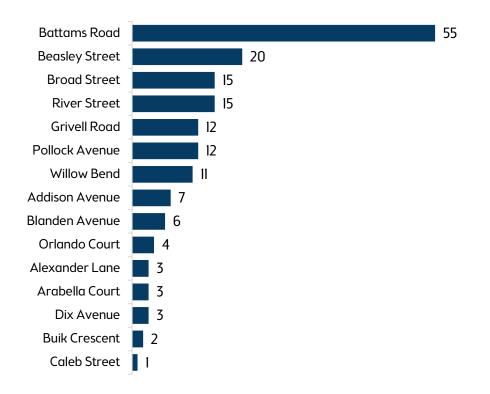
people attended a community workshop on 6 March 2024

people submitted a response in writing (via e-mails or letters)

### Relationship to the study area



# Number of respondents from each street in the immediate area where new traffic management devices were proposed

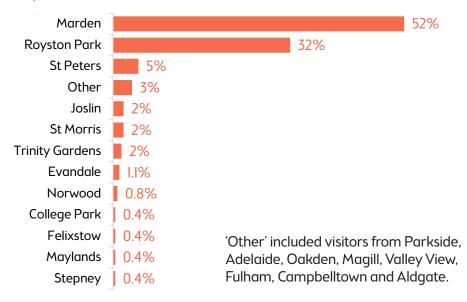


### Number of online surveys received daily



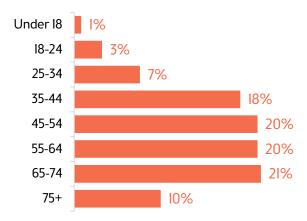
### **SURVEY RESPONDENTS**

### Respondent's suburb



### Respondent's age group

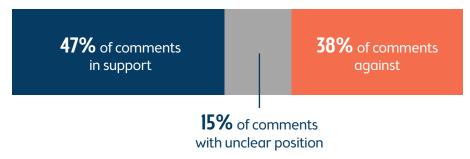
262 respondents



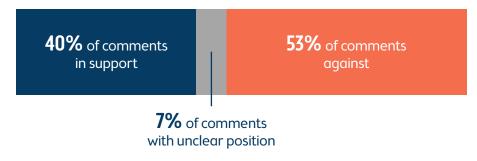
### **RIVER STREET**

### **SURVEY SENTIMENT ANALYSIS**

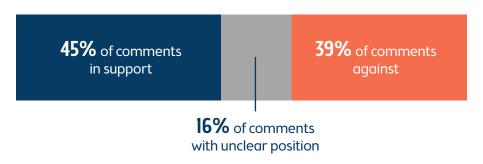
All respondents – 187 responses



### River Street residents – 15 responses

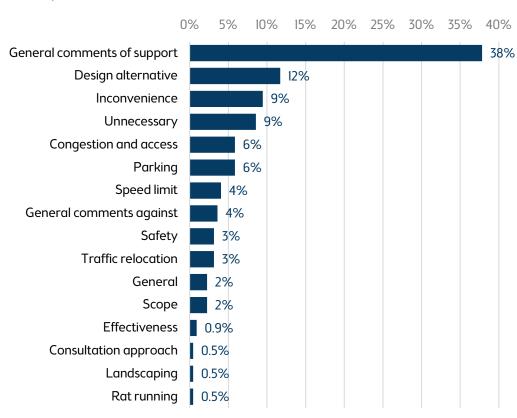


### Study area residents – 121 responses



### **SURVEY CONTENT ANALYSIS**

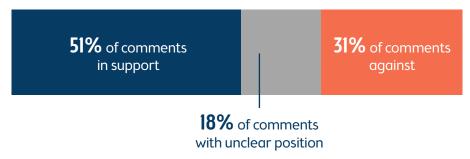
Recurrence of generalised topics in comments 187 respondents, 221 comments



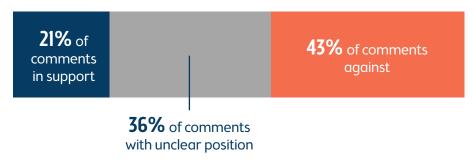
### **BROAD STREET**

### **SURVEY SENTIMENT ANALYSIS**

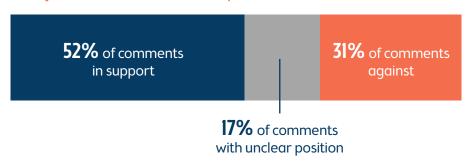
All respondents – 153 responses



### Broad Street residents – 14 responses



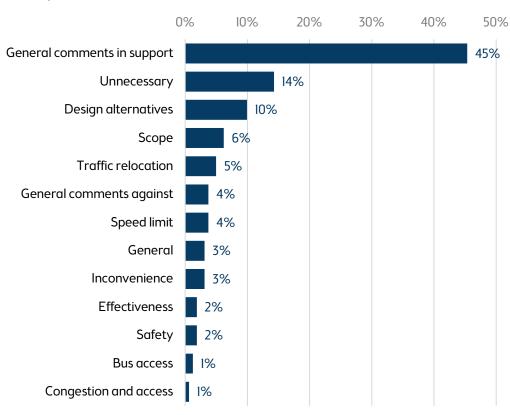
### Study area residents – 102 responses



### **SURVEY CONTENT ANALYSIS**

Recurrence of generalised topics in comments

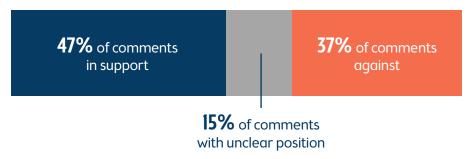
153 respondents, 161 comments



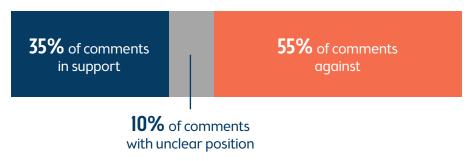
### **BEASLEY STREET**

### **SURVEY SENTIMENT ANALYSIS**

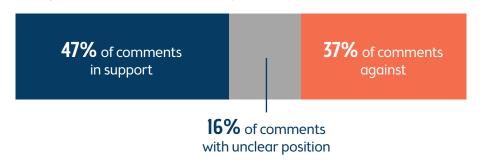
All respondents – 171 responses



### Beasley Street residents – 20 responses

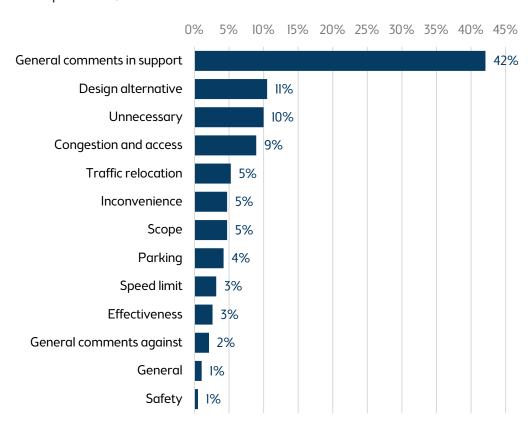


### Study area residents – 112 responses



### **SURVEY CONTENT ANALYSIS**

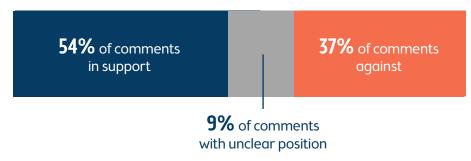
Recurrence of generalised topics in comments 171 respondents, 190 comments



### **ADDISON AVENUE**

### **SURVEY SENTIMENT ANALYSIS**

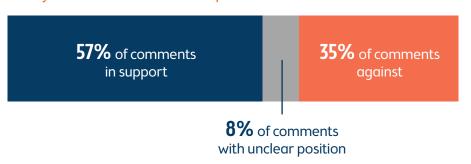
All respondents – 149 responses



### Addison Avenue residents – 5 responses

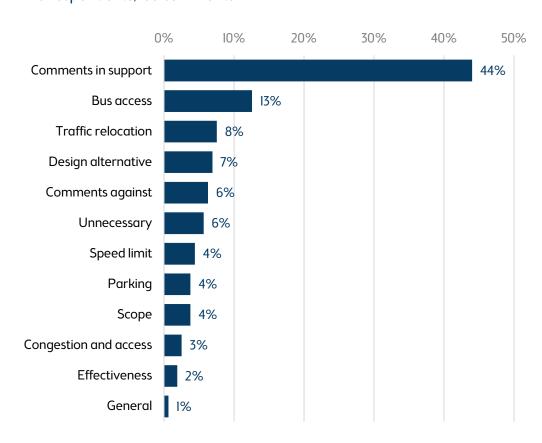


### Study area residents – 99 responses



### **SURVEY CONTENT ANALYSIS**

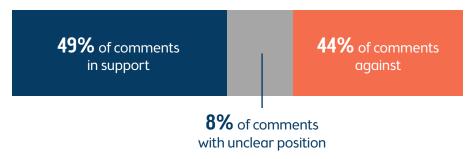
Recurrence of generalised topics in comments 149 respondents, 159 comments



# **POLLOCK AVENUE**

#### **SURVEY SENTIMENT ANALYSIS**

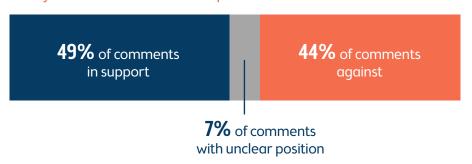
All respondents – 133 responses



Pollock Avenue residents – 11 responses

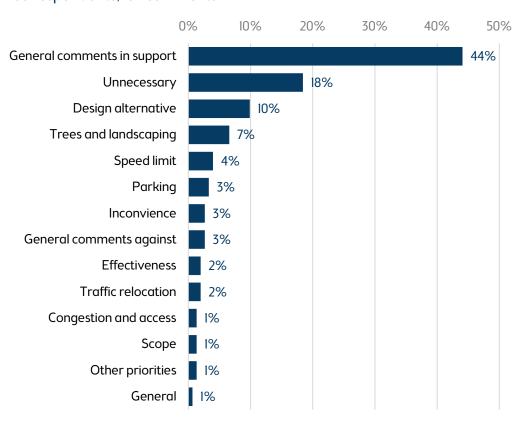


Study area residents - 90 responses



#### **SURVEY CONTENT ANALYSIS**

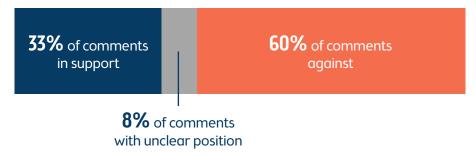
Recurrence of generalised topics in comments 133 respondents, 152 comments



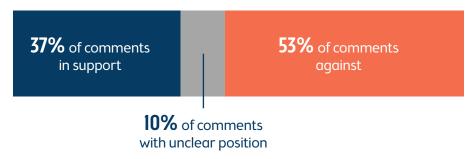
# **BATTAMS ROAD**

#### **SURVEY SENTIMENT ANALYSIS**

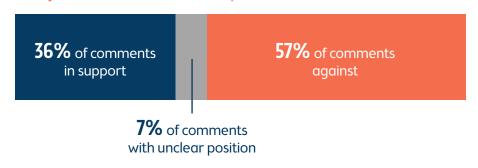
All respondents – 230 responses



# Battams Road residents – 51 responses



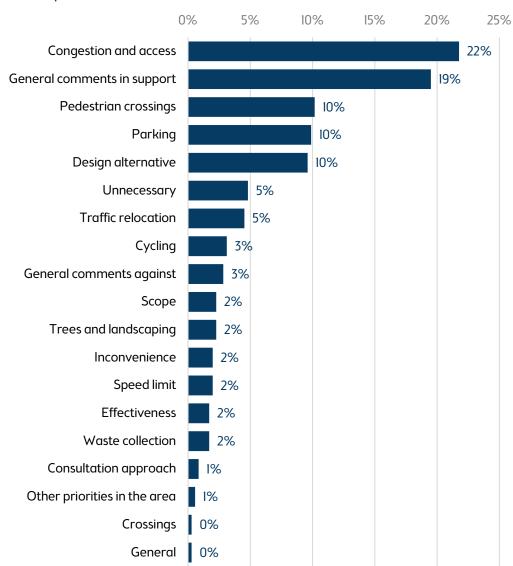
# Study area residents – 112 responses



# **SURVEY CONTENT ANALYSIS**

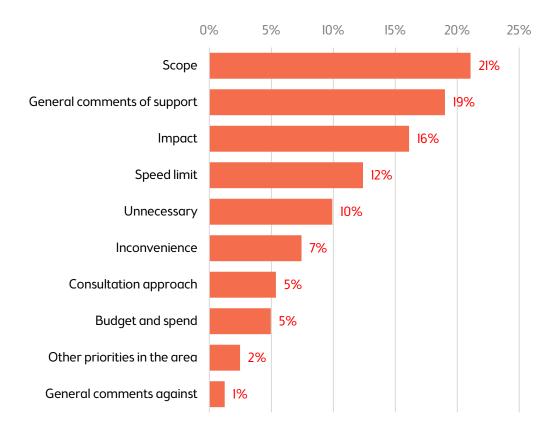
Recurrence of generalised topics in comments

230 respondents, 354 comments



# **FURTHER FEEDBACK**

# **SURVEY CONTENT ANALYSIS**



# DETAILED COMMUNITY FEEDBACK

This section contains all comments exactly as submitted by the respondents, including their original syntax, spelling, and grammar, as entered by the respondents themselves.



## **RIVER STREET**

## **SURVEY COMMENTS**

Presented by generalised topics/categories in alphabetical order

## Congestion and access

- A lot of traffic turns left from River Street into Lower Portrush Road. Fortunately the road is wide enough to accommodate the occasional right turner without holding up the majority of left turners. The proposed Median strip must allow for a dedicated right turn lane so left turners are not needlessly held up by the oftenlong delays in turning right. Also I question the narrowing of River Street to a single lane in two spots. At busy times this will cause delays and I suspect road rage when a line of traffic is held up by a succession of cars going the other way.
- I object to the installation of 2 angled slow points. We have a large caravan that would potentially not get through the angled slow points.
- I strongly object to the proposal. I am upset about the loss of ability to safely enter my residence from Lower Portrush Road due to closure of the right hand turn to Battams Road. Lower Portrush Road is one of my primary routes to a number of common destinations. It appears I would have to travel down River St, turn left into Battams to reach the roundabout, then return down Battams. My neighbours would have to make a second U-turn in front of my house to access their properties. Alternatively I would need to turn from River St

- into Broad or Tippet St, then Addison Rd then down Battams. In all cases there is an increase in traffic volumes due to the extra distance, and accident hazards due to the extra intersections passed through, and U-turns required. The plan increases traffic volumes on Broad, Tippet, Addison and Battams.
- I think this may lead to an accumulation of traffic. I find this road already slow with cars lining up at times. I'm not sure if single-line devices are wise. However, with decrease traffick on battams this may improve.
- NO to a single lane for vehicles. It will slow down the local traffic which will be a nonsense, esspecially at busy times (e.g. people driving to or coming back from school or work).
- Please ensure there is still room for two cars (in the left lane) at the end of River Street near Lower Portrush Road for turning onto the road. Please ensure there is room for cars to easily turn left onto Lower Portrush road as well as room for the cars taking longer to turn right onto Lower Portrush road. This is a busy corner particularly at peak hour so having the room for cars turning both left and right is essential.
- Please keep this road open for access to Portrush Road - there are only two outlets to the Portrush Road river crossing from my area on the Royston Park / Marden side of the suburb, and we need both of them.
- River St is the only access point for me to leave the development I live in on Arabella Court. Installing single-lane angled slow points reduces accessibility for residents of this development,

- accessibility for emergency services and for rubbish collection. This will create congestion that does not otherwise exist and make it difficult to turn out of my street. I am strongly opposed to any changes to River St. This plan is trying to address problems that don't exist.
- River St should not be reduced to s single lane at any point and especially not either side of Arabella St as this will make turning right from Arabella onto River harder than it is currently during peak periods. This stoppage of flow will become compounded when several cars moving in both directions have to stop completely until all cars going in one direction have passed the restriction point. Slowing traffic is credible but stopping the flow will cause a bottleneck and a lot of frustration to River St users and yo users of the streets running off River St.
- The landscaped median is a good idea. I would strongly encourage road markings with a clearly separated lane for vehicles turning right onto Lower Portrush Road, as the reduced width of the outgoing lane due to the median will increase the likelihood of right-turning vehicles blocking the road for left-turning vehicles (this is already a problem, with the road as wide as it currently is).
- The slow angle points will create a back log of cars from both directions This road is heavily used by residents and drivers using the route as a shortcut. This will create traffic congestion and safety issues for residents and road users. The median strip will serve to slow and hopefully discourage non residents from using River Street.

- At the intersection of River St and Lower Portrush Rd there currently exists space for cars to create two lanes leaving River St - one turning right and one turning left. If you put in an ugly painted median all you will do is make that intersection a black spot. Having the two channels of traffic means waiting times to turn left are reduced and driver frustration/risk taking is reduced. If you force everyone to wait in a single lane to turn at that busy and widespanning intersection I'd expect an increase in accidents (serious ones at that given the trucks that constantly drive that road). A painted median will only make that end of the road look more dry, ugly and desolate and increase risk at the intersection.
- I do not support the removal of turning right from River Street into Battams Road West. Without a right hand turn into Battams Road traffic the increase in traffic would then be funnelled to Sixth Avenue or worse creates heavy traffic through a quiet street such as Tippett Avenue.

## Consultation approach

Would like to see the council draw the plans on the road as it is difficult to see how this will affect our property and getting out onto the street from our drive even using spray to size edges of exactly where it will be.

## Design alternatives

I don't think the traffic management addresses

- the Lower Portrush road entrance to River Street issue as the speed the cars go around the bend is alarming. The proposal is for median painted lines. I feel a small roundabout and an informal pedestrian crossing road at the intersection of Broad and River Street to reduce speed.
- I would rather have River Street from Lower Portrush to Broad St as a landscaped median. The painted median proposed will not be as effective and a waste of capital. Additionally, a landscaped median will help with the suburb gateway aspect you are trying to achieve. Median with landscape on this portion is the way to go.
- If fine with the slow points going along River St and not being able to turn into and out River St, but only during peak hour 'rat running' times.
- I'm glad that there will be a landscaped divider however I would prefer one that went the entire length of the upper part of River street.
- Install Speed Cushion between Lower Portrush Road and Broad Street to slow down traffic before getting to Broad Street corner.
- Joslin, & St Peters should be the same.
  River Street between Lower Portrush Road & Broad Street:
  1) I agree with 3A, landscaped pedestrian island.
  2) I do not agree with 3B, instead I would like to see two "Flat top road bumps" installed along this section. Perhaps combined with possible road narrowing. I would like to discourage

traffic wanting to enter this road. I do not want

angled slow points on River Street, between

- Broad Street and Battams Road. If vehicle thoroughfare is made too difficult in one street, it will only divert the traffic to the next easiest street to traverse. Instead I would suggest a combination of raised speed bumps combined with road narrowing, up to three bumps along this section. I would like to see median strips at all T intersections to slow traffic.
- Median could be planted out more rather than just painted. If angled slow points retain line of sight, they can be treated as a "challenge" for drivers rather than actually slowing their speed. I suggest planting them up a bit so people actually slow down. Missed opportunity to improve cycling experience along here.
- No right hand turn from Lower Portrush Road 7.00am to 9.00am onto River Street.
- Slowing down traffic on River Street is very desirable but would be better done with speed humps (as has worked with Bakewell Road Evandale) to avoid the loss of so many parking spaces.
- The 2 angled slow points won't be enough to prevent cars using River, Battam and Sixth as a short cut. In the mornings, the traffic is one way from Lower Portrush through to Stephens Tce with most cars not even stopping at the intersection of Battams/River. Surprised there aren't more collisions. There should be a stop sign placed at this intersection.
- These should be landscaped buildout kerb extensions to narrow road width - not one lane angled slow points. Current proposal is too restrictive for residents.

- Too many obstacles proposed. Probably just need one angled slow point in the middle and the median at the northern end.
- Two angled slow points is overkill. This street already gets busy during peak times, this will make the thoroughfare unnecessarily crowded. One will suffice.
- But there is a bigger problem for all inner suburbs of the CBD area. It's Rat Running. We need to look at the big picture. Your proposal will be a temporary fix to slowing down the traffic, but not Rat Running. I do understand the issue of emergency vehicle access makes it difficult to stop Rat Running.
- If the idea is to slow traffic place speed humps which would be more effective in managing vehicle flow without stopping the flow when 2 cars meet at the same time at the point of restriction.
- Alternatively the building of round-a-bouts at the intersections of River & Tippet Streets and River and Broad Street, would have better impact on slowing traffic and in particular for drivers exiting from Broad onto River where cars travel at excessive speed exiting Lower Portrush Road. I don't accept the suggestion that round-a-bouts are unsafe for pedestrians, surely, she speeding drivers are a bigger problem for pedestrians. This is a dangerous intersection and proper consideration should be given to a round-a-bout utilising the land showing as '20 River Street' on Google maps, to make it feasible.
- Even better would be a the continuation of the

- median strip up the middle and/or speed humps in conjunction with the slow points. Or round a bouts.
- Having a painted median strip, only half the length that is in the proposal, at the corner of Broad St and Lwr. Portrush Rd would suffice here.
- However at the Battams Rd end of River St I would very much like to be able to turn right onto Battams Rd, towards Ninth Ave. Otherwise I need to deviate via the Sixth Ave-Battams Rd roundabout.) This could easily be accomplished, without encouraging ratrunners, by modifying the raised median strip on Battams Rd to allow right turns out of River St into Battams Rd (to the NW), but no right turn from Battams Rd into River St. I see from the detailed information pack that the width of the Battams Rd raised median strip is 2 to 2.6 m (2 m near River St and 2.3 m near Seventh Ave), which might be (close to?) sufficient for a kind of slip lane onto Battams Rd for those who have just turned right out of River St. I suppose a simple "No Right Turn" sign for Battams Rd vehicles travelling NW would not be regarded as sufficient. Might a suitably angled gap in the median strip work? - angled approximately west from River St (travelling SW) to Battams Rd (travelling NW towards Ninth Ave), probably in conjunction with a No Right Turn sign from Battams Rd (travelling NW from Sixth Ave) onto River St.
- However, if you proceed, 2 angled stop points are excessive. I would suffice or even just I speed hump. Nowhere else in Adelaide are there 2

- angled stops so close together.
- I have rarely seen a community so opposed to a project and would urge Council to rethink the proposals to a more basic solution - Such as no entry at the peak morning rush hour.
- Installing speed bumps or wombat crossings along River St will do the job without significant adverse impact on the residents in these complexes.
- It needs a roundabout at Battams River.
- Maybe one or two speed humps is all that is needed to slow any hoons.
- Needs some way to slow down traffic entering from Portrush Rd as people crossing at the end of Broad St are often threatened by cars coming quickly around what is a 'blind' corner. This is not part of bus route so some traffic calming measure between Portrush Rd and Broad St would be very helpful in improving the safety for pedestrians. There is a lot of pedestrian traffic at this intersection as it is the entry way into the Linear Park.
- Please reconsider by using speed humps instead.

#### Effectiveness

- I question the benefit and impact that 3A and 3B will achieve on the upper end of River St white paint is useless and ugly. The garden beds are small and ineffective.
- Your proposal will not stop the volume of morning traffic. You cannot even walk across River St in the morning due to volume and

having to give way to all the cars. Resident traffic and access only.

#### General

- No strong opinion, beyond general concerns regarding the plan in total.
- Not sure.
- River St is very busy. It should be noted that it is one of two ways in which residents can access Lower Portrush road. Median Strip and islands good idea to slow down traffic.
- There are quite a large number of residents who live in the apartments/townhouses on River Street, my opinion is that River Street should be considered more of a 'thoroughfare' so as to assist those residents, however my support is with the opinion of the people who live on and just off of River Street.
- Would be happy to defer giving an opinion, preferring to let the residents of River Street to have sway on discussions for their street.

## General comments against

- I do not agree with the proposal.
- I object the traffic management in river street because it will create an issue more than fix it.
- I would prefer no changes to the current situation.
- No change.
- No specific comment other than general comment strenuously oppose these measures.

- Not in favour.
- The angled slow points in River St are unnecessary. They will just be a nuisance to locals that drive down River St to gain access to Lower Portrush Rd. The painted median strip at the top end of River St is also unnecessary. It will create an issue when a car is turning right onto Lower Portrush Rd, which will hold up the cars behind who are intending to to turn left. The current arrangement allows cars to turn left while a car (or two) is waiting to turn right on to Lower Portrush Rd.
- The island at River St/Lower Portrush is a sensible inclusion for pedestrian safety, as long as this is not landscaped with trees/shrubs which impede visibility of oncoming traffic. Do not support engineered slow points along River St. as significant volume of parked cars along River St adjacent new medium density housing already creates multiple slow points without needing expensive new infrastructure.

## General comments in support

- Agree.
- All good.
- All the traffic management proposals look appeasing and will reduce /slow down traffic.
- Appropriate as it reduces speeds on the majority of traffic entering the general area as well as lowering speeds on River Street itself.
- ▶ Changes are appropriate.
- Definitely approve of this as River Street is a major rat running thoroughfare for people who

- don't even live in marden or royston Park.
- Definitely need the angled slow points along this road, as a high traffic thoroughfare. I think a regular speed camera along this road would definitely help. River Street definitely used as a shortcut for people NOT living in the area.
- Excellent response to ongoing concerns about safety due to speeding 'ratrunning' vehicles. The angled slow points will slow traffic.
- **Excellent.**
- Fully approve of any measure to reduce rat running on First Ave and other Avenues running south from Battams Road. Cars enter from Portrush to avoid traffic lights at Payneham Rd corner and then speed down the Avenues to Stephen Tce. Noise, pollution, dangerous speeds are all inappropriate for residential streets.
- Fully support this work. Angled slow points are better than elevated wombat crossing-type slow points as many vehicles dont even slow down for them.
- Generally excellent.
- Good for residents probably.
- Good.
- Great well over due.
- Great idea.
- ▶ Happy for cars to be slowed down.
- ▶ Happy for the angles concrete kerbs.
- Happy with proposed traffic island introduction to reduce traffic speed.

- Happy with River Street.
- Happy with that.
- Happy with this as it will slow down traffic, without causing major inconvenience to residents.
- I agree with council proposal.
- I agree with slow points.
- I agree with the proposed changes.
- I am absolutely in favour of this traffic management proposal. Most of the traffic using River Street isn't local and speed has been an ongoing concern.
- I am not opposed to the angled slow points for River Street.
- I am supportive as this is so busy with cars coming from suburbs further out noticeably so in peak hour.
- I am urging that these proposals are adopted in full, and that construction begins as soon as possible.
- I fully support every effort to prevent through traffic and rat running and to return the area to being residential and not a traffic short cut. The area will be safer, more of a community and a place of pride. Currently its unsafe, traffic filled and lacks a focus on those who reside there. I thank the council for these current proposals.
- I fully support the councils plan as River Street Marden is nothing but a short cut for non residents to assess Lower Portrush Road.
- I fully support this.

- I like the idea of the slow points and the median at the Ascot Ave intersection.
- I support proposal.
- I support the angled slow points on River Street. Please provide a safe traffic management solution to the current practice of cars having to protrude into River Street when exiting Arabella Court due to oncoming traffic impediments in both directions as cars can currently park across driveways.
- I support the proposal for River Street to improve traffic management.
- I support: 1) the two "Angled slow points" as they will deter through-traffic rat-running, increase and improve the landscape garden space.
- I think it's necessary.
- I think these slow points would be beneficial for this street.
- I think this is a good idea as it will slow traffic flow on the smaller street without affecting too much traffic negatively.
- I was not happy with your previous proposal to close River Street and Beasley Street exits to Lower Portrush Road. But this proposal looks much better.
- I'm all for your proposal to build two angled slow points/ single lane for vehicles on River Street. I live on the corner of River St and Broad St. Vehicles come off Lower Port Rush road to head South towards the city/ CBD in huge numbers at peak time am. We all know it as Rat Running.

- The vice versa in pm peak time also. I'm sick of it. It gets worst everyday and will continue to get worst. The implementation of slowing the traffic down is of great importance. Vehicles fly down River street at that time of the morning in huge numbers and the same again heading North in the afternoon. I'm all for it.
- I'm happy with the plan. Soooo relieved that Beasley st won't be closed I'm moving back home to Marden late Sept and I'm happy with the proposed traffic management solutions.
- In favour of it.
- Looks good with two slow points.
- Looks great! With the quantity of traffic that uses River Street, I think the angled slow points will serve well for the purpose.
- No comments on the proposal.
- No issue.
- No issues.
- No problem.
- Nothing in particular other than I understand all traffic management plans work together to produce the result.
- OK.
- One angled slow point would suffice in River St to slow down and deter traffic between Broad St and Tippett Ave.
- Pedestrian island at 3A is sensible. Angled slow points are ok.
- Positive.

- Proposed angled slow points landscaped with single lane look perfect!
- River St option looks good.
- Seems reasonable.
- Slow points are a great idea to reduce traffic speeds and encourage more pedestrian and cycling friendly neighbourhoods. In favour of the changes.
- ▶ Slow points in River Street are supported.
- Strongly support all the changes here to lower traffic speeds, discourage through traffic, and make it safer to cycle.
- Support changes.
- Support the changes.
- Support.
- Supportive.
- That looks good will slow traffic but still make it possible to enter and leave our suburb.
- ▶ The amendments look good.
- The angled slow points are good. I can still envisage speeding off of and to Port Rush and between the slow points still.
- The chicanes are a good idea. River Street was busy before most of the current residents arrived. If you don't like planes, don't buy a house next to an airport.
- ▶ The proposal for River Street looks reasonable.
- The traffic management proposal is a sensible and cost efficient way of managing the issues of "rat running", speeding, and unnecessary use of

- local roads other than for local access.
- This looks good, and it should reduce the number of cars coming through our area.
- To Council. I think this is fantastic solution & totally agree with the proposal. I have downloaded the plans showing every street, and you have come up with a wonderful proposal to keep our street safe & it looks very welcoming. All these installations should slow all the people who do over 50, especially in River Street & Beasley Streets. People also do speed along Broad Street & Battams Road, especially near the retail stores on Battams Road. I am hoping & it should deter Non-resident cars from using River & Beasley Street as a shortcut from Lower Portrush Rd & Stephens Terrace & vice versa. Thankyou so much for listening to our concerns in addressing all of these safety issues. Unfortunately I cannot attend the info night, as I have had a stroke.
- Very good.
- Very supportive of the traffic management proposal for River Street. River Street is one of the main entry points of those cutting through from Lower Portrush Road to Battams Road and the surrounding areas. This access point is one of the root causes of significant traffic volumes in the area.
- Very sympathetic design and minimal disruption to residents. Looks great. Makes my family feel safer. Can't wait until construction is completed.
- Yes.
- I feel this would help with avoiding rat running

without overly inconveniencing residents.

#### Inconvenience

- Absolute madness, you have blocked all Right Turns onto Battams Rd. and have/will severely disrupted how locals can access there properties. This will impact any semi trailers and heavy trucks that need to deliver goods into building sites, etc. There seems to be no proper thought put into this traffic control remodeling. You will destroy our neighborhood area and probably devalue housing properties as well if you go persist in going down this rout. This proposal was brought up last year and was not received well from all I spoke to, so unsure why you are persisting with this current proposal. Unfortunately, Rat Runners and speedsters are always going to be an issue, but locals should not be impacted by road blockages to solve this problem, there are other ways. No person driving a car or any other means of transport can say they never Rat Run, we all do it to some degree. I live in Seventh Avenue and I would no longer be able to access River Street or exit River Street from Battams Road to Portrush road impacting myself and many other residents. The only way I can get to Portrush road is to go down Addison Ave to Broad street to river street to Lower Portrush Rd assuming you don't block that off as well at a later date as once proposed.
- I believe stongly that the proposal will do more harm than good to the residents and

neighbourhood. River Street is an important access road for residents in the area and restricting access will cause many rate payers grief in being able to access Lower Portrush Rd easily.

- I often use this street and believe that the problem is relatively minor. The proposal is overkill and would make things difficult for delivery trucks and other larger vehicles that use this street.
- I think these slow points/single lanes will actually cause MORE congestion and more disturbance as a result of cars banked up waiting to pass through.
- It appears that the 'angled slow point' is proposed to be placed in front of my house, we are very unhappy about that with prospect of traffic slowing, braking and accelerating.
- It is appalling, I use this road a lot and will be delayed frequently. I rarely see pedestrians here.
- No don't do it because it will be extremely inconvenient especially for my elderly grandfather who often needs an ambulance and it will be hard for the ambulance to come through.
- Please don't spend our council rates on making our lives harder.
- River Street is the optimal access to my home in Tenth Ave when coming from Ascot Avenue-Lower Portrush Rd (travelling SE). The two angled single-lane slow points in River St will be a little frustrating but unlikely to delay me much as I rarely experience vehicles travelling towards

me when I use River St.

- Terrible plan. Will cause more pain for locals in these streets than the couple of hours of weekday traffic it is trying to fix. We are minutes to the city so should expect cars to cut through.
- The I-lane slow points won't be practical for residents trying to get to work at peak times.
- The angled slow point on River Street, Marden is a terrible idea. This is a medium density area there are a few recently developed housing complexes (e.g. Alexander Lane, Arabella Court, Mitchell Lane) with groups of townhouses and apartment blocks. Setting up the angled slow point on River Street does nothing but to penalise the residents in these complexes who heavily rely on Arabella Court to get in and out of the complexes (due to the other sides of complexes being surrounded by linear park) which will be sitting within the proposed angled slow point zone.
- The proposal for narrow points on River Street will create a bottleneck and create further issues for resident parking. Drivers will continue to use the street to access Lower Portrush Rd/Ascot Ave and the proposed slow points will cause driver frustration and potential accidents through the reliance on courtesy and each person potentially trying to be first through each point, thus creating problems rather than solutions.
- The proposed changes will cause large traffic delays and almost completely block me from leaving my house during peak hours. It will also reduce parking which we already do not have

enough of.

- This proposed obstacle course will antagonise most local residents.
- This will not stop or reduce the traffic flow from Payneham road, but will create restructions for people who live here.
- We support reduced traffic on River Street, but the current proposal makes life harder for the residents living in the development west of River Street. The highest concentration of residents live here - but it is difficult to exit onto River Street. Current plan doesn't address this.
- What you are proposing will only congest the street even more. The real issue is not being dealt with, which is the intersection at Payneham and Portrush Road. The angled slow points and median strips will not stop people using the street as a short cut because it is still the faster option. All you're doing is making it even more difficult for the residents of Marden and Royston Park, and negatively impacting the beauty of these two suburbs.
- Why are you restricting access to River St from Seventh Avenue? I appreciate without blocking off Seventh from River there may be greater traffic volume to Seventh. Is there another solution? As a resident of Seventh I would either have to detour to Ninth or to Sixth to be able to access River St if I wish to go to the Walkerville shopping centre. I think you are creating bottle necks for residents.
- The angled slow points appear to be addressing a problem I have not observed. The road is already narrow with parked cars on either side,

and in my experience traffic almost always moves consistently along this road within the speed limit. The slow points are likely to cause undue annoyance to drivers and increased traffic noise for neighbouring properties as vehicles slow down and speed up. The changes on Battams Road will likely reduce the level of non-local traffic along here anyway, making the slow points a redundant feature.

## Trees and landscaping

The landscaping choice for the median strip needs to be very well considered. Tall plants pose a traffic hazard - particularly for traffic on/off a main arterial route like port rush road. For example, the landscaping in St Peter's on St Peter's street is too high, and blocks a clear view into the roundabout. The choice should also be aesthetically pleasing and add greenery - the dry grasses on St Peter's street looks untidy and does not fit the character. The plants should require minimal to no maintenance and expensive watering to ensure that council rates are used efficiently.

## **Parking**

- Agree with Lwr Portrush to the bend median strip proposal, but a lot of residents park in the western part of river street, and it appears as if at least several car parks will become unavailable. Not so bad during the day, but later in the evening most of the street parks are used.
- ▶ Big no to the slow downs. The slow downs will

- reduce car parking.
- Painted medium strip is good. Pedestrian island at 3A is sensible. Don't agree with taking away parking spaces.
- Nemoving further street parking from River St will exacerbate the congestion that already exists overnight there isn't enough on-street parking for the number of residences at the moment and more properties are currently being constructed on the street. Four spaces might not seem like much but it is when we already don't have enough. Removing ALL the street parking at the eastern end of the street will make parking for the soccer/market/sporting events at the MARS complex push back into the residential areas creating more congestion as well. Leave at least one side of the street with parking.
- Too many car parks lost lots of residents park in the street overnight.
- Vour proposal to place angled slow points on River Street is not feasible, or well thought out. You have allowed high density living adjacent this area without sufficient car parking. To install the angled slow points removes further carparks on River Street, where many carparks are already utilised by Quatro development residents. The existing built out landscaped areas on River Street have little effect except to reduce carparks and has no effect on slowing traffic. They already take up space and therefore should possibly transformed into the angled slow points. Your existing proposal for River Street cannot go ahead without further

- consideration. It doesn't take into account the Broad and River Streets intersection or lack of parking spaces on or adjacent River Street.
- Don't agree with removing parking spaces, 40km speed limit would improve problem.
- It will also restrict parking availability. River St is adjacent to this development, which is lacking visitor parking already, and visitors often need to utilise River St for parking
- Losing 4 parking spaces will be problematic as most houses on river street have only one car space and two cars.
- On-street parking is part of the streetscape, rather than driveways. I reject the installation of traffic calming infrastructure in the street space created by the absence of driveways. The reduction in parking spaces will put further pressure on the already short supply.
- The removal of parking Infront of our house puts the safety of my three children, plus the 3 children who live in the 2 houses opposite us at huge risk. We would need to park our cars further away from our houses and need to cross the road with our children during peak times, cars do not give way on our street.
- Will they [slow points] also result in loss of street parking both sides, which is already over crowded?
- You may have done the modeling already but a lot of cars use that road so my only thought is will there be a build up of traffic if it goes to one lane and only one car can go past at a time? also the parks in front of my house are always full

so if some are removed it will be even harder for a visitor to find a park. was speed humps considered instead to slow the traffic but still keep two lanes.

## Safety

- As per our letter delivered to Council today, the proposed works will cause serious safety issues for my young family. There are lots of options that don't involve massive disruptions to peoples lives, daily stress and inefficient costs for the public purse.
- I really like the idea of slowing traffic on River st as a lot of people speed along there so I'm always thinking about my young son walking out there.
- Id be more than happy to meet with a representative at this are of concern to ensure all danger points are considered. It would only require yellow lines in a couple of areas probably excluding spaces for three cars (see note below).
- Interesting that you believe forcing people to drive onto the wrong side of the road into oncoming traffic to navigate around a garden and share a single lane section with people travelling the other direction is safer that a two lane straight road with clear visibility. It has not seemed safer to me wherever I have driven in those situations in other suburbs. Build outs like those proposed for Addison Ave would be a better option than one lane angled slow points.
- It seems a reasonable compromise. It will cause accidents. There are hundreds of cars in the new

- development of river st. Please don't plant trees that block views of oncoming cars as has been done in 9th Ave.
- ▶ The painted lines or landscaped Islands proposed in the beginning of River Street will not be sufficient to control speeding motorists & possibly not even the proposed 40 KPH speed limit. I have lived on the corner of River St & Broad St for 22 years and had many many near misses crossing the road to the park entrance and the traffic speed is increasing I believe. The traffic travelling on River St is unseen until it appears at speed making pedestrians run (if possible) or reverse back to the kerb after stepping off to avoid being hit. There may be no records of incidents but it will happen one day, as to understand this, try visiting this corner and see for yourself on any day, particularly peak hour each day and weekends.
- We strongly reject the proposed single point outside our house. It will not reduce the traffic during peak hour. The traffic attempts to avoid the intersection of Payneham and Portrush road. Better signalling with more green arrows would help this. Making it and surrounding streets resident only streets would be beneficial and having a police blitz to ensure this occurs. It also would make unloading the car unsafe as we either have to leave the children in the car and walk back to our house to unload or leave the children in the house. Both of which are unsafe for children aged 7,481. Any solution for the traffic should not negatively impact residents. After all once the traffic is diverted, the residents are left with the traffic management. Once

the traffic no longer wants to cut through River St, we will be left with the slow point affecting our house forever, long after the traffic has gone. One of our daughters is on NDIS and the safety of her having more cars accelerating and decelerating outside our house is a safety issue. We agree the traffic needs to stop on River Street, the cars speed down there and peak hour we can be stuck trying to reverse out our driveway as it is for ages as both lanes need to be clear and no-one gives way to us reversing out our driveway. Putting a single lane point is not the answer. If something happens to our children the media would be very interested to know the feelings and concerns of the residents from the public consultation.

#### Scope

- I think the planned traffic management additions for Broad st are adequate in slowing down traffic. However, I think this could be vastly improved by the addition of a timed no right turn sign placed on Lower Portrush road (ie No right hand turn from 7am to 9am) and the resulting fine issuance would then become the role of SAPOL.
- The Traffic Management and Road Safety Committee recommended a investigation into No Right Turns from Lower Portrush Rd between 7am - 9am The ran runners come off Lower Portrush Rd to river st to avoid waiting at the intersection of Payneham and Portrush.
- Turning in to River Street from Lower Portrush needs to be closed to all traffic- Residents only.

Why is there only a plan for the area between lower portrush and battams rd - when the issue is between lower portrush and stephen terrace it seem we will be significant impacted compared to what is likely for the rest of the areas in future stages.

## Speed limit

- ▶ 40kph.
- Was consideration given to reducing the speed limit around the angled slow points to 40 kmph so that vehicles have a chance to slow from 50 kph or 60 kph on Lower Portrush Rd.
- Introduce a 40km speed limit or speed humps instead if speed is an issue.
- I did say in the previous consultation that IF speeding is a problem the placement of a speed camera in River street at random times would soon fix it.
- Please add a 40km zone.
- Speed is also a major issue, with cars using Battams (Sixth to Second) as a "drag strip", and River to Sixth with no regard for pedestrians and early morning school goers.
- This area of road has no front facing housing, therefore no need for parking. The implementation of this proposed traffic management would have little to no impact on local residents, although I would suggest a 40 kph speed limit would assist with calming traffic.
- Why not simply reduce the speed limit to 40 kph, as has been done successfully in nearby suburbs?

You only need to have a 40 km per hour speed limit to reduce speed not put in structures which take away parking.

#### Traffic relocation

- Don't think it's the answer. It's just going to divert the traffic to Broad Street and Addison Avenue.
- I am 100% AGAINST the current amendments, I believe the changes will have lazy drivers therefore more traffic come down Broad St instead of dodging the wombat crossings on Battams Road.
- Increased use of two streets not listed for change. The atreets appear highly likely to become (diversion) thoroughfares. Blanden and Dix are family-home, narrow, routinely heavily carparked streets. We already observe accelerating and fast traffic in Blanden, that place my grandchildren and neighbours children at risk. The plan must be altered to ensure maximum child protection, with effective blocks to fast moving or Battams Rd diverted drivers: you must dissuade drivers from using Blanden and Dix as early exits from the (newly to be) slowed-progress Battams Rd. Please rethink the plan.
- ▶ This is good for River Street but I think this will just push all traffic up Addison Ave.
- Too many blockages on Battams Road. Need to slow traffic on Beasley st. Proposal is just pushing everything down Addison or 2nd Avenue.

- While I appreciate the attention the area is receiving to slow and reduce traffic, my biggest concern is that the proposed plan will result in more traffic flowing down Sixth Avenue (along with the buses). Accordingly. I believe additional steps should be taken to slow traffic down Sixth Avenue.
- With River Street, Beasely Street and Addison Avenue having built out landscape obstacles, it is obvious that Grivell Road will be the only choice for motorists turning what is now a relatively quiet street to a busy street. Why make Grivell road obstacle free. And why isn't there a box for Grivell Road!!!!

## Unnecessary

- A waste of time and money.
- Angle slow points ok but why are they even needed? Pedestrian Island on the corner of Lower Portrush Road. Is a great idea as it is difficult to cross here.
- I disagree and I think what you have planned is over kill when a cheaper alternative such as a reduced speed limit would initial suffice.
- I do not agree with this, having lived in the new development on River street there is no issue with the current traffic conditions.
- I have not faced any issues in the traffic around River Street, except for once in a while you slow down or stop to give way for oncoming traffic due to cars parked on both sides of the street.
- I recommend AGAINST all aspects of this

proposal. A review of the Road Crash 2018-2022 dataset provided by the SA State Government shows that only one single accident has been recorded in a 5-year period, and that was actually at the intersection of River St and Lower Portrush Rd. No accidents have been recorded for the entire length of River St from Lower Portrush Road to Broad Street. disproving any need for the proposed painted and landscaped median (#3) which will remove 38 parking spaces and deliver no evident value. For the remainder of River Street (Broad Street to Battams Rd), there is again only a single recorded accident that has occurred in this road section within the past 5 years, and it has occurred at the intersection of Battams Rd and River St. There are already traffic calming measures in place with the painted and landscaped median so this appears to be a low speed accident at a T-intersection so the proposed slow points deliver no clear value. Again, I recommend AGAINST the proposal to install two slow points (#1 and #2) in this street as there is no evidence to indicate risk.

- I use River St regularly and would not want to see any changes. I see no problem with traffic density or flow.
- I use River Street most days and there has NEVER been a problem with rat runners! Massive and expensive overkill to solve a very minor problem. This comment applies to all these traffic management proposals.
- Im okay with the river street, I didn't think it was as bigger problem as some other areas.

- Leave it alone, it flows well as it is.
- No comment on any specific street but see my opinion below. If you have a no right turn on River and a No right turn between 6am-9am on Beasley and have your own cameras or ask SAPOL to have a police presence or even spend the money contributing to a redlight style camera to police this ongoing. Could this be a potential revenue raiser for the council?! As I previously stated. When you make changes like this that don't solve an issue they just create new problems elsewhere. If the main issue is people coming from Lower Portrush Road entering River and Beasley then surely a better option is to restrict this first as a trial. As this is where the majority of traffic comes from. There's numerous ways you can do this that would be minimal cost, compared to what you are proposing. It is my belief your plan will not stop the people who already use this route for their commute but will make them use my road. So if you are going to do this then can I ask you also put slow points on Blanden Ave to deter traffic on my street as well.
- Not Necessary why make changes to a street when Not necessary &. It's a Narrow Rd.
- River Street is an access road to Marden, Royston Park and Saint Peters. It along with Beasley Street are the only points for access. River Street is critical for residence wishing to access Lower Portrush Road. The number of cars using River Street has increased with the redevelopments between River Street and the River Torrens, this is to be expected. The occurrence of rat running begins with

- the morning school drop off to East Adelaide Primary School. No data was provided about the school enrolment and the number of vehicles accessing the area for school drop off. The same situation occurs in the afternoons. During the day there is moderate use of River Street and little or no need for traffic calming. I think the overall plan is an over-reaction to the complaints of a few residents. I live at the Battams Road end of River Street in a group of townhouses with one shared driveway. As a cyclist, I think the need for a cycle infrastructure is misguided. There are relatively few cyclists using River Street, the majority join the linear park cycleway at the river end of Battams Road. This allows them to cross Lower Portrush Road safely.
- The highest concentration of residents in the area live west of River Street. Are you solving a problem for them - or others? By blocking RH turns from Battams to River street, you will already reduce traffic dramatically. Are the slow points necessary? Will only make it harder for more residents.
- The proposed changes aren't as high a priority for this section as it's much easier to ride along the Torrens linear path to avoid traffic in this section.
- ▶ Totally unnecessary. I travel down River St. to and from Lower Portrush Rd. several times every day and do not believe there is any need for increased traffic control along this stretch of road. In my experience traffic travels within the speed limit, in fact most cars travel at below the nominated speed limit of 50KPH. While non residents of the area do use this road and

Beasley St. to take short cuts through the suburbs to avoid going through the lights at the intersection of Lwr. Portrush Rd. and Payneham Rd. this is only for a short time in the morning and evenings and I do not believe this constitutes a traffic hazard. Also, there is no proof that these types of installations will deter these people.

- Waste of time, effort and tax payers money.
- Works not necessary.
- Would rather no slow points.

## **PHONE COMMENTS**

The result of the project will be more traffic in Addison Avenue. River Street residents will be forced to take different longer route and the plan will inconvenience most areas with higher resident density in River Street. I am supportive of the wombat crossing and informal pedestrian points. However, not happy with angled slow points in River Street.

## **BROAD STREET**

## **SURVEY COMMENTS**

Presented by generalised topics/categories in alphabetical order

#### Bus access

- Broad Street is narrow and traffic already slow due to cars potentially parked on either side. Concern re difficulty for buses trying to negotiate proposed calming devices as they transit to and from Portrush Road.
- This will deeply affect the buses turning into these streets.

## Congestion and access

Absolute madness, you have blocked all Right Turns onto Battams Rd. and have/will severely disrupted how locals can access there properties. This will impact any semi trailers and heavy trucks that need to deliver goods into building sites, etc. There seems to be no proper thought put into this traffic control remodeling. You will destroy our neighborhood area and probably devalue housing properties as well if you go persist in going down this rout. This proposal was brought up last year and was not received well from all I spoke to, so unsure why you are persisting with this current proposal. Unfortunately, Rat Runners and speedsters are always going to be an issue, but locals should not be impacted by road blockages to solve this problem, there are other ways. No person driving a car or any other means of transport

- can say they never Rat Run, we all do it to some degree.
- The build out seems excessive and would be a problem for bikes to get past when other traffic is also around.

# Design alternatives

- Also the IA Pedestrian Island in Broad St will NOT stop speeding vehicles, it requires a one Iane Angled Slow Point as will River St eventually. These will not interfere the Buses that travel around to the toilets on Portrush Rd as River St has never been Gazetted for Buses. They correct route is to exit via Beasely St as buses leave for Paradise or arrive via this St with NO slow points. I have no other comments to other items below as I believe it is fantastic after all the years of study & effort spent, Council should proceed ASAP with it and hopefully introduce the 40 KPH speed limit firstly being a quick low cost item which may shed some early light on motorists attitude to the overall project. Congratulations to those responsible, well done!!
- No' to the proposed changes. Explanation: In my opinion, based on the 25 yrs of experiencing traffic, Broad St. should rather be marked with The LOCAL TRAFFIC ONLY sign, encompassing the whole street from River St up to the end of Broad Str meeting Payneham Rd (at the T-janction). Such a solution is a clear sign for users/drivers that Broad St. is not intended for the through traffic, especially along the section of it from Dix Ave to Payneham Rd. Also, only residents and their visitors should be allowed

- parking on Broad St., therefore No parking or Resident parking only or Local parking only signs would resolve the present traffic nonsense, namely the visibility (when entering the street from driveways of residents' houses) will be restored and comfortable way out via Broad St. to Payneham, Pollock Ave and other streets will not be obstructed. Till now not residents' cars are parked side by side on both sides of the street, so traffic on it (towards Payneham Rd in particular) is almost impossible. Please note that the exit and access to Broad St. via Pollock Ave is the only convenient and possible one for the residents of this section of Broad St (street nrs of 5,7,9,11,13,15, and the responding even ones).
- Better to use speed humps and not reduce the number of parking spaces.
- Broad Street median should be a wombat or zebra crossing for pedestrian priority. Buildouts should include WSUD.
- Broad Street should be closed to traffic at Pollock Avenue in place of the current pinch point proposed for Pollock Avenue.
- I disagree and I think what you have planned is over kill when a cheaper alternative such as a reduced speed limit would initial suffice.
- I think that the current plan as it stands will encourage rat running cars to use the less built up roads such as Broad St rather than Battams Rd once completed. Less cost would be involved to install a timed no right hand turn sign on lower port rust rd as stated above.
- It is is over kill I hope it doesn't happen, more roundabouts would be better.

- like the slow point not so much the islands (see note below re 'side friction').
- Make a Speed Hump instead of Informal Pedestrian Crossing and Landscaped Buildout and the two Angled Slow Points.
- Not sure painted median can help with traffic management - those ignore speed limit will not care about a painted median. Again, speed bumps/wombat crossings perhaps?
- One of our investment properties is located on Broad Street. Our tenants constantly advise us of the heavy traffic flow that spills into & off Pollock Ave, hence the preference to make Pollock Ave / Broad St intersection a no through road.
- Pollock Ave access from Broad Street Closed. Battams Road only entry re fire trucks, ambulance, garbage trucks, etc.
- Would be better to have a narrow central strip at the River St end of Broad St to slow down vehicles turning from River Street.
- Would prefer landscaped median.

#### Effectiveness

Disapprove of the buildout landscape will not reduce speed prior.. buses will go over buildout tight driving through. More important to spend money removing trees where roots are affecting.hpuse and footpaths...branches keep dropping off risk due to near missing residents and properties. Suggest using money towards cutting back pruning and planting new trees.

- How could the build outs in Broad Street possibly slow down anyone who wants to speed. Just more future maintenance costs for Council (read ratepayers).
- Painted median strip will not slow or deter traffic unless it is policed.

#### General

- A less drastic measure seems to be taken here, however Broad street is also part of the problem. Will be interesting to see if these deterrents are effective.
- Not sure that these will make much difference.
- Not sure.
- The traffic management proposal for Broad St will have little to no impact on through-traffic rat-running volume - it will only assist with pedestrian crossing of the road.
- Will the 'build out' be maintain 2-lanes? Will they also result in loss of street parking on both sides.

## General comments against

- I do not agree with the proposal.
- No change.
- No comment. But generally object to changes.
- No specific comment other than general comment strenuously oppose these measuresd.
- No strong opinion, beyond general concerns regarding the plan in total.

Not in favour.

## General comments in support

- A great way to slow traffic.
- A pedestrian crossing across Broad Street to access the Willow Bend reserve seems appropriate.
- Acceptable.
- Agree.
- All the traffic management proposals look appeasing and will reduce /slow down traffic.
- Appropriate as it supports the speed restrictions on River Street by discouraging rat runners from diverting to Addison Avenue and Beasley Street.
- Approve of the proposal.
- Broad Street is a long street. Mostly you are pushing traffic onto it. That's a great idea considering how narrow Broad Street is. Didn't you notice Broad Street is not Broad?
- Changes are acceptable.
- Changes are appropriate.
- **Excellent.**
- Fully support these recommendations.
- Good.
- ▶ Great.
- Happy for it to go ahead.
- Happy for slow points.
- Happy with Broad Street.

- Happy with it. Don't need anything (as proposed) from Beasley up to Payneham Rd.
- Have no issues with most of Broad St, Happy with build out heading East of Broad St.
- I agree with council proposal.
- I agree with slow points.
- I agree with the proposed changes
- I am in SUPPORT of the proposal for #IA which provides a two-stage crossing point to the local park. It is reasonable to assume that there are more pedestrians at this location in the street and therefore some appropriate traffic calming is reasonable.
- I am supportive.
- I am urging that these proposals are adopted in full, and that construction begins as soon as possible.
- I fully support this.
- I have no objection to them.
- I have no specific objection to this proposal.
- I live on Broad St. The painted median strip may prevent cars from cutting the corner when turning right from Broad St into Addison Ave.
- I support proposal.
- I support the proposal for Broad Street to improve traffic management.
- I support the slow points.
- I think the island is a good idea.
- I think this is a good idea as it will slow traffic

- flow on the smaller street without affecting too much traffic negatively.
- I totally agree with the Councils proposal.
- In agreement with this proposal.
- In favour of it.
- It's OK. If the bus can traverse a build out landscape we should be alright with our caravan.
- Like this option particularly at the Lower Portrush Road end.
- Looks great.
- Looks OK to me.
- Looks ok.
- No issue with proposal.
- No issue.
- No issues looks good.
- No issues.
- No problem.
- Nothing in particular other than I understand all traffic management plans work together to produce the result.
- OK.
- Positive.
- Proposal for Broad street is supported.
- Proposed buildouts look really good!
- Reasonable.
- Seems reasonable.
- Support changes.

- Support the changes.
- Support this.
- **Support.**
- The island at Beasley St/Lower Portrush is a sensible inclusion for pedestrian safety, as long as this is not landscaped with trees/shrubs which impede visibility of oncoming traffic.
- These measures are absolutely required to avoid traffic using other local roads, as well as to reduce the through-traffic (rat running) through the Avenues south-west of Battams Road.
- These would be useful additions, as this is a common route when riding through St Peters and would provide more safety when riding along Broad St before turning down one of the avenues.
- Very good.
- Very supportive of the traffic management proposal for Broad Street. Broad Street is another key access point for those cutting through from Portrush Road. The Beasley Street / Broad Street intersection is very dangerous for all users (including pedestrians and cyclists) given the high-volume of traffic. We need to reduce traffic through these areas. Narrowing the road to build slow points would be of significant benefit to reducing traffic, particularly given that the street is already quite narrow. There needs to be less traffic on this street.
- Very well thought out.
- Will add to St appealed along that Street!

Yes.

#### Inconvenience

- Could cause problems for traffic coming off Lower Portrush road.
- I totally oppose to the suggested changes, yes we, do have traffic issues due to cars parked on both sides of the street and only one car can go thru' but that's life! Let us not please do anything to make it worse and slow the traffic more than current.
- No don't do it because it will be extremely inconvenient especially for my elderly grandfather who often needs an ambulance and it will be hard for the ambulance to come through.
- Please don't spend our council rates on making our lives harder.
- This will not stop or reduce the traffic flow from Payneham road, but will create restructions for people who live here.

## Safety

- Strongly support all the changes here to lower traffic speeds, discourage through traffic, and make it safer to cycle.
- This crossing would allow people to be safer and make this street overall better.
- Very sympathetic design and minimal disruption to residents. Makes my family feel safer when walking and driving through our area.

#### Scope

- As stated for River Street (section I), I would like to see similar traffic calming all the way along Broad Street, right up to Payneham Road. Cars come down the top of Broad Street way too quick and need to be slowed. Once again, I would like to see median strips at the Broad Street and Beasley Street intersection combined with a 40 kph speed limit to slow traffic.
- Great being considered to do one half of Broad Street and request to extend those proposals on Broad Street between Beasley street and Payneham road. May be angled slow points needed as traffic from Payneham Rd turning left to Broad Street, taking right turn on Beasley st and left on lower Portrush road. Cars going very fast at times.. Intersection of Beasley st and Broad Street also needed slow points as witnessed close calls lot of times...
- I am startled to see that the Broad St/River St has not been included in this study after many years of advising the massive danger factor that exists on a daily basis!! Traffic travelling down River St at speed, follow the curvature of the road directly into Broad St and are consistently over the centre of the road, in fact some are nearly over to the opposite kerb. Some are doing nearly 70/80 KPH passing Willow Bend and can be doing around 100K KPH passing Addison Rd. We have suggested exactly the same fix as is being proposed for the Broad St/Pollock Ave corner which is a Short Pavement Bar Median Strip to REDUCE VEHICLE TURN SPEEDS!!! This is critical for Broad St!! There

- would be no where the number of vehicles entering Pollock Ave on a daily basis as Broad St.
- None between Beasley and Payneham road. Cars use this section to cut the Payneham/ Portrush road intersection. The cure plan does not reduce traffic or increase safety.
- The proposal is severely lacking for Broad Street. Cars fly down Broad street day and night between Payneham Rd and Beasley St. The proposal has absolutely nothing for Broad Street between Payneham and Beasley which is the main rat running route for people wanting to get to Lower Portrush by avoiding the lights. Plus there is a playground on this section of street, with no fence and a high volume of apartments, children and cars parked along the street obscuring the view of the footpath. I fear it is just a matter of time before someone is hurt. Seems like Battams road has been given the full treatment and Broad street ignored which is a huge mistake.
- Understand restrictions as it is part of the bus route, but the River St end needs some form of concrete median to stop cars turning from River St into Broad St from cutting the corner. They often come around that corner so fast that they are almost completely on the wrong side of the road due to the speed they are turning. Similarly, there needs to be some way to compel cars turning right from Broad St into Addison Ave to stop cutting the corner. In the morning peak times particularly, many cars turn into Addison with 3 or 4 wheels on the right of the centre road line. Someone is going to collect a bus some day.

- Upper Broad Street, is my main concern.
- Where exactly will the buildout be on Broad Street?Thanks.
- Why is there only a plan for the area between lower portrush and battams rd - when the issue is between lower portrush and stephen terrace it seem we will be significant impacted compared to what is likely for the rest of the areas in future stages.
- ▶ BUT, very disappointed with your proposal for Lower Broad St. between River St. and Addison Ave. Zero attention. Lots more needs to be done. This is a perfect opportunity now to address this before it gets worst. Your proposal lacks any attention to address the danger at this T Junction. I should know the dangers crossing that T junction. I live next to it and use the linear park access track twice a day. You need to address this T junction with more respect to the residents, the walkers with their dogs, elderly local residents, cyclists and children. So many cyclists, pedestrians use this T Junction to access the Linear Park. Nothing here slows down the traffic. It's a juggling act and a guessing act when to cross, playing Russian roulette's with vehicles and your life every attempt to cross. It's such a great access entry point to access the beautiful and wonderful Linear park by so many people in Marden but lacks total regard to everyone's personal safety. Vehicles fly around this bend/ Corner especially when turning into Broad St. Seriously, can't we at least come up with a plan at least something, better than nothing, just a logical solution to slow down the vehicles at this T Junction.

## Speed limit

- ▶ 40kph.
- As with River Street, a 40 kph speed limit should be tried first.
- People drive down Broad street very quickly. Please add a 40km zone or speed humps to this street. Drivers should be going 40km per hour in a street like this (not a major road) but don't. At present according to the map found in my mail box there are only 2 additions at the bottom of Broad street and nothing else.
- Do not support engineered slow points with expensive new infrastructure. Introduce a 40km speed limit or speed humps instead if speed is an issue.
- If speeding is a problem in the general area then I suggest "40km/hr" and signing be implemented.
- Overall I would suggest a 40 kph speed limit would assist with calming traffic.

#### Traffic relocation

- Don't think it's the answer. It's just going to divert the traffic to Broad Street and Addison Avenue.
- I believe traffic will use this route as it won't be as inconvenient as the river street width restrictions as they can turn right onto Addison street where there is fewer slow routes.
- I EXPECT a written statement from the

- engineers and traffic management team that's stated as such, we already suffer from all the surrounding businesses who have there staff park in front of our homes from 7am through to 7pm. Then the added traffic on top of that. Hey I have lived here all my life and I expect you yes you the council to respect this. I will make my mission in life if the traffic increases I will look for financial reparations accordingly.
- I think it is inadequate, I thnk the traffic will increase onthe broad st corner turning left onto broad from beasley then going down eother Blanden st or Dix st to the avenues. Cars travel around that corner at speed and will use the corner to continue rat running. Why is pollock ave having angled slow points and not Blanden or Dix.
- It will create more traffic in the street between Addison St and Beasley st.
- Narrow road residents park on both sides. Only allowing right turns on Battams will mean locals will have to use Broad St increase traffic.
- None except there will be increased traffic as below.
- Why is only one part of Broad Street treated. What is traffic change expected heading towards second avenue and Batam's roundabout?

# Unnecessary

- A waste of time and money.
- ▶ Broad St change is not really necessary. Not

- currently a problem with speed.
- Broad St is a narrow street. One already has to give way when two cars travelling in opposite directions are on the road. So many build outs are not necessary as they will reduce parking spaces. Broad St already has many cars parked on both sides and this will only get worse with added residencies.
- Broad street always has cars parked on both sides so it is narrow already. Cannot see the point in having islands and build outs to further narrow the street.
- Broad Street always has cars parked on both sidess so it is already narrow. Cannot see the point in having islands and build outs to further narrow the street.
- Broad Street Is Not even a busy I have lived in this an area for 24 years and I have never seen this street busy !!! So Extremely Not Necessary.
- Broad Street is too narrow to add cutouts. Some days it is difficult to drive along there if cars are parked on the sides and a bus or truck are coming the other way. I have never seen anyone speed along this street.
- Doesn't need it !!!
- Don't think buildouts are needed near Willow Bend Reserve. Not that much foot traffic there. Broad Street is not that wide and has lots of parked cars but not much pedestrian traffic.
- Having a painted median strip and 2 buildouts so close together on such a small and narrow street is too many devices on Broad St. We do not need an informal pedestrian crossing

- here and only one of the devices would suffice to slow down and deter traffic, that being the painted median strip between Addison Ave and River St, especially as the bus service coming from Addison Ave, would need to navigate the proposed, unnecessary buildouts when it turns right from Addison Ave, and this would make maneuvering in a very narrow street very difficult for the bus drivers.
- I can see no reason what so ever to install the proposed restrictions. This stretch of road is used almost exclusively by residents of the area and the W90 bus. Again, a waste of time and ratepayers money.
- I object the traffic management proposal for broad street because it is a street which does not need irrational traffic management. It is not very busy and already has limited issues implementing this will just create one as residents will have less parking spaces.
- I would prefer no changes to the current situation.
- It's good as it is. Several options have existed in my 40 years here. Note is best.
- No comment on any specific street but see my opinion below. If you have a no right turn on River and a No right turn between 6am-9am on Beasley and have your own cameras or ask SAPOL to have a police presence or even spend the money contributing to a redlight style camera to police this ongoing. Could this be a potential revenue raiser for the council?! As I previously stated. When you make changes like this that don't solve an issue they just create new

- problems elsewhere. If the main issue is people coming from Lower Portrush Road entering River and Beasley then surely a better option is to restrict this first as a trial. As this is where the majority of traffic comes from. There's numerous ways you can do this that would be minimal cost, compared to what you are proposing.
- No traffic goes through here so not needed.
- NORTH la I am opposed to the pedestrian island for Broad Street. There seems to be no obvious gain for the inclusion of the landscaped pedestrian island to slow traffic and assist pedestrians on such a short area of the street. Given there is a give way sign at the intersection of Beasley and Broad Streets, and the planned landscaped island for Beasley Street north, all of which would assist slowing traffic before entering the stretch of road earmarked for Traffic Management Stage I plan. Ib I am opposed to the landscaped buildouts to narrow road width of Broad Street to 5.5m. I do not feel this is necessary as the portion of road is short and given there is a give way sign at the intersection of Beasley and Broad Streets, and the planned landscaped island for Beasley Street North, all of which would assist slowing traffic before entering the stretch of road earmarked for Traffic Management Stage I plan. This planned traffic management would also see the reduction of parking for local residence where the buildouts are positioned. Furthermore, this stretch of road is used for the local bus route and could potentially cause delays for both bus and local traffic when trying to negotiate

the proposed Broad Street buildouts. SOUTH I &2 I am opposed to the landscaped one lane angle slow points to reduce vehicle speeds. This planned traffic management would see the reduction of parking for local residence where the angle slow points are positioned and further parking restrictions allowing for vehicle entry and exit to the slow points. This would significantly impact on other surrounding areas of the road, for locals and their families and visitors to park, causing congestion for parked vehicles and those vehicles traversing the slow points.

- Over 20yr resident. This street has never had any fatal accidents. I walk along this street often to linear park and have never seen any problems. Waste of tax payer money to change this thoroughfare.
- Unnecessary.
- We strongly object to the "Buildout landscaped "traffic management device outside our property. It will severely restrict parking on the kerb outside our house and be a hazard for bus moments turning from Addison Ave. It will be unsightly as maintenance declines and not be in harmony with the existing landscape. I suggest it be moved further east to an appropriate location before Beasley St. Please note that I have lived [here] since 2009 and have not noticed speeding traffic at this location and consider the device unnecessary.
- Works not necessary. Dont do it.
- ▶ I recommend AGAINST the proposal for #IB which appears to be an unnecessary location

- for traffic modifications. There is no additional pedestrian safety generated through this proposed narrowing of the road at this location. There are zero recorded accidents in Broad Street between River St and Beasley St within the period of 2018-2022 according to the State Government dataset at https://location.sa.gov.au/viewer/.
- The landscaped buildout is unnecessary. It will just be a nuisance to locals and the bus (W90 and W91) that drive down Broad St.

#### **PHONE COMMENTS**

- I have a business on Broad Street. I do not want a pedestrian crossing in front of my house, I am not interested in losing car parking spaces to improve pedestrian crossings.
- Stormwater drainage is already a problem in Broad Street: water ponds I metre off the gutter already. The buildout will bake it worse. I have visitors coming and they need to park infront of my house. Now people will need walk longer distances, it is not acceptable. I have children visiting me, now they may need to cross the road, you are putting them at risk. I do not want it, I object to it. It is a wrong place to put this device, infront of my house. I strongly object to it. I do not think that the whole scheme is required. I am OK with the painted median in Broad Street, but I do not want any inconvenience of a buildout. Rat runners do not normally turn onto Broad Street, so we do not need this device. We have no issues on our

road. If people turn onto Broad Street, they go down Addison Avenue. I disagree that this device will be needed in the future either. Traffic goes on Beasley and River and I totally disagree with your report and assessment, it is totally incorrect. We demand that the device is left off the project and not installed. We do not believe it is warranted from a traffic management or a cost point of view. Leave it out for now, that is my preference. Review it in the future to see if it actually is needed. Or put it somewhere else in Broad Street, but not infront of our house. I am supportive of a lower speed limit. Similar to Evandale and Maylands, where it is working successfully, there are speed humps which are great. It is a better alternative, as there is no loss of parking. We will be very disappointed if this unsightly unneeded device will be built.

## **BEASLEY STREET**

#### **SURVEY COMMENTS**

Presented by generalised topics/categories in alphabetical order

# Congestion and access

- I) Could a no right hand turn from Portrush Rd onto both River & Beasley Streets be made during weekdays between 0700-1000? They have something like that on Hutt Street. 2) I appreciate the slowing down of traffic ideas on Beasley Street but am worried about the ability to turn the vehicle via the one lane angle and the damage it may incur. 3) Will I be able to safely turn right from Battams Rd onto Beasley Street? It seems tight. 4) Will I still be able to turn Right from Beasley St onto Portrush Rd?
- Absolute madness, you have blocked all Right Turns onto Battams Rd. and have/will severely disrupted how locals can access there properties. This will impact any semi trailers and heavy trucks that need to deliver goods into building sites, etc. There seems to be no proper thought put into this traffic control remodeling. You will destroy our neighborhood area and probably devalue housing properties as well if you go persist in going down this rout. This proposal was brought up last year and was not received well from all I spoke to, so unsure why you are persisting with this current proposal. Unfortunately, Rat Runners and speedsters are always going to be an issue, but locals should not be impacted by road blockages to solve this problem, there are other ways. No person

- driving a car or any other means of transport can say they never Rat Run, we all do it to some degree.
- Do not accept proposal as residents of Beasley Street should have the right to turn right onto Battams road if they wish. Create slow down measures if needed but not denial.
- For F sakes put 2 lanes going out so residents can turn either way, or just move the lights from where they are over to complete a proper functioning intersection.
- I am a resident in Beasley St Marden and would like to make a compliant/objection to the proposed slow points and road closures in my area. I certainly do NOT want any slow point islands in front of my house. Given the feed back on social media and discussion with neighbours, I think most residents are against this proposal and the council should make good on the opinions and concerns of the rate payers. It may be best to look at converting the side streets to a 40km zone as an alternative but these restrictions will NOT in my opinion stop the traffic but only cause further congestion during afternoon peak hour and also limit on street parking and not to mention residents will be driving in circles just to get to and from their homes.
- I am concerned that the Beasley Street proposal will create the same issues as River Street. Remembering that the Lower Portrush Rd end of Beasley Street is also part of an active bus route.
- I object the new traffic management proposal

- for Beasley street because it create unnecessary congestion within the street. Many people always park on the street and it is a busy street and implementing these traffic management proposals will just increase the business making it a struggle. The street is also already very narrower. THIS WILL CREATE A PROBLEM FOR THE RESIDENTS AND EVERYONE. THE TRAFFIC MANAGEMENT MUST NOT GO THROUGH AND I OBJECT IT!!!
- It looks like the median strip will reduce the exit from Beasley Street to a single narrow lane. There is no value to this for slowing people down. They are already going slowly because of the huge spoon drain or the give way sign they have just been through at the Broad St intersection and they are continuing to slow down because Beasley street at that point is a T junction onto a busy road. It is not possible to be speeding or even going too fast for the conditions on this section of the road. The median and road narrowing will mean that anyone who needs to turn left will have to wait until anyone who needs to turn right in front of them has managed it. At present whenever I have been in this situation two or three left turns can be made while I wait. to turn right. I do not do this in peak hour so it would be even harder to do a right turn then. I dread to think how far back the traffic build up will go along Beasley Street at busy times if there is only a single lane exit there. You should be creating a clearly marked double lane left turn and right turn exit there not narrowing the road. Do we really need a "Gateway treatment" when we are concentrating on driving safely and watching the traffic!! BY all means do put in a

pedestrian crossing island far enough back along Beasley St from the corner. IF you go ahead with narrowing the road here it is likely you will have pedestrians needing to cross between backed up cars which will not be safer option at all. Again - the same comment as for River street. How are the proposed angled slow points safer than two lanes for two directions. If build outs are enough to create friction and slow traffic in the other streets why do we need single lane angled slow points with the added complications and risks associated with them here?

- It will make traffic banked up and a lot slower.
- Once again, concern for buses trying to negotiate the narrowed road due to proposed median strip. Vehicles are already forced to slow down at Broad Street intersection due to deep spoon drain and limited vision at intersection.
- Restricted access from Battams Road for residents exiting the suburb to the East - Turn right from Battams Road into Beasley Street should be allowed given the other traffic mitigation you have proposed.
- Right outside my home! Doesn't take into account driveways. Also street is always full of parked cars and this does slow down the traffic into one lane they must take turns passing so no traffic angled slowdown needed! Especially in peak hours.
- The only concern (Broad St and Beasley Street North) is the landscaped island onto Portrush Road - when coming down Portrush Road from Marden - turning left often the traffic is flowing fast, and may present, very difficult to slow

- and enter a narrow street corner needs to be shaved off more on the reserve I think.
- The street will have long traffic delays during peak hour. Please reconsider using speed humps instead.
- It is already currently difficult to turn out of Beasley St on to Lwr. Portrush Rd, as it is not wide enough, therefore, installing a landscaped median strip will actually make it more tight and more difficult to exit on to Lwr Portrush Rd. The council needs to widen the road at this corner so drivers turning right can move over to the right to enable left turning drivers to turn without being required to wait for the cars turning right, otherwise this will create an even larger bottleneck at this corner than there already currently is now. Turning left in to Beasley St from Lwr Portrush Rd is already very difficult at present as there is always many cars behind you, as you are turning, as they have all come through the traffic lights at the large intersection of Payneham Rd and Lwr Portrush Rd, therefore, having even less space to turn left here would be very dangerous, and could create unnecessary rear end collisions. Again, a widening of this road would assist flow and safety in and out of Beasley St.
- The landscaped median strip at the exit of Beasley onto Lwr Portrush makes it increasingly likely that traffic will be backed up as cars trying to turn right onto a busy street will not be able to be passed on the left. for residents trying to get kids to school in our zoned school of Vale park this will be a significant problem.

## Design alternative

- Another busy street but you have to slow down and give way to other cars, as cars parked on both sides of the road. I don't think you need the 2 angled slow points. One would be enough at the Battams Road end No. 2 as you have to slow down for the big dip at Broad Street end. Don't need slow point No. I.
- Beasley Street north median should be a wombat or zebra crossing for pedestrian priority.
- Better to use speed humps and not reduce the number of parking spaces.
- Don't know enough about that area, if a low density area that's fine but if not speed bumps preferred.
- I would encourage investigating whether the treatment may be adjusted to allow vehicles turning right onto Lower Portrush Road a separate lane to avoid blocking left-turning vehicles. This is a significant problem for this road, and drives much more traffic to River Street that would otherwise be more evenly balanced with Beasley Street.
- It is bad enough as it is. Consider banning parking on one side instead.
- Just required one angled slow point in the middle.
- Make Speed Hump instead of Informal Pedestrian Crossing and the two Angled Slow Points.
- One angled slow point, in the centre of Beasley

- St between Broad St and Caleb St would suffice to slow down and deter traffic here.
- Restricting flow is not a good idea but slowing vehicles is a worthy idea. Speed humps work by slowing vehicles rather than completely stopping the flow of vehicles travelling in one of the directions. Do not approve of this method proposed.
- See above comments on angled slow points. Another option is slow points with a hump.
- The proposed informal pedestrian crossing on Beasley St. could be more useful if closer to Broad St., and not to Ascot Ave. Or perheps there should be 2 pedestrian crossings? So far crossing Beasley St walking along Broad St. isn't safe at all.
- These should be landscaped buildout kerb extensions to narrow road width - not one lane angled slow points. Current proposal is too restrictive for residents.
- You only need one angle slow point for the starters down Beasley Street as it is very narrow down this street, as cars are always parked down this street.
- Also many drive along Broad St Beasley do not stop at giveway. Cut back tree then can see sign better.
- I would like to see at least four "Flat top road bumps" along this section, with possible road narrowing.
- I would prefer to see a roundabout at the Beasley Street/Broad Street intersection.

- Prefer speed bumps.
- So if you have already decided you ate going to do this, can I ask you also put slow points on Blanden Ave to deter traffic on my street as well. This is a must!! A better plan would be to have a no right turn on River and a No right turn between 6am-9am on Beasley and have your own cameras or ask SAPOL to have a police presence or even spend the money contributing to a redlight style camera to police this ongoing. Could this be a potential revenue raiser for the council?! Would this cost a similar amount to your plan? Would this solve your problems?? As I previously stated. When you make changes like this that don't solve an issue they just create new problems elsewhere. If the main issue is people coming from Lower Portrush Road entering River and Beasley then surely a better option is to restrict this first as a trial. As this is where the majority of traffic comes from. There's numerous ways you can do this that would be minimal cost, compared to what you are proposing. Happy for you to contact me.
- The angled slow down points are acceptable but the solid landscaping probably only needs to be on the very corner of Lower Portrush Road and not all the way as indicated.

## Effectiveness

- Addition of median strip will do little to decrease volume of traffic - see my note above regarding timed right hand turns from Lower Portrush Rd.
- I understand you ate trying to restrict the traffic

- from coming outside the suburb but your plan has come at a cost for residents themselves. It is my belief your plan will not stop the people from outside the suburb who already use this route for their commute but will make them use other roads instead.
- Not sure how this proposal slows vehicle speeds.
- Waste of time, effort and tax payers Money.
- Narrow road will not stop those trying to cross into Beasley St from Lower Portrush Rd.

#### General

- No strong opinions other than to note turning right from Beasley Street on to Lower Portrush Road is something that I avoid as a motorist. It is almost in the too hard basket as it is.
- Not sure.

## General comments against

- I do not agree with the proposal.
- I would prefer no changes to the current situation.
- No change.
- No specific comment other than general comment strenuously oppose these measures.

## General comments in support

A median with refuge here would be fantastic. If crossing at the pedestrian crossing on Lwr

- Portrush road, it's often hard to cross Beasley safely with cars coming from both directions. This would mitigate that risk.
- A pedestrian island on the corner of Beasley and Lower Portrush Road is sensible (same as between River St and Portrush Road).
- Absolutely required (if not more!) to stop or reduce the rat run traffic from 2 main roads -Payneham & Lower Portrush.
- Agree.
- All the traffic management proposals look appeasing and will reduce /slow down traffic.
- Appropriate.
- Approve of the proposal.
- Beasley St median strips when entering Portrush Rd seem appropriate and define lanes.
- Changes are appropriate.
- Excellent response to ongoing concerns about safety due to speeding 'ratrunning' vehicles. The angled slow points will slow traffic.
- Excellent.
- Fully support these recommendations.
- Fully support.
- Good
- Good news for Beasley residents. All supportive.
- Good.
- Great.
- Happy about slow points.

- Happy for it to go ahead.
- Happy for the angled kerbs to be installed.
- I agree with slow points.
- I agree with the proposed changes.
- I also agree with the angled slow point landscape as River St.
- I am in favour of this proposal.
- I am in SUPPORT of this proposal. I note there is already a painted median and raised central road lumps to support the exit from Lower Portrush Rd into Beasley St, but the additional pedestrian crossing opportunities are useful given the proximity to Marden Shopping Centre further up the road. The traffic accident data indicates a number of right-angle accidents as vehicles exit Lower Portrush Rd from the turning lane. It is probable this proposal is unlikely to reduce the number of right-hand turn accidents, and is instead delivering its primary value in the form of a two-stage pedestrian crossing some distance from the intersection.
- I am not opposed to the median on Beasley Street. I would suggest a 40 kph speed limit would assist with calming traffic.
- I am supportive.
- I am totally in Favour of all of NPSP's proposals for Beasley Street. I am urging that these proposals are adopted in full, and that construction begins as soon as possible. The traffic situation is unbearable for residents of Beasley during peak traffic periods. During other times it is nothing more than a racetrack.

- I like this.
- I support both the pinch-points and the median strip garden bed.
- I support proposal.
- I support the angled slow points.
- I support the proposal for Beasley Street to improve traffic management.
- I'm all for it.
- I'm sure this one will also help. There is already a substantial dip where Beasley Street joins Broad Street, which slows locals [as they are aware of it] and has the potential to cause damage to any vehicles speeding through there that aren't aware of it [fine with me!]
- In favour but not sure about the placement of the angled slow points.
- It will make it more difficult for us to exit our suburb but worth it for the decrease in traffic and noise. Support this change.
- It's OK.
- It's problematic, as one element, but may assist slow driving standards.
- Let's get it started.
- Looking foreward to less fast moving traffic at peak times.
- Looks good like the slow points.
- Looks great & should slow traffic down.
- Looks OK to me.
- Most definitely agree with council proposal.

- No issue.
- No issues.
- Nothing in particular other than I understand all traffic management plans work together to produce the result.
- Ok with the slowing here.
- OK.
- Positive/Safer.
- Proposal for Beasley Street is supported.
- Proposed angled slow points look efficient!
- Reasonable, 3 might be more affective.
- Residents should be well pleased, resulting in the reduction of constant traffic along their street, which will provide a more safer environment.
- Same comment as river street. I think one way passages may be a bit too restricting but devices are definitely still needed.
- Similar to River st angled slow points and speed humps.
- Sooooo happy the Lower Portrush road won't be blocked.
- Strongly support all the changes here to lower traffic speeds, discourage through traffic, and make it safer to cycle.
- Support changes.
- Support.
- These measures are absolutely required to avoid traffic using other local roads, as well as to reduce the through-traffic (rat running) through

- the Avenues south-west of Battams Road.
- They should produce the amount of traffic coming through our area, so I fully support this.
- This is okay.
- This proposal looks to be effective in not only causing a large slowdown of vehicles but also should cut down a lot of the "rat racers".
- This would be beneficial for this street.
- Use to live on that St so slowing down traffic would be a good thing!
- Very good.
- Very supportive of the traffic management proposal for Broad Street. Broad Street is another key access point for those cutting through from Portrush Road. The Beasley Street / Broad Street intersection is very dangerous for all users (including pedestrians and cyclists) given the high-volume of traffic. We need to reduce traffic through these areas. Very supportive of the angled slow points - these have proved very successful in other areas.
- Very sympathetic design and minimal disruption to residents. Makes my family feel safer.
- Yes.
- Yes. Good.

#### Inconvenience

- I-lane slow points won't be practical for residents trying to get to work at peak times.
- Beasley St North seems reasonable. For Beasley

- St South I believe that 2.8M width of the angled slow points is too narrow.
- Beasley street is a busy and very used street, which is already often lined with cars that make it difficult to drive down. These proposed changes would create inconvenience and make it even harder and slower to use this crucial street.
- I totally oppose to the suggested changes, yes we, do have traffic issues due to cars parked on both sides of the street and only one car can go thru' but that's life! Let us not please do anything to make it worse and slow the traffic more than current.
- No don't do it because it will be extremely inconvenient especially for my elderly grandfather who often needs an ambulance and it will be hard for the ambulance to come through.
- Please don't spend our council rates on making our lives harder.
- The proposals given are aimed at controlling external traffic which wishes to pass through our area, and take little account of the needs of those of us who actually live in the community. I regularly need to use Beasley Street when returning to my property from Lower Portrush Road. I do NOT use it as a short cut through our community to avoid busier areas as the 'rat race' drivers do. Further, Beasley Street in my view is too narrow for a median strip and to have to negotiate TWO slow points each time is an undue imposition on our residents. In other words I do not support these changes.

C46

- The two angled single-lane slow points will be a little frustrating but unlikely to delay me as I rarely experience vehicles travelling towards me when I use Beasley St. The ability to turn right from Beasley St into Battams Rd would be nice but not as important, for me, as the ability to turn right from River St into Battams Rd.
- This will not stop or reduce the traffic flow from Payneham road, but will create restructions for people who live here.

## **Parking**

- Although overall support reducing traffic to this street - the current parked cars already require vehicles to wait for single vehicles to pass all the way from Battams to Broad or Caleb street. I suspect it will only contribute to a clear problem with inadequate parking due to subdivided blocks. this occurs irrespective of time of day.
- Generally there are cars parked on both sides of Beasley Street effectively reducing it one way at a time. Removing II car parks will put a big stress on the parking situation.
- I do NOT want a slow point island placed in front of my propertyt. Over all I don't think slow points are necessary as they reduce on street parking.
- Too many car parks lost.

#### Safety

I strongly object to the proposals. As a cyclist who regularly rides down Beasley St to Lower Portrush Road, I believe the narrowing of the roadway to 3.2m at Beasley St North will

- adversely impact my safety, placing me in the direct line of traffic. As a cyclist using this street, I find that the existing parked cars already provide sufficient traffic slowing, as traffic is regularly forced to wait for opposing cars and cycles to clear. I believe the two angled slow points are unnecessary and will concentrate the car parking such that there will be very few points where cars can wait for opposing traffic to clear. This will make it potentially more dangerous for cyclists, as cars are forced to squeeze through.
- Concerned about loss of parking near Caleb Street.
- I SHOULD NOT be forced to park on another street other then my own let alone not near the front of my house.
- Once again I do not agree with taking away parking when all you need to do is reduce speeds by having a 40km per hour speed limit.
- Will they [slow points] also result in loss of street parking on both sides?

## Scope

- Again traffic using Beasley and only turning left at Batams what is the resultant traffic volume changes? Need to understand what changes may be proposed for Second Avenue with Stage 2. Can the community see what is proposed for stage 2. Hard to assess stage I impacts without knowing stage 2 proposals.
- As committee recommended No Right turns

- from Lower Portrush Rd between 7am-9am. It is a narrow st and residents park on road both sides.
- As stated for River Street, I would like to see similar traffic calming all the way along Beasley Street, right up to Battams Road.
- I am particularly upset about the proposal for this street. I DO NOT want an angled slow point in front of my home. We are in the process of building a million dollar home on this street which will contribute to the beauty of the suburb, and now you're going to dump an angled slow point right in front of my new home???? Seriously??? This is a bandaid fix. You are failing to deal with the issue... which is the Portrush and Payneham intersection.
- "It would be useful to incorporate a turn-left slip lane into Lower Portrush Road from Beasley Road. This need not exclude the addition of the proposed pedestrian crossing etc."
- No right hand turn from Lower Portrush Road 7.00am to 9.00am onto Beasley.
- ▶ The same response as number 6. If you are going to put into landscape obstacles in Addison Avenue, Beasley Street, and River Street why not GRIVELL ROAD????
- Why is there only a plan for the area between lower portrush and battams rd - when the issue is between lower portrush and stephen terrace it seem we will be significant impacted compared to what is likely for the rest of the areas in future stages.

I think the council needs to stop with band aid solutions and focus on the real issue at hand which is the intersection of Portrush Rd and Payneham Rd. If traffic would flow better then people would no longer need to take the shortcut through our suburbs. Maybe an underpass is in order to increase the flow of traffic. The council needs to focus on the bigger picture and improve road infrastructure not limiting our side streets. If you would like to discuss further please feel free to contact me.

## Speed limit

- ▶ 40kph.
- As with River Street, a 40 kph speed limit should be tried first.
- Restricting the Speed limit to 40 would help residents in Beasley Street.
- The amendments look good. Please add a 40km zone.
- Don't agree with taking away parking. I can live with angled slow down points but you could just have a 40km speed limit.
- I recommend AGAINST the installation of two slow points between Broad St and Battams Rd until after the impact of neighbourhood speed reduction to 40kph is evidenced. There have been zero accidents recorded in the entire length of Beasley St so there does not appear to be risk in this street other than the act of turning into it.

#### Traffic relocation

- again i think it will push the traffic to use beasleyand addison street instead.
- Do not support I suspect cars will turn off at Caleb street and then come onto Grivell to avoid the angled slow point and cause more disturbance to locals ie myself who is already disturbed significantly on a corner property (corner of Caleb and Grivell).
- Don't think it's the answer. It's just going to divert the traffic to Broad Street and Addison Avenue.
- I might use one of the other avenues when driving from Marden to my home. If I'm cycling chicanes won't bother me.
- I think the cars will then zoo odown blanden at or dixon syreets.
- The Battams Road Median reduces traffic along Beasley. Where is it diverted to? Who pays the penalty? Beasley residents might be happy, but everyone else will be absolutely thrilled not!
- Traffic coming from L. Portrush Rd through to Stephens Tce needs to go somewhere! If you make it hard to go through Beasley St, then traffic will be pushed to other side streets. Current plan doesn't address this.
- This measure will create more traffic for Battams Rd moving towards Payneham Road. The traffic flow into Second Ave will become an issue for residents if people are seeking to avoid Payneham Road in peak hour traffic.
- This only penalises rate paying residents and

- will divert traffic into Pollock Avenue and Broad Street.
- Traffic will be forced to divert to the adjoining Grivell and Blanden Streets, increasing traffic in those streets. The loss of carparking spaces has been significantly understated due to the requirement to restrict parking on each side of the angled slow point.

# Unnecessary

- A pedestrian island similar to what you have proposed on the corner of River Street and Lower Portrush Road is sensible, but I do not think the landscaped build outs to narrow the road is needed.
- A waste of time and money.
- All of the proposed devices down Beasley St are unnecessary. The median strip at the top end will serve no purpose. The painted lines do the job there. The angled slow points in Beasley St are unnecessary. They will just be a nuisance to locals that drive down Beasley St to gain access to Lower Portrush Rd.
- Already has a dip in it and it's not the widest street. Unnecessary adjustments.
- Angled slow points not required.
- Do not support engineered slow points along Beasley St. as significant volume of parked cars along adjacent new higher density housing already creates multiple slow points without needing expensive new infrastructure. Introduce a 40km speed limit or speed humps instead if

- speed is an issue.
- I disagree and I think what you have planned is over kill when a cheaper alternative such as a reduced speed limit would initial suffice.
- I have been resident of Beasley St my whole life and have been driving for the past 4 years, not once have I had any problems, our street is narrow enough and does not need a slow angle point, It is a waste of council money and should be placed somewhere more needed like the giveway sign, fixing the footpaths or more/better street lights.
- I lived here in this street for 24 years and Never Had an Issue with Traffic our Street is Narrow & Angled Slow Point so Not Necessary Especially right near our Driveway and This happens and My Children's can't park there cars in our street Near our property !!!! We will Not be paying our Council Rates !!! & I think we have every right to object especially when we are paying over \$2000 a year & it near our property!!! If anything brighten up the street lights they are to dim or add more That's important Not unnecessary angled slow points.
- I Refuse to have any kind of speed bumps in our street !!! Our street is already Narror enough and hard for parking !!! Why. Can't us residents have the right if we want it not and for me it's a waste of Govt.money !!! Why don't you Concentrate on things that are more important in our street eg The Give Way sign on the corner of Broad & Beasley which is hard to see Due to Trees !! That is more of a traffic hazard than anything I have had so many accidents due to

- people Not Seeing the Give Way !!! Also maybe Street Lights would be good So PLEASE worry about the Important Issues and not the Crap ONES like speeds Bumps !! Please our street does Not neex that !!! And I pay Council Rates and have been gor over 25 years and never had a issue with our Street .
- I've lived in Beasley st my whole life and not once have I heard one traffic management complaint. This is a complete waste of money and will only create more issues. Residents along the whole street will be disgusted and this change would do the complete opposite of help.
- Our place backs on to Beasley Street and we don't think the traffic is a problem at all.
- The Beasley St North median seems reasonable, but having 2 slow points in the South section seems very excessive and also obstructive for bikes when other traffic is on the road.
- Properties of the street, which makes natural obstructions, and there is only enough space to have one car pass at a time. This leads to vehicles having to yield, similar to the plan with the new build-outs. Especially between Caleb and Battams, where there has been significant

- infill and subdivision, there is usually a lot of on-street parking, making 2-way traffic largely impossible. Creating extra obstructions is pointless. One of the slow points is outside our house, so instead of having steady traffic, we will have an acceleration point, likely creating more noise. We will have less on-street parking.
- There is no problem, why do we need to create a problem when there isn't one. The street is already narrow as it is.
- Unnecessary.
- While Beasley St. is a main thorough fare for those residents wishes to get from Lwr. Portrush Rd. to the inner streets of Marden/Royston Park, this is not a partricularly heavy traffic area. As with River St. I drive down this street numerous times each week as well as walk down it on route to and from the Marden shopping centre and do not believe there is any need for additional traffic control obstacles.
- Works not necessary. Dont do it.
- Apart from this, the median is a good idea. I don't believe the angled slow points are necessary as the usable road width is already quite narrow with parked cars, and in my experience drivers are usually under the speed limit already when traversing this street.

#### **PHONE COMMENTS**

I am a resident in Beasley St Marden and would like to make a complaint/objection to the proposed slow points and road closures

in my area. I certainly do NOT want any slow point islands in front of my house. Given the feed back on social media and discussion with neighbours, I think most residents are against this proposal and the council should make good on the opinions and concerns of the rate payers. It may be best to look at converting the side streets to a 40km zone as an alternative but these restrictions will NOT in my opinion stop the traffic but only cause further congestion during afternoon peak hour and also limit on street parking and not to mention residents will be driving in circles just to get to and from their homes. I think the council needs to stop with band aid solutions and focus on the real issue at hand which is the intersection of Portrush Rd and Payneham Rd. If traffic would flow better then people would no longer need to take the shortcut through our suburbs. Maybe an underpass is in order to increase the flow of traffic. The council needs to focus on the bigger picture and improve road infrastructure not limiting our side streets.

## **ADDISON AVENUE**

#### **SURVEY COMMENTS**

Presented by generalised topics/categories in alphabetical order

#### Bus access

- Addison Ave is a bus route and the preference is to leave it alone and not cut out parking.
- Addison Avenue is the bus route and it is difficult enough for the buses right now. Don't make it more difficult for the buses by having "slow down" points.
- I don't know enough about "buildout", but I'm aware this is a bus route with buses start and terminate there, so it's critical to ensure the operations still run smoothly and safely.
- I object the traffic management proposal for addison avenue because it is a street where multiple transports use including busses and cars and putting this traffic management proposal will just hinder the traffic as it will slow it down. Also it will become more difficult to keep traffic flowing if a car and bus are both in the street and the traffic management is there so it will be negative.
- I recommend AGAINST the two proposed slow points (#1 and #2) in Addison Ave on the grounds that this is the route for the Adelaide Metro W90 and W91 bus services. Reducing the road width at these locations is likely to cause an increase in cars speeding to get through before an approaching bus reaches the same location, and/or passengers on the buses will be

- unnecessarily subject to movement across the lanes and braking required at short notice when oncoming traffic (including other buses) may not yield in time.
- In agreement with the proposal for Addison Avenue. However, will this impact too much on the public transport bus Service?
- It seems odd that the proposal would try and impose additional traffic furniture/obstacles on a current public transport/bus route. To me this does not make sense.
- It's a bus route as well so maybe a more traffic will make this more dangerous for those using the green space near to bulk street.
- Leave it alone, it works well as it is. It is a bus route and restricting flow will not make anyone happy.
- Not in favour of traffic calming devices due to difficulty for buses.
- Ok, if the bus can traverse the build out landscapes or caravan should be OK.
- Personally it won't affect me but I think about the poor buses that have to travel through this.
- Provided the busses can safely negotiate the build outs, supported.
- The build outs proposed along Addison Ave will cause particular issues for buses which often are timetabled to pass each other in either direction concurrently. The proposals are not a viable solution. Those drivers who speed will do so anyway, regardless of changes, and they are likely to be the ones not willing to give way to

- others at narrow points.
- These measures seem appropriate, although curb damage will need to be managed by larger vehicles, like buses.
- This is a bus route so I hope you have you consulted with the bus company that runs through here. We would like to keep our bus route please. The proposals seem to adequately address the stated concerns of the project without going to excessive lengths.
- This is the bus route which could make this part of the route difficult to navigate.
- Too many obstacles. The build-out may not be suitable on the bus route.
- Also, there is a bus station and route using this street, so this would make it much more difficult for bus drivers to manoeuvre this narrow street, if the current, proposed, 4 buildouts were installed in this very small street.

## Comments against

- I do not agree with the proposal
- I think these changes will make traffic flow worse for Addison Avenue as per my comments in 12 below.
- I totally oppose to the suggested changes, yes we, do have traffic issues due to cars parked on both sides of the street and only one car can go thru' but that's life! Let us not please do anything to make it worse and slow the traffic more than current.

- I would prefer no changes to the current situation.
- No change.
- No specific comment other than general comment strenuously oppose these measures
- No strong opinion, beyond general concerns regarding the plan in total.
- Not in favour.
- Please don't spend our council rates on making our lives harder.
- Waste of time, effort and tax payers money.

## Comments in support

- A less drastic measure seems to be taken here, as Addison Avenue is also part of the problem. Will be interesting to see if these deterrents are effective.
- Acceptable.
- Again this okay a much minor issue than other areas.
- Agree.
- Agree with council proposal.
- Agree.
- All the traffic management proposals look appeasing and will reduce /slow down traffic.
- Appropriate.
- Approve of the proposal.
- **Bring it on.**

- Changes are acceptable.
- Changes are appropriate.
- **Excellent.**
- Fully support these recommendations.
- Given this is the bus route slow points are better than speed humps, so the proposed method is OK.
- Good.
- Great good to slow traffic.
- Great.
- Happy about slow points.
- Happy for it to go ahead.
- Happy for kerb extensions.
- Happy with Addison St.
- Happy with.
- Happy.
- I agree with slow points.
- I agree with the proposed changes.
- I am not directly affected by the Addison Road suggestions and have no particular comments.
- I am supportive.
- I am urging that these proposals are adopted in full, and that construction begins as soon as possible.
- I fully support your proposal for Addison Ave as well.
- I fully support this.

- I have no specific objection to the Addison Road proposal.
- I support proposal.
- I support the buildouts.
- I support the proposal for Addison Street to improve traffic management.
- I think this is a good idea as it will slow traffic flow on the smaller street without affecting too much traffic negatively.
- In favour of it.
- Looks great.
- Looks OK to me.
- Looks ok.
- Narrowing the road to build slow points would be of significant benefit to reducing traffic.
- No issue.
- No issue.
- No issues.
- No problems.
- Nothing in particular other than I understand all traffic management plans work together to produce the result.
- OK.
- Positive.
- Proposed buildouts look very good!
- Seems reasonable.
- Sounds good. I love to see more landscape and I hope to see natives in those.

C52

- Strongly support all the changes here to lower traffic speeds, discourage through traffic, and make it safer to cycle.
- Support changes.
- Support the change.
- Support.
- The amendments look good.
- The buildouts are probably all that could be done given it's a bus route.
- This avenue is similar as Beasley Street.
- This would be good.
- Very good if it allows for easy bus navigation.
- Very sympathetic design and minimal disruption to residents. Makes my family feel safer.
- Yes.

# Congestion and access

- Do not support I suspect cars will turn off at Caleb street and then come onto Grivell to avoid the angled slow point and cause more disturbance to locals ie myself who is already disturbed significantly on a corner property (corner of Caleb and Grivell).
- Given that the result of the proposed adjacent street plan is to force more traffic down Addison, the road should not be narrowed. Consider improving traffic flow in the area, not restricting it!
- My concern with the extensions along here is

- it might make it more dangerous to ride along, when cars, and particularly buses, try to pass in the narrower areas.
- No don't do it because it will be extremely inconvenient especially for my elderly grandfather who often needs an ambulance and it will be hard for the ambulance to come through.

# Design alternative

- \*\* Note below comments re Battams Rd. which affect Addison Ave. Roundabout and may increase vehicle risks \*\*
- 3 build outs.
- Buildouts should include WSUD.
- Having 2 build outs in a small area like that seems excessive, and again very difficult for bikes. Maybe I slow point could be implemented as an alternative.
- Install Speed Humps instead of two Angled Slow Points.
- One build out device, between Battams Rd and Tippett Ave would suffice for Addison Ave to slow down and deter traffic.
- Please ensure that the proposed buildout in Addison Ave between Battams Rd and Tippett Ave is NOT placed under trees that provide shade for street parking.
- The traffic treatment along Addison Avenue is reasonable, but you should consider also putting in "Flat top road bumps".

- Why no hump?
- Could be better with one angled slow point -landscaped with single lane.

#### Effectiveness

- Proposed traffic management devises will have limited to no impact on reducing through-traffic rat-running or speeds. They will only add to the green space.
- This will not stop or reduce the traffic flow from Payneham road, but will create restructions for people who live here.
- Will not slow traffic if that is a goal.

#### General

• Good luck - I imagine the resident on this street won't be pleased.

## Parking

As a resident of Addison avenue, Marden, I am worrying that I have only a single garage and only one road side parking in front of my house. Lots of people parking their car on the road to go to the park or to catch the bus from here. When the build out is made, parking slots are vanished off, as a result, people gonna park their car on the available spots, where we have only one in front of our house. E ventually, smart people gonna park their car all day here and as a resident, we have to drive around to find

- a parking slot and walk to house all the time. I feel it will be a big headache for the residents. Thanks.
- Being narrow, does the street need the concrete kerbs resulting in reduced parking spaces?
- I am opposed to the landscaped kerb extensions to narrow road width to 5.5m. This planned traffic management would see the reduction of parking for local residence where the kerb extensions are positioned This would significantly impact for local residents, their families and visitors to park, causing congestion for parked vehicles and those vehicles traversing the kerb extensions.
- Increase house numbers, making them smaller less driveway space residents park on street.. harder to see people come out of driveways more cars parked on roadside.
- Addition builouts also reduces our available street parkings. There are new houses are building on this street that means we need extra parkings for residents.
- Loss of parking at locations will potentially not be supported by adjacent residents. What approach will be used to address this issue? Could parking be incorporated?

## Scope

Not quite sure why the roundabout has been removed as that would mean at least one point where we could turn around in our street (Battams Road) but I'm sure we will get used to it

- and the benefits outweigh the inconvenience.
- See comments in Broad St section about stopping right turn traffic from Broad St cutting the corner.
- Why is there only a plan for the area between lower portrush and battams rd - when the issue is between lower portrush and stephen terrace it seem we will be significant impacted compared to what is likely for the rest of the areas in future stages.
- Will the 'build out' maintain 2-lanes & suit a bus & a car at the same time. Will it also result in loss of street parking both sides?
- Also I think there should be a traffic light on the corner of Sixth Avenue and Stephen's Terrace for the bus drivers to safely cross this busy intersection.
- I would like to see a traffic light on the corner of Sixth Ave and Stephens Tce for the buses to cross safely.

## Speed limit

- ▶ 40kph.
- As with River Street, a 40 kph speed limit should be tried first.
- Do not support engineered slow points with expensive new infrastructure. Introduce a 40km speed limit or speed humps instead if speed is an issue.
- I disagree and I think what you have planned is over kill when a cheaper alternative such as a

- reduced speed limit would initial suffice.
- The bus runs along Addison Ave and I do not agree with making their task more difficult by putting in buildouts. Once again a 40km speed limit would be better.
- I would suggest a 40 kph speed limit would assist with calming traffic.
- Please add a 40km zone.

#### Traffic relocation

- Addison Ave will likely experience a lot more local traffic from people who would otherwise turn right into Battams Rd (NW) from Beasley St or River St, or right from Battams Rd (travelling NW) into Beasley St or River St.
- Addison Avenue will become a main thoroughfare for ALL traffic wanting to get across the river between Stephens Terrace and Lower Portrush Road. I feel for the residents on that street who already have the buses travel their street all day - it's going to get a lot busier!
- Again absolute madness, you will have now pushed all traffic from Lower Portrush Road down river street to broad street then down Addison Avenue and sixth avenue. If I was a resident on Addison Avenue and Sixth ave I would be livid. So what are you going to do about that; close off River street access and destroy access into Royston Park.
- As a home-owner in Addison, I am concerned about the proposal to block off turns from Battams Rd into streets parallel to Addison

Ave by the construction of a median the full length of Battams Rd. If there is a break in the median at Addison Ave and Sixth Ave, it can be assumed all traffic down Battams Rd from the direction of Payneham Rd, will use Addison and Sixth as ways through to other adjoining streets or to Lower Portrush Rd. I have lived in Addison Ave for 38 years and have not noticed a significant increase in traffic in that time. This proposal to make access from Battams Rd to Lower Portrush or adjacent streets threatens to increase the volume of traffic very significantly.

- Because of Right turns only on Battams rat runners using Beasley will turn down Caleb St the on to Addison so the can go down 6th ave increasing traffic everywhere
- Ditto.....if you are going to make landscape obstacles for some streets to redirect traffic back to Portrush road, how is it that you can focus on only some streets with landscaping. It is no brainer that Grivell will become a rat run. And as for the comment that they will address the issue if a problem arises after the infrastructure is completed, well given my confidence in bureaucracy, that won't happen. It will be put into the too hard basket.
- Don't think it's the answer. It's just going to divert the traffic to Broad Street and Addison Avenue.
- I don't use Addison Avenue now. We'll probably use Addison Ave instead of River St, but I don't like the junction of Broad St with River Street if vehicles are coming quickly from Lower Portrush Road.
- Doviously traffic will increase big time for

- Addison Ave. Understand the implications with buses, but Lower Broad St and Addison Ave residents are going to see a big increase in traffic. It's already bad. It will only get worse.
- Slow points on River Street will push traffic down Addison avenue.
- Will be impact with traffic shift and increased volume Will slow points manage this? Drainage implications need to be considered.
- You are directing a large amount of traffic into Addison which goes left into Broad. The Broad/ River meeting point will become a black hazard spot especially as there is limited vision towards traffic coming (fast) from Lower Portrush.

## Unnecessary

- No problem.
- A waste of time and money.
- Addison ave's traffic is fine so I don't understand why we need this traffic management control. We also have bus on this road everyday and adding builouts only make the traffic worse not better!!
- I often catch the bus from Addison Ave and this is typically a very quiet street and I have never had any issues crossing the street safely to the bus stop. I often frequent the grassed area to walk my dog, and again have never had any safety concerns.
- No real traffic problem so not needed.
- Not necessary as it's not a busy street.

- The landscaped buildouts are unnecessary. It will just be nuisance to locals and the bus (W90 and W91) that drive down Addison St.
- Totally unnecessary, for the reasons outlined in the previous comments. The only thing this will do is make it difficult for buses, particularly articulate ones, to navigate this section of road.
- Works not necessary. Dont do it.

#### PHONE COMMENTS

The proposed device in Addison Avenue is infront of the newly approved driveway and therefore will need to be moved.

## **POLLOCK AVENUE**

#### **SURVEY COMMENTS**

Presented by generalised topics/categories in alphabetical order

## Congestion and access

- Absolute madness, you have blocked all Right Turns onto Battams Rd. and have/will severely disrupted how locals can access there properties. This will impact any semi trailers and heavy trucks that need to deliver goods into building sites, etc. There seems to be no proper thought put into this traffic control remodeling. You will destroy our neighborhood area and probably devalue housing properties as well if you go persist in going down this rout.
- These residents seem to be particularly inconvenienced by having no right turn onto Battams. Let's hope the delay that an ambulance will experience getting into Pollock doesn't end up in tragedy.

## Design alternative

- A major rat run short cut good you can't get straight across from First need more than a painted median at Pollock/Broad to stop corner cutting - needs to raised median.
- I believe the most efficient way to deal with the rat running on Pollock Avenue and the most cost effective solution is to block Pollock Avenue at the Broad Street / Pollock Avenue intersection. I would've agreed to this proposal in the

- previous survey relating to the issue of traffic management in Marden if I was aware that it was an option to block off this end of Pollock Avenue. This would also negate the need for any angled slow points on Pollock Avenue. I also feel it would be beneficial to install a roundabout at the intersection of Pollock Ave, Battams Road and First Ave rather than a medium strip across Battams Road so that we can access Pollock Avenue via Battams.
- I don't agree with the Marden and Royston park Traffic Management Designs as proposed. I suggest two "Flat top road Bumps" with road narrowing would be a better option.
- I have already filled in a survey a couple of weeks ago but I just wanted to add this to my response. I attended the community session the other night and found it very informative, thanks for taking the time to explain it all. While there I heard talk that 'all' of the residents on Pollock Ave are in favour of a road closure, and I wanted to make it known that I am not in favour of this. I really don't want to see any road closure on Pollock Ave at all. The community session was getting a bit fiery and I didn't feel comfortable saying anything at the time so I'm hoping this can simply be added to my previous responses. Again I will just take this time to say that I'd really like to see the paving extended to the curb on Pollock Ave to make the footpaths wider and more pedestrian friendly. Unfortunately I can't attach any photos here but I do have some examples I can provide.
- I live in Pollock Ave and we do get a lot of through traffic, especially in the afternoon when

- people cut through to avoid Payneham traffic. We have asked many times in the last 30 years that I have lived here to either block Pollock Ave at the Broad St entrance or place structures which allow one car to proceed at a time (don't know terminology) This would discourage rat racing and provide a safer environment, especially for the young children in the street. I certainly have to say that no access to First Ave from Pollock Ave is not ideal and extremely inconvenient for residents living in this street. Access to the avenues should be available to the residents. Access to and from Battams Rd. into/ out of Pollock Ave should also be accessible to the residents.
- Install Speed Hump instead of Angled Slow Point and don't remove the trees.
- Needs a roundabout at Battams. First & Pollock. This would help keep traffic out of Pollock instead of pushing more into it.
- One buildout would suffice in Pollock Ave.
- The council Could save money and fix issues by closing the entrance to broad street from Pollock Avenue. There is no longer a need to keep the broad street end open as the police station for which it was kept open closed some 15 years ago. By closing this end, it would stop cars from using Pollock Avenue as a thorough fare.
- We have lived in Pollock Avenue for 33 years and have noticed an increase in traffic flow over the years. We recommend closing the Broad Street/Pollock Avenue junction and putting in a roundabout at the Pollock Avenue/First Avenue/ Battams Road intersection

- A common theme amongst Pollock Avenue has been the suggestion to close Pollock Avenue at Broad Street and this would appear to be a solution that would achieve many of the desired outcomes of the current proposal, whilst not seeing the raising of street trees, loss of current infrastructure or removal of off street parking. This solution would require Pollock Avenue residents still to have the means to traverse from Pollock Avenue for city bound movements to First Avenue as right hand turns onto Payneham Road are almost impossible for the majority of any given day or night. Whilst it has been highlighted that there was not support for road closures in previous consultation process, it would appear that previous consultation processes asked either/or questions that may resulted in skewing results that may not have reflected community views of Pollock Avenue Residents regarding road closures. One example cited by residents of Pollock Avenue was that in the previous consultation process residents were asked if they were supportive of road closures that would have seen Pollock Avenue effectively cut off from Payneham Road which was unpalatable, however at the same time the same respondents would have supported a proposal that saw closure of Pollock Avenue at Broad street, however the question demanded a yes or no answer delivering a response that saw potentially a skewed result. My suspicion is that if the option was given to Pollock Avenue residents in the original consultation process to vote yes or no: Would you support Pollock Avenue being closed at Broad street? the results would have been overwhelmingly in favour (if
- not unanimous, irrespective of their views on road closures in other parts of the proposal). The published comments listed by Pollock Avenue residents in during the previous consultation report presented to council (which I did not take part in) support this theory and the opportunity to test this theory on support from current residents remains. My guess is that in 2024 residents of the street would see the closure of Pollock Avenue at Broad Street as preferable to all solutions currently under consideration for Pollock Avenue.
- ▶ Being the NARROWEST & SHORTEST street affected in this proposal, this will be a permanent inconvenience for all residents on the street. We would prefer that there is a no through road at the end of Pollock Ave & Broad Street, thus resulting in no 'rat racing' from Broad St into Battams Rd (vice versa). By doing this, there can be a space in the median strip that will allow residents & emergency services to cross over to First Ave. Battams Rd. & Pollock Ave. - Collectively, the street (Pollock Ave) is in agreeance with the above. Having a no through road (Pollock Ave) & space in the median strip (Battams Rd) will allow residents to freely maneuver to work and home but force 'rat runners' to come from First Ave. turn onto Battams Rd then back onto Payneham Rd.
- Please consider closing St Broad St end.
- Residents want the street closed off at Broad St.
- Why is the Battams Rd entry only a painted median - this is the section which could benefit from additional trees/landscape treatment.

#### Effectiveness

- Again, the single lane narrowing proposal does not solve driver behaviour and can, in fact, make it worse.
- This will not stop or reduce the traffic flow from Payneham road, but will create restructions for people who live here.

#### General

Indifferent

## General comments against

- I do not agree with the proposal
- No specific comment other than general comment strenuously oppose these measures.
- No strong opinion, beyond general concerns regarding the plan in total.
- Not in favour.

## General comments in support

- Acceptable
- Again, this change would help reduce cutthrough traffic. I think it would be beneficial.
- Agre with proposal happy with current proposal.
- Agree
- Agree.
- All the traffic management proposals look

- appeasing and will reduce /slow down traffic.
- Angled slow points I think are a good way to slow traffic and should be used in all affected streets.
- Changes are acceptable.
- Excellent
- Excellent
- Fine.
- Fully support
- Fully support these recommendations.
- Good choice.
- Good.
- Great
- Happy for it to go ahead.
- Happy for the angled slow points.
- Happy with Pollock St.
- Happy with slow points.
- Happy with that.
- I agree with slow points.
- I agree with the proposed changes.
- I am supportive but residents of this street should have the decision.
- I am urging that these proposals are adopted in full, and that construction begins as soon as possible.
- I fully support this.
- I support all the traffic improvements.

- I support proposal.
- I support the proposal for Pollock Avenue to improve traffic management.
- I support this as well.
- I support.
- I think the narrow/ slow points here will work well.
- I think this is a good idea as it will slow traffic flow on the smaller street without affecting too much traffic negatively.
- In agreement with this proposal
- In favour of it.
- No issue.
- No issue.
- No issues.
- No issues thank you.
- No problems. I'm very happy if someone calls me for discussion, especially concerning Broad St River St T junction intersection.
- OK.
- Pollock Ave proposal is supported.
- Pollock Avenue will reap the benefits.
- Positive.
- Seems reasonable.
- Strongly support all the changes here to lower traffic speeds, discourage through traffic, and make it safer to cycle.
- Support changes.

- Support the pavement bar at Pollock/Broad intersection to reduce turning speeds. The median at Battams/Payneham entrance is a sensible inclusion for pedestrian safety and to discourage u-turns at this very busy and challenging to navigate intersection.
- Support.
- Supportive.
- ▶ The amendments look good.
- This is well needed
- This would be beneficial.
- Very good
- Very sympathetic design and minimal disruption to residents. Makes my family feel safer.
- Yes.
- Don't mind the short pavement bar median to reduce turning speeds on the corner on Broad Street.
- I am in SUPPORT of the median to limit turning speeds at Pollock and Broad (#IA).
  I am in SUPPORT of the median to limit turning speeds and provide two-stage pedestrian crossing at Battams Rd and Payneham Rd (#2A).
- Yes' for median painted solution at the end of the street.

#### Inconvenience

Access to Pollock Ave from First Ave looks difficult if not impossible. We use this every day to get home. Pollock Ave is already difficult due

- to buildouts and trees on the road. I would like to see those trees and buildouts removed.
- No don't do it because it will be extremely inconvenient especially for my elderly grandfather who often needs an ambulance and it will be hard for the ambulance to come through
- Please don't spend our council rates on making our lives harder.
- The changes suggested fpr Pollock Ave may be OK to calm through traffic, but will only add to the restrictions place on me if I am forced to use Pollock Ave whenever I need to exit my property in Battams Rd - this is three or four times on an average day.

# Other priorities in the area

I would much rather see any money being spent on the existing landscaping and extending the paving of the footpath on the Eastern side of Pollock Ave to the gutter (ie no road base to make the footpath wider). There are no trees/ no landscaping on the verge on the Eastern side of the street as the trees/landscaping is on the road. Having wider footpaths to the gutter similar to what they do in other council areas like Prospect, and with no tree roots/issues to deal with, would benefit many local residents who regularly walk down Pollock Avenue to go to and from the local Marden shopping centre and many of whom use their own personal trolleys. I'd be happy to send through some photos of streets/footpaths in other areas to further

- explain.
- Pollock Avenue. We would also like to see the footpath upgraded and extended to the gutter, which would remove the unattractive gravel/dirt base currently between the the footpath and road. The top dressing is consistanly being blown away by the street cleaners each week an causes large volumes of dust. This would then enhance the width of the footpath for predestrians and fix the issue with uneven paving on our street, which is currently a trip and fall hazard in many areas.

## **Parking**

- Although I am happy to reduce the traffic speed and number in Pollock, I am concerned that we will lose 7 carparks, which is 25% of the current parking available - have you done a poll of the current number of cars owned by residents in the street?
- I reside on Pollock Avenue. I'm concerned about the angled slow point and the large reduction in parking spaces. We currently have very little parking spaces as it is due to the planter boxes on the road and to further reduce it by 7 spaces is concerning. I am against the slow point as I don't believe there is enough traffic to require this and am also concerned for my neighbours and the potential restricted access they will have to their driveway.
- Pollock Ave and Battams Road entry could have the short pavement bar median to reduce turning speed, but the rest of Pollock Ave is

- already narrow due to the existing concrete barriers and trees. It is difficult to park there already and hard to drive through as it is.
- Slow point is OK, but better to avoid loss of parking spaces.

#### Scope

- Traffic access changes with Payneham Road What is the proposal to managing traffic from Payneham Road at Battam Road? Closure or installing protected turn lanes?
- Why is there only a plan for the area between lower portrush and battams rd - when the issue is between lower portrush and stephen terrace it seem we will be significant impacted compared to what is likely for the rest of the areas in future stages.
- The current plan would remove on street parking for the residents and make a tight street even tighter.

## Speed limit

- ▶ 40 kph.
- As with River Street, a 40 kph speed limit should be tried first.
- I disagree and I think what you have planned is over kill when a cheaper alternative such as a reduced speed limit would initial suffice.
- I oppose any changes to Pollock Avenue and suggest a 40 kph speed limit would assist with traffic calming.

Please add a 40km zone.

#### Traffic relocation

- Don't think it's the answer. It's just going to divert the traffic to Broad Street and Addison Avenue.
- I feel that by blocking Battams road you are introducing significantly more traffic flows southwards down Pollock avenue, left on Broad and left again on Dix to get up second avenue. I.e. if our tenant left 10 battams road and wanted to head north they need to do this manouvre as many will.
- None except there will be increased traffic as below.

## Trees and landscaping

- IB Installation of a one lane angle slow point. Will any trees be removed? Can we please have visual images of the changes like shown in other streets. Considering the restrictions and loss of car parking (7 spaces) we believe a better option, if any, would be to install one Landscape with concrete curb as proposed in Addison Avenue. The width of our street is already deminished by planters surrounding the trees on the road and hence is almost a single lane street at the best of times. The need to remove car parking and restrict access to and from our street currently being proposed is in our opinion not necessary.
- Installing a angled slow point will result in car parks lost & mature trees removed. As you are aware, the trees were community purchased by

the residents.

- Narrow st due to planter boxes on road trees can't be planted on footpath due to underground cables. Street needs trees and car parking not bike lane or angle slow points.
- Research regards Pollock Av has been zero by my pamphlets etc. History regarding trees, Payneham police station access and other issues of gas and water pipes on right hand side of St. which caused trees to be planted on actual road.
- ▶ The proposal for Pollock Avenue should never have been presented for consideration. Presenting a proposal that failed to take into consideration that residents had previously had to pay for current street trees and street scape should have seen the current residents of the street consulted in the first instance, prior to any plan being given for consideration. A proposal that sees the removal of all in road trees/furniture is completely unacceptable as is the removal of 7 off street car park. The introduction of a bike line that to a street that does not connect to any obvious bike lane network again makes no sense, particularly when you consider that we do not have dedicated bike lanes in place in locations that could accommodate them such as 6th Avenue or 1st Avenue. The community consultation in March 2024 suggested a reluctance to deal with consulting with streets on a street by street basis however the circumstances surrounding Pollock Avenue are unique and should have addressed accordingly.
- We strongly object to the removal of street

- trees on Pollock Ave and to the installation of the angled slow point. We believe that the installation of the landscaped median strips will calm traffic enough in the area as well as improve the visual aesthetic of the neighbourhood.
- As you have recently become aware, residents have asked and even paid for the planting of trees in Pollock Ave. The council has also recently planted extra trees and greenery (even though the landscaping of the street was disappointedly not completed) and the suggestion that they now be removed is just wasting money. Our money! The suggestion that trees be removed is certainly a big NO, especially as we have spent so much energy, time and money to get what we have (even though not completed) I already see cars giving way to opposing traffic, so there is no need for angled slow points.
- I am also unsure where any replacement trees would go if you remove the exisiting ones in the planter beds down the street we were told that they cannot be planted in the verge on the eastern side of the street due to underground services so where will the trees go? Given the last streetscaping project (circa 2014/15) was not completed as designed and promised, I am skeptical that we will reach a result that enhances our street. Can the council give us a guarantee that works proposed will actually be completed?
- I oppose the removal of any trees in Pollock Avenue being that these were partially paid for by some of the residents in Pollock Avenue and

- a lot of time and consideration was taken to implement this project.
- The reason mature trees are on the road is because about 20 years ago when the street was treescaped, there was a Telstra cable running underground along the southern side of the verge and the trees couldn't be planted there they were not planted there as a traffic management exercise. Also when the trees were planted, only half of the street received new trees as the Council ran out of funds. We were also not consulted on what type of tree as the residents wanted an "avenue" effect with the same trees on both sides of the street. At the moment we have three different variety of trees which looks odd for such a short street. We ask that we are consulted on any future treescaping.

## Unnecessary

- A waste of time and money.
- I object the traffic management proposal for pollock avenue because it already and narrow and short street and doesn't need traffic management it will just hinder the residents and flow.
- I object to the proposal. Pollock Ave already has a number of buildouts containing trees. These serve to significantly reduce traffic speed, and do provide some tree cover. The angled slow point is an unnecessary replacement requiring removal of the trees.
- I recommend AGAINST the proposed slow point (#IB) in Pollock Avenue as this street

- already has kerbside protuberances in the form of planted street trees surrounded by raised kerbs. This proposal requires the removal of these established trees and road infrastructure (#IC) for cyclists to bypass the device, thereby reducing the number of established trees in the local area. It appears an irresponsible investment of funds by NPSP to first modify the street some years ago to install kerbs and plant street trees only to then require the removal of these trees to add a slow point in an Avenue which does not appear to have a great deal of traffic. The argument has been shared that some drivers are 'rat running' and 'speeding' through these streets and given the proximity to Payneham Rd, it would be reasonable to expect a lot of traffic which would result in a lot of accidents. However, the data shows only one accident (hitting a fixed object) in the period 2018-2022 and therefore it can be concluded there is not a significant risk in this Avenue to require the modification.
- I think I've made my point above! Leave Pollock Ave alone!
- I would not have thought Pollock Ave would need anything due to low traffic, but again the proposal will take a few car spaces and most are used by residents and visitors.
- I would prefer no changes to the current situation. The traffic is not a problem at all. It is a road.
- It is too narrow to include angled cutouts. Residents should have turning access onto Battams Rd.

- NO to the angled slow point landscaped with single lane for vehicles. Explanation: So far, Pollock Ave is a v. small, very narrow, hardly transitable street due to its buildout landscaping on both sides of the street. Adding additional one (given the parked cars on this little street constantly obstruct the space to drive) will obstruct the driving area even more.
- Not busy enough and not Necessary for Angled Slow Points.
- Pollock Ave already has a row of trees on the road, which narrows it, creating "friction" and slowing traffic. There is already restricted parking space in the street due to this. The proposal is not needed.
- Pollock Avenue is already hard to drive through due to existing concrete barriers and trees.
- Pollock Avenue is narrow enough not sure why this is required.
- Pollok Ave, already has a pile of sections creating traffic issues which slows driver down.
- Support the changes but may be unnecessary.
- The current arrangement seems satisfactory. The road is already restricted by the current tree plantings.
- The existing plants on the road already make the road narrower so that already 2 cars cannot pass at the plants so why is one of these plant areas being removed to put an angled slow point to achieve the same outcome that already exists.
- ▶ The slow point addition to Pollock Ave is

reasonable, but it's already quite slow through there anyway with the existing concrete parking bays.

- This avenue is already narrow, which sufficiently slows traffic.
- This is a current slow go street with cars parked on both sides and tree planting islands... more changes, waste of money and effort.
- This is already a narrow street, with limited opportunity for speeding. I'm not in favour of any changes here.
- This seems sensible, although Pollock Avenue has very low traffic volumes at present, and it is not clear why this Avenue needs to be modified.
- This street is already narrow by doing this it is just overkill.
- This street is already quite small with the verge trees located in the street and with guite wide concrete strips protecting the trees. I don't believe this street requires any traffic management solutions.
- Two buildouts there already exist and they work perfectly! Therefore Rat running on Pollock street is a lot less than on other our streets.
- Very quite street with concrete build out trees so no through traffic at all.
- Works not necessary. Dont do it.
- Would not impact me at all, but once again, why is it necessary to spend ratepayers money to achieve nothing. I expect that all these new "green" spaces will be planted with flora, which will need to be watered as natural rainfall is

noway enough to keep plants alive (as witnessed by many 'dead' patches around the suburbs on roundabouts and other stupid traffic control devices, e.g. Down the length of Ninth Ave.

## **PHONE COMMENTS**

- Pollock Avenue residents do not want an angled slow point. We want a cul de sac in Pollock Avenue. We already do not have enough car parking spaces as is, so any loss in car parking spaces is totally unacceptable. You are making us prisoners in our own homes with these turn restrictions, these closures are totally unacceptable. We will not be able to turn right onto Payneham Road due to congestion, so how are we to travel south? Sending us into Payneham Road and then Addison Avenue via Broad Street is not acceptable. Why not close off Beasley Street and allow buses only?
- Why not shut Pollock Avenue as a 'no through road' instead? You are currently pushing many people onto a narrow street, it is not a very good idea. Pollock Avenue is already too narrow, we do not need another slow point there. Majority of units at the east side of Battams Road only have one parking space - many park on street, where will they park now? I strongly want a street closure at Pollock Avenue and Broad Street. You are caging and punishing us. We are tax payers and it is not acceptable. I have a video of flooding in Battams Road and the median will make this worse. We also have gum nut problems with existing trees and have to clean them up. I want my street to be open

- so I can turn wherever I like. I do not want the pedestrian 'thing'. Between Pollock Avenue and Dix Avenue there is a mass of units and bin night is already a nightmare - any loss of parking is not acceptable. Closing existing right turn access is simply wrong.
- I do not support a slow point in Pollock Avenue, we want a street closure instead. We did not receive any correspondence on this project in 2022, entire Pollock Avenue was excluded from consultation in the past. We have not had a voice in this and do not support this proposal. Consultation drawings do not show tree removal, this is an important point. Every resident in Pollock Avenue co-contributed to tree planting, so it is our asset. There is a feeling that this is not just a community asset, it is our asset that we invested in. The information that was supplied to us is not sufficient. The documentation level is low. We are concerned for the lack of consultation, for not replacing of trees in like for like, after making us pay for the asset, for giving us an asset that we do not want, for making us travel too long, therefore adding to rat running in the area. I have an absolute concern for what has been proposed. There is no clarity about the project - people do not understand it. The impact has not been highlighted to us.
- Pollock Avenue we paid for our trees, we paid for these trees as part of the beautification project. They could not put them in on the opposite side because of Telstra cabling. The trees are now fully mature. The one in front of our house is now mature, we waited for them

to grow for a very long time. The trees on the northern side were meant to be replaced. On the southern side – fully mature crepe myrtles. On the northern side - we were told Council has run out of money to replace the trees. The community will oppose any tree removal. If anything, we want new trees on the northern side to match the southern side. We already lost parking in Pollock Avenue, now we will lose more parking and trees - it will not be supported. Each house paid around \$100 towards the tree planting, it was around 20 to 25 years ago. The Council put the trees into the road because of Telstra cables, not to traffic manage. Maybe Telstra cabling is now not in use on the southern side and the trees can be relocated back to the verge. We want the same trees on both sides to create an avenue feel, we want the look and feel of an avenue.

# **BATTAMS ROAD**

## **SURVEY COMMENTS**

Presented by generalised topics/categories in alphabetical order.

## Congestion and access

- I. I have concerns about being unable to turn right onto Battams Road from Pollock Avenue. We regularly turn right onto Battams Road to visit nearby friends and family and to go to the local cafes/shops/bakeries in the area. Is the only workaround for us to go down Dix Avenue and do a u-turn at the roundabout on Battams Rd/Second Ave? 2. I also have concerns about being unable to turn right into Pollock Avenue from Battams Road. We are encouraged to return to our home through the entry on Payneham Road and Battams Road (which we do every day), as opposed to using First Avenue or the River St/Beasley St entries, but now we will have no other alternative but to drive past Pollock Avenue to do a u-turn at the roundabout and come back, is this correct?
- A 2.6M width median strip is too wide it will prevent me from safely reversing out of my driveway as there is a stobie pole right on the driveway boundary. Rear wheels of my vehicle will mout the kerbed median.
- Absolute madness, you have blocked all Right Turns onto Battams Rd. and have/will severely disrupted how locals can access there properties. This will impact any semi trailers and heavy trucks that need to deliver goods into building sites, etc. There seems to be no proper thought

- put into this traffic control remodeling. You will destroy our neighborhood area and probably devalue housing properties as well if you go persist in going down this rout.
- Absolutely disagree with the proposal as the person I visit on Battams Rd will be impacted. By making Battams Road effectively a one way in each direction without the options for crossing across the road from either side, greater congestion will occur. The proposal does not stop people using the area or speeding at peak hours. It simple changes where the traffic is diverted. The proposal is moving the problem solving it.
- Access into driveways for larger vehicles such as vehicles with trailers will be much more difficult. The second avenue roundabout will become significantly busier with residents along Battams road needing to use it to access their side of the street rather than turning directly into their property. You will be funnelling much more traffic down second avenue. I feel that traffic on Battams road will also become busier as residents now need to travel on both sides of the road to access their properties using either sixth avenue or second avenue roundabouts to turn.
- Again I like the median strip but it will change the dynamic of the traffic in some negative ways. Residents on either side of Battams Road will end up on the incorrect side of the median strip and need to do U-turns around the median or will use other streets to travel so that they arrive on the correct side of the median adding new traffic to some side streets.

- Battams Rd residents won't be able to turn into their own driveways from left to right. Ultimately this is not a solution, it's a problem!
- Battams Road is an important access road for Marden, Royston Park and Saint Peters residents. Reducing the traffic connectivity between Payneham Road, Lower Portrush Road and Stephen Terrace will create captured suburbs and add to the access problems for residents and other services.
- Extremely underwhelmed with the proposal of a medium strip running all the way down and not been able to turn right into our property or exiting right from our property ever again!
- From the design we would like clarification to the following are you suggesting that we will have no access to our own street from Battams Road from First Avenue or Turning Right from Battams Road into Pollock Avenue ?? would we also be correct in saying we are unable to turn right into Battams from Pollock Avenue. We dont beleive either of these restrictions into or from our own street to be acceptable.
- Having solid median strips where roads intersect with Battams Road means that local residents will have to travel further to access their properties. It will increase traffic levels in other streets.
- I am alarmed at the proposals for the southern end of Battams Road, which are designed to calm through traffic but completely overlook the needs of residents of the southern end of Battams Rd as they go about their normal business. There is a particular problem for

the approximately 50 units located at 12 - 20 Battams Road, which lie on the eastern side of Battams Rd. between the First and Second Avenue intersections on the western side. Under the proposed plan we will be required to turn left onto Battams Rd. but where do we go then? Turning right into Payneham Rd is a highly dangerous manoevre in smaller vehicles at most times of day and completely impossible during busy periods. The problems are the speed of traffic along Payneham Road, limited and unpredictable breaks in the traffic and very poor visibility to see the oncoming traffic streams which must be crossed. The level of danger is such that I stopped attempting this manrovre two years ago, and instead make a right turn into First Ave followed by a left turn into Lambert Rd which has traffic lights at the Payneham Rd intersection. This manoevre will be impossible under the proposed traffic management plan. It was suggested that I should instead turn left into Pollock St, left again into Broad St, left yet again into Dix Ave, and left once more into Battams Rod before finally turning right into 2nd Ave! This involves circumnavigating one of the largest blocks in the immediate area three or four time a day as I go about my normal business. This imposition is far in excess of the demands that will be placed on other drivers - most of the 'rat race' traffic proceeding south along Battams Rd has the opportunity of turning right into Second Ave (or perhaps First Ave) and presumably mostly needs to do so only once a day.

I am concerned it will make it pretty impossible for me to back my caravan into the driveway

- with the cement island being in front of my driveway, but am happy with the safety impact the changes will make.
- I am not opposed to landscaped medians (multiple) along Battams Rd but cannot see the purpose for one long, continuous median, without left and right turning breaks.
- I am opposed to the current recommendations for Battams Road as people in the avenues are being punished for where they we live. I am all for slowing the flow of traffic down Battams Road towards Beasley and River Streets but would like to see slowing down measures and not cut off measures. In the quest to stem the flow of traffic, the plan will create more traffic for 6the Avenue and 2nd Avenue. Instead of diverting traffic away from Beasley and River Street, you are funnelling the same traffic through different streets with the same resultexit onto Lower Portrush Rd. How is stopping residents from Royston Park turning right onto Battams Rd decreasing the traffic flow? The aim of this proposal is to stop flow up and down Battams Road, Beasley Street and River Street and to stop the rat racing but that is not will occur because the congestion will be felt by residents in other streets proposed. The move is not a solution but a change of direction with the same outcome.
- I do not agree total I4 build out-landscaped to be added on the Battams Road. I think too many build-outs could not only cause the local traffic problems, but also bring quite nuisance to local residents. I disagree the median-landsaped to be built on battams road, which will narrow the

- battam road and reduce local resident's car parking space, in particular, those who lives near the unit blocks, or who need to hire a heavyduty vehicle for house building, renovation and other build works. The median-landscaped could also affect the local traffic in particular during bin collection time and peak time every day. As such, I only prefer the median to be painted.
- I object the traffic management proposal for battams road because ultimately it won't be a solution but a problem. resident also won't be able to turn into there driveways from left or right.
- I really am not a huge fan of this myself because it will make more traffic banked up.
- If the outcomes achieved in neighbouring street (St Peters Street) could be replicated this would be a great result however not at the expense of Pollock Avenue residents being unable to continue city bound movements from Pollock Avenue to First Avenue.
- It is ridiculous! Battams is too narrow to have a medium strip AND cut outs. It is a main access road for residents and restricting resident's ability to turn right onto Battams is nothing short of blind-sidedness. We should be able to access all adjoining roads freely, without having to clog up roundabouts to just turn around to get to the other side of the road. There are too many units at the top end of Battams with many cars and rubbish bins. Residents need parking access and traffic needs to flow freely. What is planned will cause a great deal of conjestion and frustration for rate payers!

- It will be very slow and how will this affect traffic coming out a the top with the increase of housing in the area more and more traffic will be required to find a way out.
- It's outrageous that most residents will not be able to turn right onto Battams Road. Going from Grivell Road to Fifth Avenue (a regular route to town) will require me to go via Caleb, Sixth, and Gilding every single time. Inconvenience for locals to solve a minor problem. Will also push a lot more local traffic onto Sixth and Second Avenues.
- NO I have an elderly parent and if he need an ambulance fast and traffic is heavy along Battams Road the ambo is going to be longer. Battams Road is a busy road on week days I have to leave earlier for work to get throught the traffic jam NO
- No don't do it because it will be extremely inconvenient especially for my elderly grandfather who often needs an ambulance and it will be hard for the ambulance to come through.
- No landscaping? Lived at No. 8 Pollock Av since 1988 never turn left at Battams Rd to use Payneham Rd. Too Dangerous.
- Not happy about median strip along Battams, especially making it impossible to turn right from battams onto River st. As a resident its my way out to work. Using Addison will cause build up at corner of Broad & River, a blind corner... dangerous outcome
- On an individual property level, the ability to not be able to make a right turn into my

- property (travelling east on Battams Rd) nor being able to exit my property to travel in an easterly direction on Battams Rd is restrictive and something that will affect me (and the other three driving residents in my household) on a daily basis. It will mean an inconvenience and the need for me to rat run through side streets to access my property, which in turn will potentially set of similar issues and concerns from those residents. I also have a camping trailer which I back into my property which will now be a higher level of difficulty and with little margin for error. Previously I was able to go straight across to my neighbours driveway and reverse in with ease and even if at first I wasn't initially successful, I wasn't restricting or blocking anyone as I had space to get out of the way if needed. No matter the level of skill, I feel this task is now significantly more difficult. Lassume the issue is centered around River St. and Beasley St, perhaps the residents of those streets would like to see some action taken and there is merit in that as a former Beasley St resident (now Battams Rd resident) however my specific observation as it pertains to my personal situation is that once the median strip extends beyond 7th Avenue the rat running issue is dealt with and therefore no need to extend physically to where its proposed.
- Over the top, I don't want to cut off turning right onto River and Beasley from Battams road (Coming from the South of Bantams Road).
- Please consider the large scale maps of the area and note that there are some 40-50 units crammed together at 12-18 Battams Road.

- We need a viable route to access Payneham Road and Battams Road itself. Such routes are not available on this plan, except by circumnavigating the largest block in the areaoften several times every day.
- Quote from the letter to residents 12/2/24 regarding previous consultation 2022. "The feedback identified that road closure devices were NOT SUPPORTED BY THE MAJORITY of the respondents". A median strip across an intersection is not a "landscaped island" IT IS A ROAD CLOSURE DEVICE. EVERY side road in this proposal will be substantially blocked except Second, Sixth and Ninth Avenues. THIS proposal ignores community feedback and is NOT a solution - it will be a problem itself.
- Really bad. People can't turn into their driveway, shops will lose their parking, and I can't turn into my own street from the left. Hate it!
- Resident parking both sides, bike lane both sides plus rubbish bins. Landscape median strip may look pretty but residents will not be able to get out of there driveways Movement of traffic both directions will be difficult.
- Restricted access to Beasley Street for residents exiting the suburb to the East - Turn right from Battams Road into Beasley Street should be allowed given the other traffic mitigation you have proposed. This only penalises rate paying residents and will divert traffic into Pollock Avenue and Broad Street.
- See above- way too many blockages.
- The blockage of side strees is very problematic by intention, but very inconvenient for the poor

folk living here. The inability to turn off/into River and Beasley will likely push through traffic onto Caleb and Tippett Sts, which are small and not suitable or safe for the increased. To rat run from Vale Park area to Payneham/Stephens Tce, Beasley - Broad - Dix - Battams - 2nd Ave remains essentially unobstructed.

- The installation of a significant median strip to the centre of Battams rd will impact resident's ability to turn right and exit the suburb in the direction of Lower Portrush road. The inability to turn right along the length if Battams rd is the largest concern I have with the current design.
- The landscape median strip all the way along Battams Road seems a little bit excessive and quite annoying if you needed to access properties on the other side of the road to the one that you are travelling on.
- The median strip proposed will not allow residents & emergency services to enter Pollock Ave via Payneham Road. EG turning right. In addition to this, it is important that us residents & emergency services can turn right onto Battams Road (from Pollock Ave) and also cross over into First Ave as well. - Proposal not only forces Pollock Ave residence to use Broad Street to travel North, but encourages general traffic to use Pollock Ave to access Battams Road via Broad Street. Please keep in mind Pollock Ave has heritage listed homes & is the NARROWEST & SHORTEST street in the proposal - The proposal indicates a reduction in parking, whether it be intentional or due to the reduced lane width. Please reconsider this: 1. My husband drives a truck for a living, which
- uses both Battams Rd. Pollock Ave & First Ave. 2. With numerous units located on Battams & Broad Street, parking to date has also been an issue, especially on bin days where the residents are forced to put their bins on the road, causing hazards for drivers, pedestrians & cyclists. The proposed median strip encourages extra traffic to use Second Ave round about. therefore naturally increasing the traffic flow for Second Ave. A street which leads directly to East Adelaide Primary School. Sixth Avenue round about will also be congested with extra traffic due the existing bus route & the median strip naturally forcing drivers to use avenues linked directly to round abouts - Battams Rd continues onto 9th Avenue. Has the Christmas Lights been considered in this proposal, given it's easily one of the busiest streets in Adelaide for the month of December & January. - The proposed median strip may pose a flooding risk to properties. Video footage has already been provided to Rob Bria of Lambert Road flooding due to excessive rain, something which seems to be occurring far more often in winter. By installing a median strip, this will evidently reduce the road surface level for water to disperse and be forced to travel up against and on the footpath into ones properties.
- The previous plans indicated that we would be able to cross Battams Road from each of the side streets. This appears to no longer be the case, however there is no reasoning provided for why removing the ability to cross is justified. There has also been a Uturn facility marked between Blanden and Beasley, however for the width of the road and the size of the median

- strip, turning here will either be dangerous, or difficult for most vehicles.
- ▶ The proposals for Battams Road are simply outrageous! Under your proposal, all traffic from and to Lower Portrush and Stevens Tce will have to go through two round abouts. This includes all residents of the area, with Battams Road residents severely restricted with access to their properties. There is no need whatsoever for a median strip the length of Battams Road - this is just ridiculous! To gain access to our property from Lower Portrush Road, we will have to make our way through the round about, down 6th Ave to Hooking, and then on to Ninth Ave and around to Battams to get home. Conversely, coming from Stevens Terrace, we would similarly need to traverse various roads to get to Ninth Ave and then home. I have a motoring hobby that involves a car trailer which I need to reverse into our property, The proposal for Battams means I will not be able to undertake this activity. What do you expect me to do? Given these measures are supposed to be for the benefit of all Marden, Roysten Park, Joslin and St Peteres residents, what proposals are planned for anywhere other than Marden - seems to be very selective so as not to upset the "elite" suburbs and let the Marden end take the brunt of of inconvenience and restricted property access.
- ▶ The proposed median strip is both excessive and unnecessary to the stated aims of this project. The negative impact on residents is massive. We will not be able to access our home when returning from Lower Portrush Road without

making a left turn and going in the opposite direction from River Street to access the Sixth Ave roundabout to turn around and come back along Battams Road to get to our house. Everyone who lives in or uses 7th Avenue or 9th Ave and is returning home or going out along River Street will have to do the same. Every one who lives between 88 Battams Rd and River Street will also have to make a U turn in front of 90-92 Battams road, rather close to traffic coming around the corner out of 9th Avenue, to access their house. Anyone who comes out of 7th avenue will need to do a U turn in front of 90 -92 to access River street or to access their homes if they live between 9th Avenue and Sixth Avenue. A lot of people park in front of our house (92) to access the linear park which could have people doing their U turns even closer to 9th Avenue. In case you think a no U turn sign at the end of the median strip will fix this problem it won't. Without a U turn there people will be doing them in 9th Avenue instead because there will be no other way to get home. Unless you expect them to get home by driving along 9th Ave to the round about at Lambert and 9th and drive around that as well and then double back again. Everyone who lives on the Royston Park side of the street will have to turn left going in from River street and go around the round about at 6th Ave and double back to get to their house. All this extra travel up and down the road makes Battams road at the western end busier and more dangerous for everyone including the many pedestrians who walk down to the river along here and cyclists. There will be similar issues for residents at the Eastern

end who will need to do the same sorts of doubling back at the 2nd Ave roundabout. The median strip will prevent people from backing trailers and caravans into their property. We occasionally have a need to park our camper trailer in our front yard when preparing for a holiday or returning home. We have had garden maintenance people needing to back trailers or trucks into our driveway. IT WILL NOT BE POSSIBLE TO DO THIS for anyone who lives with the median strip in front of their home. To get the right angle you have to use the full width of the road. What will happen when electricity maintenance trucks, tree trimming trucks or road works trucks are at work and need to close half of the street? These are all things that regularly happen. Currently everyone slows down and goes around them because the only thing to navigate is a painted white line. The median strip will mean the whole street will need to be closed while any of these works occur and the tours will be complicated because of the barrier to accessing other options created by the median strip. What happens when the rubbish is being collected every week? Anyone who is on their way to work or a school drop off will have to stop and start and crawl along behind the rubbish truck until they reach one of the two round abouts because they will no longer be able to pass the stationary rubbish truck or turn off at the other streets. These situations are clearly untenable.

▶ The proposed median strip is going to severely restrict access to Battams Road travelling east, from third and fifth avenues.

- The proposed works appear excessive. The purpose to decrease outside traffic should not cause residents difficulty in navigating where they live. As a resident I am against this plan. I've had to visit places with road impedances than this and they were always frustrating, so the idea to go beyond is negative to me.
- ▶ The whole proposal for Battams Rd seems far too excessive. Any traffic, especially residents, would be stuck on one side or the other, having to travel very far in the opposite direction before they can turn around to cross to the other side of Marden. There's also minimal room for parking for customers of the retail area or visitors to local homes. This could easily lead to road rage issues. Having another raised area further up the road, or a slow point like on the side streets should be sufficient rather than such an excessive change as its proposed.
- There needs to be adequate provision in the landscaped median strip access for residents to turn into their driveways or this will push more traffic around other smaller streets and load up the Second Ave round about. For example [for travel from the east end of Battams Rd] we would not attempt to cross Payneham Road to travel to the city (safety reasons), we would currently travel down First Avenue however would now go around Pollock Ave, Broad St, Dix Ave to then go down Second Avenue. Many others along this section will do the same (number of units with lots of cars) Also if we come down Battams Road from Payneham Road we need to go to the Second Ave round about to come back to access our driveway.

- Medians with no breaks will also impact the ability to back trailers etc. into driveways. It is not fair we are restricted with access.
- This is a disaster and complete overkill and waste of taxpayer funds. Current proposal will restrict residents access in and out of their properties In Royston Park. Main issues to be fixed/amended - not being able to turn right from Battams Rd into River St - not being able to turn right from First Ave - Third Ave - Fifth Ave into Battams Rd. Battams Rd needs more access points and should not be blocked to residents as currently proposed.
- This is a total disaster!!! The volume of traffic travelling down Battams Rd, even at the busiest time of the day would not necessitate any changes. As with River St. traffic going up and down Battams Rd. invariably travels within the 50KPM speed limit.
- This is a very ill thought out process. I am a civil engineer and I cannot believe this proposal. How does traffic congestion become fixed through the diversion from 6 streets to 2 going into the avenues and I onto Addison Avenue? By forcing residents towards the two roundabouts to turn back up to go towards Payneham Road this is only going to lead to more traffic congestion and increase the risk of accidents due to the volume of traffic banking up. Furthermore if the proposal is to reduce speed how is stopping people from turning right from Royston Park onto Battams Road going to fix this problem? To slow speed implement speed bumps. To inhibit numerous residents solely for those on River Street is a severe injustice to the numerous

- residents in the area. The other issue is people will still turn off Payneham Road to Battams Road to reach Lower Portrush Road and do you believe by limiting their approach to two streets this will stop them? Does this mean St Peters Street will be closed for all residents to go onto Stephen Terrace? I believe this no right turn from the avenues to Battams Road will only lead to more traffic build up and stress and this idea should be scrapped immediately.
- This is an overkill. Why so many so close together? Don't agree with anything being required from River St down to Ninth Ave especially that proposed around Seventh Ave. This will cause issues when turning right onto Battams from River St. The cars are already going slow as they have to stop at River Street before slowly turning. So why is there any need to add restrictions designed to slow a fast vehicle?
- This part of the proposal is a confusing mess to address because some positive ideas are mixed in with downright awful and dangerous ideas. We must address these as a single response in this form so I will try to break it down as much as possible. ZONE 1: BATTAMS RD WEST I am in SUPPORT of kerb protuberances placed to create side friction. These are the least worst aspects of the proposal (#IA and #ID), noting this infrastructure is being proposed without any evidence from the reduced overall neighbourhood road speed from 50kph to 40kph, and therefore may be not required. I would prefer to see NPSP pause this investment until we have evidence of their

need. I recommend STRONGLY AGAINST the proposed central median (#IC) for multiple reasons. This median creates many risks that should be addressed in other ways, notably a testing of the 40kph speed reduction before any such extraordinary works are undertaken. Note that if #IC does not proceed, then #IE (gaps for cyclists) is not required. OBJECTION 1: The landscaped median strip proposed for the length of Battams Rd will funnel all current traffic travelling in six separate Avenues into only two Avenues (Second and Sixth). That's a threefold traffic increase for residents in those two Avenues and a loss of amenity and likely impact on property values. It would be more logical to split the traffic across a number of Avenues so each has a low number of vehicles rather than creating two Avenues to be higher density traffic corridors. OBJECTION 2: The following right hand turns are all prevented with the Battams Rd plan, which will cause frustration for local residents like myself who are not speeding but can no longer travel through the area. 1. No right turn from River St into Battams Rd 2. No right turn from Battams Rd into First Ave 3. No right turn from Battams Rd into Third Ave 4. No right turn from Battams Rd into Fifth Ave 5. No right turn from Battams Rd into Seventh Ave 6. No right turn from First Ave into Battams Rd 7. No right turn from Third Ave into Battams Rd 8. No right turn from Fifth Ave into Battams Rd 9. No right turn from Seventh Ave into Battams Rd 10. No right turn from Grivell Rd into Battams Rd 11. No right turn from Beasley St into Battams Rd 12. No right turn from Blanden Ave into Battams Rd 13. No right turn from Dix Ave into

Battams Rd 14. No right turn from Pollock Ave into Battams Rd 15. No straight across from Pollock Ave into First Ave ZONE 2: BATTAMS RD RETAIL AREA | I recommend STRONGLY AGAINST the median strip (#IB) for the reasons provided in the Battams Rd West response. I am in SUPPORT of kerb protuberances placed to create side friction (#IC), noting that NPSP Council should pause this work and wait for the outcomes of reducing the speed limit to 40kph, rather than investing in unnecessary expensive work that delivers no additional value. ZONE 3: BATTAMS RD CENTRAL I recommend STRONGLY AGAINST the median strip (#IA) for the reasons provided in the Battams Rd West response. I am in SUPPORT of kerb protuberances placed to create side friction (#IB and #2B), noting that NPSP Council should pause this work and wait for the outcomes of reducing the speed limit to 40kph, rather than investing in unnecessary expensive work that delivers no additional value. ZONE 4: BATTAMS RD EAST Trecommend STRONGLY AGAINST the median strip for the reasons provided in the Battams Rd West response. I am in SUPPORT of kerb protuberances placed to create side friction (#IA and #2A), noting that NPSP Council should pause this work and wait for the outcomes of reducing the speed limit to 40kph, rather than investing in unnecessary expensive work that delivers no additional value. Specific to #IA, a number of recent Council modifications to roadways have left insufficient room for garbage and recycling trucks to operate successfully in our streets. A number of new kerbs, medians, irrigation systems,

- and roundabouts have all been damaged because they simply are not wide enough to accommodate the large trucks that travel these streets each week. This is increasing costs to residents for constant upkeep so NPSP needs to consider large vehicles. Removal of the central median will protect the proposed rain garden.
- This would majorly slow down the whole road and make this whole road a much longer journey. I would support the addition of 1-2 buildout but the current number would majorly slow down the road.
- Totally against the idea of a median strip down the road as I think this proposed solution is worse for residents' amenity than the original problem. For example, residents living on the city side of Battams Rd between 2nd & 5th Avenues would have to drive down 5th Ave to Lambert Rd to get out on to Payneham Rd. There are many other potential bottleneck problems, including tree trimming trucks, garbage collection trucks and any other Council activity requiring trucks in the street.
- Totally against the proposal for Battams Road. I live in the area and will be unable to access the streets that I want.
- Utterly opposed. We usually need to reverse out of our curved driveway which we consider will be made much more difficult with the median strip and the island proposed. We will be restricted to one way of traffic flow (ie. toward ninth avenue). We almost always drive the other way to River St, Payneham Rd or Sixth Avenue. We hve no concerns with current traffic flow or

- behaviour. Sure there may be the odd person speeding but it is not at problem levels. Overall the battams road plans will cause congestion and frustration at trying to get in and out of our home. something we do now with ease. We have always like the wide street with ample parking. the plans will also add to traffic flow past our residence as it will force traffic toward and from ninth avenue when it otherwise would have entered or left Battams road further south.
- We need to be able to turn right in and out of side streets like Beasley Street. ohrtwise residents will be doing lots of U turns.
- We object to the continuous median landscape. We believe it will significantly increase congestion at the 6th Ave roundabout as cars can not turn right coming from Payneham Road. Access to our property when towing our caravan will be extremely difficult.
- We support efforts to reduce speeding on, and beautification of, Battams Road. However, we do not support the proposal as outlined in the information pack. The negative effects of building a solid, landscaped median eastwards past our driveway (5 Battams Road) include: a) it will make it impossible for us to pull into our driveway when driving eastwards on Battams Road from First Avenue; b) it will make it impossible for us to pull directly out of our driveway and drive eastwards on Battams Road towards Payneham Road; c) it will make it difficult for us to pull out of our driveway safely since this is already difficult due to reduced visibility when cars are parked along Battams Road near our driveway; d) it will make it

difficult for us to pull into our driveway when driving westward from Payneham Road, as there will be less space to make a 90 degree left turn to enter straight into our driveway due to reduced lane width; and e) it will make it difficult for us to park safely on Battams Road next to our house if the road is narrowed by the addition of a median stop. Any one of these effects by itself would be an inconvenience. Together, these effects would significantly reduce our access, safety and amenity.

- Whilst I like the idea of the median in principle, I strongly oppose the wholesale blocking of all right turns along Battams Road outside of the existing roundabouts. Residents in the eastern end of Gilding and Hooking Avenues, and the northern end of Third Avenue, will regularly need to turn right from Third Avenue onto Battams Road to reach Payneham Road. The Battams Road treatment will require these residents to detour in the opposite direction of their intended route, either to the Sixth Avenue roundabout or back to Lambert Road.
- Will be difficult to get your house if you need to turn across the road - will require travel a long way up to u-turn then return to your house. See note below re 'side friction'.
- Will be unable to turn right when turning in and out of the property.
- 2. The Landscaped Kerbed Median means that residents can only travel one way to enter their property, and one way when exiting their property. This will significantly increase driving distance, driving time, cost of travel (fuel), cost of

- environment (fuel consumption).
- How are existing home owners to access their properties? it may affect residents further down the road with constant U turns.
- I also feel for the residents who can no longer turn right into their own driveway.
- I believe the full length median strip down Battams Road will adversely impact all residents by restricting access to their driveways, increasing the traffic flows on Battams as residents navigate around the median. Many residents, visitors and tradespeople will be forced to undertake U-turns in front of 90 and 92 Battams to access properties between there and Addison Road. This is a particularly dangerous manoeuvre due to conflict with traffic entering from Ninth Avenue. The proposal will significantly increase traffic flows on Battams Rd due to this doubling back. Similar problems will apply along the length of Battams Road. The additional cost of upkeep of nearly lkm of median strip landscaping, and 24 landscaped buildouts on Battams Rd will. I believe, be an excessive drain on council resources, which should be spent in other areas, such as linear park maintenance. It appears that carparking for the café and other businesses will be significantly reduced by the 4 buildouts. I am very concerned about my elderly sister, who will be unable to turn out of her property to access First or Second Ave and the Lambert Road traffic lights. She does not feel safe turning right from Battams into Payneham. Her alternative is to drive up Battams to Pollock, down Broad to Dix, down Dix to Battams and do a right turn
- into Second to reach Lambert Rd. She already cannot access on foot her local bus stop opposite the Payneham Tavern due to the traffic on Payneham, meaning she must park near the Lambert and Payneham intersection to walk across to the next stop. The proposal creates a safety hazard, and greatly increases to traffic flow on Pollock, Broad and Dix Streets. There are probably 30 units adjacent to her who may be similarly impacted.
- I disagree with median strip. Limiting the ability to turn left or right from Battams is effectively closing roads off to residents. Its hard enough to leave our premises each day between 7.30 and approx 9am now due to the slow points on Nineth. Its a constant stream of cars but now its only one direction (morning then afternoon) but I anticipate with the changes it will be both directions each morning and afternoon. If we need to leave during this time we will have to put our vehicle in the street either earlier or the night before which is a ridiculous concept for rate paying residents.
- I don't support any blockage to right hand turns from any street/avenue into or exiting Battams Road.
- I object strongly to reducing a beautiful wide street by putting in a landscaped strip all the way down and especially blocking off access to all the streets. It is not fair on those people who live there. It makes it difficult to back out with trailers or caravans etc. I live in the area and to get to my home I will not be able to turn into any of the streets I usually do in order to visit friends etc. locally.

- No right turn into River street is an issue for locals!! The highest concentration of rate payers deserve the best access to River Street.
- Not keen on Battams Road median strip and the fact that as a local resident you can't turn left or right onto Battams Road. Would slow points not work along this road?
- Support landscaped median strip along Battams Road for amenity and traffic calming, but current proposal is over-engineered and looks very expensive. ABSOLUTELY DO NOT support blocking access to residential side streets (i.e. First, Third, Fifth, Seventh, River, Grivell, Beasley, Blanden, Dix, Pollock) using new median strip. These would severely inconvenience local residents simply trying to get to and from their homes.
- The biggest problem with your planned changes will have a devastating effect on those living in Marden who wishes to turn right onto Battams Rd. and anyone in Royston Park who wishes to turn right onto Battams Rd. as the only places they appear to be able to do this is at the roundabout at Sixth and Battams and the roundabout at Second and Battams. All other right turns will be blocked (other than, perhaps Ninth and Tenth Aves, but is not clear on your schematic). Together with that MOST access to and from River St. to Royston Park will be block. I live on Oaklands Ave. between Sixth and Seventh Ave. If I wish to drive to Lwr. Portrush Rd., which I do several times a day, I would travel down Oaklands Ave to Seventh Ave, turn right into Seventh, then turn right into Battams, then left into River St. Under proposed changes this

- would not be possible as I would not be able to turn right from Seventh to Battams, I would have to drive down to Ninth, unless you plan to block that as well. If I want to return home the opposite direction I will not be able to turn right onto Battams from River. If I go the alternate route I would drive up Oaklands to Sixth, turn left at the roundabout then turn right into River St., not possible under proposed changes.
- The proposal of a median strip for the majority of the road is going to cause issues for residents entering/exiting driveways and, depending on the width of the strip, will cause issues when trying to pass the multitude of parked cars on either side of the road.
- There is also another important consideration that council planning (in our opinion) should take into account, that is, the difficulty (with the new kerb protuberances), that our delivery trucks will have in offloading their goods into our businesses.
- What I do strongly disagree with/oppose is the lack of access to the streets which would be a great inconvenience to the local residents. One should be able to enter their street without travelling unnecessarily longer distances and inconvenience the resident by having to do U turns down the road. I'm not convinced about the large number of landscaped concrete curbs. Surely a narrowing of the road is sufficient. One would like to see traffic flow smoothly and enable residents to travel directly to their destination without adding time, extra pollution and added petrol costs to their journey.

- I strongly oppose the median strip which will also make navigating car movements difficult. The combination of that, the protuberance and the neighbours parked cars are going to make this very difficult, my wife finds reversing difficult so all these tasks will likely fall to me, the median strip will and mean we can only go one way and can't turn right into our house.
- The median strip is also a concern and hindrance across the supply driveway as the many delivery trucks and vehicles utilised by the tenants of the retail area, who will be unable to adequately reverse out of the supply driveway and therefore will impede on the median strip.

## Consultation approach

- Are neighbours aware of this inconvenience?
  A lot of the ones I spoke to have never had the chance to have their say, so who exactly did you consult? For the sake of clarity the council should be providing the results of their consultation as well as the report from the Traffic Engineer justifying this extreme use of residents Council Rates. To say that they consulted with "residents and road users" is vague & inconclusive.
- I'm very disappointed to have not been spoken to about this proposal. Again it would've been nice to have been consulted as you've stated you did in the area in 2022.
- We are concerned the survey relied up on is old and possibly flawed. What were the questions asked? it is one thing to ask an open question about something but quite another to frame it

in the context of if it is sufficiently concerning to warrant drastic action.

## Cycling

- A large percentage of the through traffic at this time currently enter the area from Payneham road and filters down through the Avenues to Stephens terrace. This proposal will funnel the through traffic down First Avenue (to avoid the planned management devices) and increase the risks to cyclists on Battams road.
- I strongly object to the proposals. The proposed solution is akin to using a sledgehammer to crack a walnut. Battams Road is wide, safe and easy to navigate for cyclists, residents and tradespeople. The proposed buildouts do little to narrow the street, but will force cyclists to move into the traffic zone to pass parked cars, forcing us to weave between the cycle lane at the kerb, and the traffic lane, rather than following a straight route outside the line of parked cars and out of the traffic. I believe it may increase the hazard to cyclists.
- Terrible. As a cyclist who uses this road to access the linear path this proposal is extremely dangerous. The bits sticking out of the side of the road for cross walks forces us into the middle of the road. The median strip will prevent cars from being able to safely overtake a cyclist. As a busy street already, this is only going to enrage \*some\* drivers and I am worried for the safety of cyclists in these circumstances. I cannot express how terrible of a decision this is. Especially when cars park on the side of the

- road, it will only force cars to wait behind cyclists or attempt dangerous moves putting cyclists at risk. This is an extremely popular cycling route to get from linear path to maylands, evandale, stepney and beyond.
- Any bikes travelling along the road with cars would be very uncomfortable in that thin lane
   there's no safe space for cars to pass with Im clearance for the whole road.
- Don't plant trees in the build outside that block views on corners like 9th Ave that make cycling dangerous. Surely a bike lane down to linear park would have beenva greater asset for the community.
- I'm concerned that this road will still be unsafe to cycle on, given the lack of separation between cyclists and parked cars, and the irregular width of the road. I'd prefer to see the road narrowed along its entire length, or a separated and protected bike path on the other side of parking.
- OBJECTION 3: Risk to cyclists A car travelling along Battams Rd will need to follow a bicyle for just over 700m to Payneham Rd (67% of the length of Battams Rd) which will pressure cyclists into riding into the area reserved for car parking (assuming no parked cars or bins). Cyclists are being forced around obstacles into the single lane of traffic approximately every 75-125 (~3-4 houses) and cars won't be able to move across the dotted line to provide the cyclist with one metre of clearance (because of the concrete median) so we can expect the distance between cars and cyclists to reduce, which increases the risk of collision and injury. The proposal states

- on-street parking is under-utilised and a single vehicle will be able to pass a broken down vehicle. I agree with this statement but it is not inclusive of the mix of traffic (cars and bicycles) using this road where cyclists need to veer in and out of the single lane to avoid landscaped kerb protuberances and parked vehicles and bins.
- The narrowing of the street will push cyclists into gutters or build-out gaps, then have to then pass parked cars, resulting in frequent swerving. This was raised at the meeting and we were told it wasn't an issue because cars would wait patiently behind slow bikes for the length of Battams road. This is so far out of touch with the reality of car/cycle interaction to be hilarious if it wasn't a clear safety risk. Drivers will not crawl along happily at 25-30kph, but will try and overtake with minimal clearance, probably yelling at the cyclist as they go. This makes a mockery of arguments that this is a safety initiative rather than just an ambience issue for Royston Park/Joslin residents.
- The proposals will also make Battams road less safe for cyclists because it will force them out into the line of traffic and there will be a lot of people doing a lot more turns and doubling back than what happens now.
- The street narrowing will also produce higher risk of injury and death to the numerous people, including myself, who enjoy a bike ride down Battams Road as there will be smaller room for maneuverability.
- Narrowing the road will make it much more dangerous for cyclists. At the moment cyclists

can ride on the pavement side of the white line so well away from moving vehicles and also not too close to people opening doors of parked cars.

## Design alternative

- As residents on Blanden Avenue, we encourage the installation of the U-turn facility between Beasley and Blanden Avenue so that we can access our property without having to drive down to the roundabout at Addison Avenue.
- Battams Road isn't wide enough to support a 2 metre median. Needs a roundabout at River and one at First and one at Beasley even though roundabouts aren't the flavour of the month, they are the best option when dealing with existing difficulties. I'm contacting the French and letting them know that the roundabout at the Arc de Triomphe isn't going to work.
- I disagree and I think what you have planned is over kill when a cheaper alternative such as a reduced speed limit would initial suffice.
- I think landscaped buildouts with single lane for cars will be more beneficial at Battams Road than landscaped median.
- I'm concerned that there is a lack of access from one side of the street to another. There are limited areas for u-turns and only round abouts on 2nd and 6th avenue. I would suggest a gap or round about opening at Beasley street.
- Install Speed Humps instead of all the Informal Pedestrian Crossings and Landscaped Build

- Outs. Make Median Strip only one metre wide and allow turning at side streets.
- Maybe the landscaped medium strip needs an extra break in it.
- The proposal is way over the top. I suggest starting with a few speed restriction changes and assess the impact. It's a long road and navigating the large number of devices proposed is going to be very inconvenient, restrictive and potentially damaging to cars. I suggest 3 or 4 buildouts along the road, not 15 as indicated. People need to live here and not all of us can walk so well anymore.
- The proposed 24 buildouts are way too excessive in number. A total of I2 would be enough. I would hope that Battams Road doesn't emulate the very poorly designed buildouts in Ninth Avenue. Apart from local drivers, emergency and civic vehicle drivers should be concerned.
- A simple solution would be to modify the median strip to allow right turns out of River Street but not right turns from Battams Rd into River Street. This would benefit many residents in Ninth and Tenth Ave, while still discouraging ratruns cutting off the corner between Payneham Rd and Lower Portrush Rd. A similar comment applies to the Beasley St-Battams Rd junction.
- \*\* Important to retain continued traffic access at intersection of River St. & Battams Road to allow both left & right turn onto Battams Rd. \*\* \*\* Otherwise roundabout at Cnr. Addison Ave. & Battams Rd. will become a traffic bottleneck which increases vehicle accident risks. \*\*
- A speed bump or two I can understand but there

- are so many additions.
- Alternatives such as speed bumps and angled slow point are much more cost effect to slow traffic but do not punish residents who live in the avenues nor bike riders.
- By far the best solution would be to allow a right turn from Battams Rd into First Ave. Alternatively the median strip between Second and First Avenues could be removed, allowing residents to turn right into Battams Rd and then left into Second Ave. This latter solution would also allow us to visit family and friends living at the northern end of Battams Rd, and to access Sixth Avenue and Stephen Tce enroute to the western suburbs without having to use the ungainly circumnavigation of the Pollocks Ave / Broad St / Dix St block.
- Extra roundabouts would be a better solution.
- For our portion of Battams Road, a much more effective, and probably cheaper, plan would be to install speed humps on Battams Road between Payneham Road and First Avenue and to install a roundabout at the intersection of Battams Road and First Avenue. A roundabout would be preferred over a solid median since a median strip would reduce our access and amenity.
- However there is a long stretch of road between 2nd and 6th avenues where it is not possible to u-turn or turn right onto another perpendicular street. This will be very frustrating for local residents. I propose a u-turn section at Beasley Rd, which allows residents more flexibility, but will not allow increased traffic for people driving

- down Battams wanting to cut through to the avenues.
- I am not against a narrower strip for example, 800 mm or so wide median strip down the center would be acceptable. I am totally opposed to blocking right hand turns on Battams Road. I like the wombat crossing near the shops but there needs to be three to four more along the total length of Battams Road and more "Flat top road Bbmps" along this section, with possible road narrowing. I would like to see Median strips at all T intersections to slow traffic and reduce speed around corners. A bicycle lane way needs to be clearly marked between the parked cars and the moving cars.
- I encourage the inclusion of a break in the median to allow right turns from Third Avenue to Battams Road. Additionally, River Street and Beasley Street are the logical exit corridors from the precinct that allow access to Lower Portrush Road, and these should be directly accessible from Battams Road in either direction. I strongly encourage the addition of "one-way" right turns from Battams Road into these streets to allow residents to reach Lower Portrush Road without excessive detours and rat-running through other streets. The treatment already prevents right turns into Battams Road from most of the southern access roads, which should do enough to discourage its use as a thoroughfare for nonlocal traffic.
- I think the total numbers should be halved, in particular, around the corners near Pollock avenue, dix avenue and blanden avenue.

- I would prefer to see a number of 'chicanes' along the road to slow down traffic without a major inconvenience to residents.
- I would suggest flat top road bumps or roundabouts similar to the one located on Battams Road/Second Avenue or a combination of both. This assists with slowing down traffic without partial road closures suggested for Battams Road and would not severely impact the congestion of Addison Avenue, which flows onto Sixth avenue. Nothing the intersection of Sixth avenue and Stephen Terrace is already a nightmare to negotiate during peak times.
- Much simpler solution is to not allow the right hand turn down Battams road from Payneham road between 7-9 a.m. Mon to Fri.
- One buildout at the corner of 1st Ave and Pollock Ave would suffice in this section and would slow down and deter traffic. One informal pedestrian crossing each at Payneham Rd and 1st Ave/Pollock Ave would suffice for this section of Battams Rd. instead of the 7 that are in the proposal. There is also no need for the 13 buildouts proposed for the corners near 5th Ave/Beasley St, Grivell Rd, 7th Ave, 9th Ave and near the corner of Addison Ave/Sixth Ave. which is next to the roundabout that is currently already there. All that is required is one buildout between Blanden Ave and Beasley St. which would serve to slow down and deter the traffic. along with the roundabout which is already currently serving this purpose and the corner of 9th Ave which is already currently a slow point. None of the informal pedestrian crossings are needed at 5th Ave/Beasley St, Grivell Rd, 7th

- Ave, or between River St and Addison Ave. An informal pedestrian crossing, not as close to the roundabout as shown in the proposal, between Addison Ave/6th Ave and Grivell Rd would suffice for this area of Battams Rd. Drivers will ratrun through Salisbury Ave and Broad St instead to avoid the devices, if a large number of devices are installed in Battams Rd.
- Please reconsider reducing traffic flow to one lane.
- Pollock avenue could be turned into a dead-end street at the Broad Street end stopping traffic from using this street as a thorough fare. I would prefer to see a roundabout on the intersection of Battams, Pollock and First Avenues as currently this is very dangerous intersection and traffic rules of giving way to the right are rarely followed.
- Put in a few roundabouts if needed to slow cars down but don't block my access. Once again you could just have a 40km speed limit.
- Roundabout corner of River street too.
- The alteration to the current proposal presented at the March 2024 community consultation of a U turn point between Pollock Avenue and Payneham Road is a step forward, however the blocking of Pollock Avenue at Broad Street would achieve a similar traffic flow outcome without impeding Pollock Avenue residents or existing city bound traffic movements unnecessarily to other parts of the road network ie Dix Avenue, Second Avenue. I could well understand residents of Dix, Second Avenue and Pollock Avenue all being disgruntled by the

- proposal as it stands.
- To enhance traffic flow, there should be gaps in the median where a street joins Battams Rd so that cars can turn left or right or go across Battams Rd.
- If necessary put in roundabouts but don't block my access to turn into these streets.
- If you are looking to block various entry points to some roads, then place a short median strip at those points, and leave the rest of Battams open for residents continued access to their properties.
- My proposed alternatives: 1. Use of light speedbump throughout Battams Road, similar to the ones used on Rutland Avenue at Lockleys. This helps keep the road wide, doesn't impact parking space, and encourages users to reduce speed. 2. If landscaped median are used (preferably not used), allow gaps for U-turns 3. If landscaped median are used (preferably not used), don't block off intersections at River Street and Seventh Avenue which prevents vehicles from turning right.
- Use evidence from your counterparts and place median strips that still allow residents to enter their street and implement speed bumps, simple as that.

## Effectiveness

This will not stop or reduce the traffic flow from Payneham road, but will create restructions for people who live here.

- Whiles the proposed traffic management solution appears to be a reasonable proposal, having lived on the street for 20 odd years and noticed a huge increase in traffic prior to 9am and then again 4.00 pm onwards, to the point where entering and exiting our driveway is now a challenge with the number of cars rounding the corner with total disregard. It is an accident waiting to happen. Dont believe it will curtail volume of traffic in the mornings only slow it down.
- There is no facts behind the proposal indicating that the design will have a positive impact.
- Also, as expressed, one of the reasons this was being done is to slow down traffic. That is nonsense as there is a roundabout directly on the corner of the shops that slows down the traffic in itself. We were also advised that you had a number of people agreeing to these changes, but, I, my partners and everyone we have spoken to in the businesses and customers and numerous neighbours, have never heard of these proposed changes or been asked to give feedback.
- Also, whilst the lanes will be narrower than the current Battams rd, I'd argue that the long straight stretches will still allow speeding between roundabouts and the 9th avenue corner - This is a regular occurrence on this stretch.
- Would all these extra barriers really slow rat racers? I think it will mostly affect the residents

#### General

Indifferent.

## General comments against

- A waste of time and money.
- I am totally against the proposal for Battams Road. The median strip at 2.6 m wide is ridiculous over large. It's a beautiful wide road, as are many roads in the Joslin/St Peters area. The current proposal is way too cluttered.
- I do not agree with the proposal.
- I would prefer no changes to the current situation.
- No change.
- Please do not put a divider down Battams Road! It is the broadest and safest street in the suburb it is a wonderful road home for me.
- Ridiculous!
- This is ridiculous and a huge headache for residents please don't do this.
- This street is one of the best streets in eastern suburbs. I totally oppose to the suggested changes, yes we, do have traffic issues due to cars parked on both sides of the street and only one car can go thru' but that's life! Let us not please do anything to make it worse and slow the traffic more than current. PLease do not change the traffic flow and we lose the charm of the street.
- Why so many slow points? It seems a bit of

expensive overkill.

## General comments of support

- Absolutely required to stop speeding and reduce or stop the rat run traffic from 2 main roads Payneham & Lower Portrush. Please please please implement this. This is a residential street that has become part of peak hour traffic, but the worst is its not only volume, is the speed of cars particularly between second ave roundabout and Beasly St. It's dangerous and quite frankly should not be part of a residential neighbourhood like this. I have lived here for 10 years and over that time the traffic has increase by at least 50%.
- Agree.
- All the traffic management proposals look appeasing and will reduce /slow down traffic.
- Battams Road seems to encourage highspeed due to the widrg and length of the road. Therefore this should reduce the number of cars speeding down the road. I currently have a problem with people visiting the café parking across private driveways. Providing the modifications to the road do not encourage further Parking across the driveway. I am happy.
- Battams road will benefit from the proposed plans as it still keeps the traffic moving but will slow down drivers as well as improve the streetscape.
- Brilliant for the whole proposal. The sooner its implemented the better. Considering the large

- amount of traffic. Most using Battams Rd as a shortcut to Portrush Rd, etc. and exceeding by far the speed limit.
- Can't wait to see the landscaping.
- Chops out a lot of Rat Running, yes, excellent.
- Excellent, well done!
- Excellent.
- Execellent proposal.
- Fantastic ideas.
- Fantastic- this will slow traffic, and stop the doughnuts.
- Fine.
- First Class.
- Fully support Battams Rd's proposal as well.
- Fully support changes. Peak afternoon traffic frequently results in near misses on the corner of Battams and First Ave with traffic rat running through the suburbs. The changes will also reduce observed hooning and traffic noise after dark.
- Fully support these recommendations. This roadway could mirror St Peters Street, St Peters and be a true delight and showpiece in its own right.
- Fully support. Anything to slow the vehicle traffic is a good thing.
- Generally happy with proposed plan including planted median traffic island along Battams Rd.
- Good proposal.

- Great way too many fast cars there.
- Great will really quieten the traffic in our street (Battams).
- Great.
- I agree with the proposed changes.
- I am happy with the proposal as traffic has become a lot busier and we are having trouble getting out of our driveway.
- I am in support of the proposals for Battams Road - at the end of First Avenue, which should ease the traffic and speeding currently occurring.
- I am supportive. I am in the Battams Road East section and still have concerns for the the speed coming from First Avenue to Second Avenue. I realise the roundabout neess to fit trucks but there is a disturbing proportion of irresponsible drivers who do not slow down as they approach Second Avenue. They speed. Also too many "shoot around" into Second Ave very dangerously disregarding pedestrians and cars coming from Second Ave. They also speed along Second Avenue.
- I am urging that these proposals are adopted in full, and that construction begins as soon as possible.
- I fully support this.
- I like the proposal as I believe it will help to make the road quieter for residents. Currently it is very busy with cars cutting through to Ninth Avenue & Stephen's Terrace I have to often wait for 6 - 10 cars to pass before I can back out

of my driveway, and the cue to turn left onto Payneham road is often 12 - 15 cars deep in the afternoon.

- I support proposal.
- I support the long garden bed median strip. This has the potential to enhance the street appeal, decrease rat-running, reduce the speeds, etc.
- I support the proposal for Battams Rd to improve traffic management and create a safe environment for cafe goers and those attending local shops
- I think it's fair and necessary. Especially with the recent pedestrian being hit on the roundabout. I totally support this and I love the idea of implementing more landscape that provide habitat for wildlife. I have been finding so many possums hit by cars. It's sad and hopefully this will help with that matter as well.
- In agreement with this proposal.
- Landscaping will make a big difference to the environment and calming measures will make it much safer for people out walking, particularly children and older people. Very supportive of proposal.
- Looks great support.
- Looks OK to me
- Lucky for them to get so much of your attention.
- Most definitely needed to stop the the crazy speed of traffic between 3pm-6pm.
- My daughter owns and lives on Battams. Even as a visitor who sometimes stays the night c as

- n say how much the traffic has increased. There is a steady stream of traffic and many vehicles travelling at speed.
- My wife and I fully support the proposed changes to Battams Road. We believe the plans are fantastic and greatly needed as they will prevent the use of First Avenue and Battams Road as a means of a shortcut rather than using Payneham Road or lower Portrush Road. It will greatly assist in the reduction of speeding and noise on our section of Battams Road. Whilst some residents may complain about the plans, we believe that they will be able to get used to the proposed changes. The proposed changes will greatly improve the amenity of the area and in particular our section of Battams Road and first Avenue.
- No comments. This is great.
- No issue.
- Overall support.
- Pedestrian crossings and traffic speed controls sorely needed and will result in better, more walkable and pedestrian friendly neighbourhoods. In favour of the changes.
- People drive far too fast along this road; and there are many more cars driving along here than there should be for the houses/ cafe, as it is a cut across/shortcut for Portrush Rd and Payneham Rd. I therefore support any strategy such as that proposed to reduce speed and throughput.
- Please start asap, cars need to be slowed down.
- Positive & very pleasing. Safer, less cut through

- traffic, thoughtful & beautifying landscaping.
- Probably a good idea.
- Provided the median is landscaped, irrigated and regularly maintained to remain green and attractive, this seems like a reasonable solution.
- Seems beneficial for slowing traffic...but the speedy part is between 2nd and 5th. Control of speed between 2nd to 5th would be adequate.
- Strongly support all the changes here to lower traffic speeds, discourage through traffic, and make it safer to cycle. Wombat crossing is a great plan to make that are more friendly to visit.
- Strongly support the changes. I am currently home full time - we frequently hear horns beeping and see near misses with cars driving through from first to pollock or turning right. It would also eliminate the issue of drivers being unclear whom is giving way to whom given pollock and first are offset.
- Thank you.
- ▶ The proposed changes would help prevent traffic using this as a cut-through to avoid busier roads, making it safer for riders and pedestrians.
- This is a sensible approach.
- This looks great! I'm looking forward to the landscaping which will freshen up the street in addition to slowing traffic!
- Very good.
- Very happy with this. It should effectively slow and reduce traffic on this road which will hopefully consequently help to reduce traffic

down First Avenue.

- Very supportive of the median strip on Battams Road. This is the most important element of the entire traffic proposal for the area. A median strip on Battams Road cuts off the 'rat running' problem at the source. By preventing access North-East to South-West across Battams Road, cars will avoid this area all together, as there will be significantly reduced routes between Stephens Terrace to Portrush Road and vice versa. The Wombat Crossings and kerb protuberances are also a significant benefit to reducing traffic speeds down Battams Road. which is a problem for residents. Supportive, in particular with regard to the Battams Road / Payneham Road entry. This intersection causes significant problems and regularly banks up (both on Battams Road and for those who try to turn right from Payneham Road).
- Very sympathetic design and minimal disruption to residents. Makes my family feel safer.
- West area treatment great adds to amenity of area and will slow traffic. Central and east treatments look they will deal with the issues.
- Yes.
- Good idea. Happy.

#### Inconvenience

- Appalling, will make the road almost unusable, which is your aim I guess.
- As a frequent commuter between Lower Portrush Rd and the NE end of Tenth Ave, the

- inability to turn right (into Battams Rd) out of the SW end of River Street will be particularly inconvenient.
- If an island was to be placed on Battams Rd, Traffic wouldn't be deterred from using Battams Rd. it's a cut thru street, a lot of people live on this road, consider the amount of units. When you make things stressful, people become idiots on the road, heighten patience, you create more problems, so let's get this right. Just add a few islands on the side of the road. don't restrict parking bec you create problems elsewhere. Ask the bus depot not to allow buses to use this road as a cut thru. I've seen ambulances in my street that park on Battams Rd, restricting space will create people to be stuck behind them, not thinking about cyclist! They'll need to ride in the lane with a car right behind them , think of a small child learning how to ride with a car right up them. Lastly, when you're driving towards a sun going down, on Battams Rd, you are actually blinded by the glare, if I'm coming to a stop bec I can't turn into my drive, god help me that I hope the driver behind can see my blinker.. So, everyone living on the right side of this road has to friken go in a side street to get back to their house or drive down 6th ave around the roundabout.. how ridiculous is that. you're causing more frustration than anything, I'm already wanting to sell my house so that 3 more can be built on there. I love the thought of slowing traffic, but I can tell you where half the people live that drive like hoons and that own that Harley, don't accept this plan bec the person who designed it doesn't even live in the area. I could go on, what is proposed isn't good..
- think more about it.. put a few islands in the sides of the road , enough Regards x
- I'm OK with the speed calming measures, but why is it necessary to prevent right hand turns onto Battams Road. This will significantly inconvenience local traffic by pushing it onto Lambert Road or Battams Road roundabouts.
- Please don't spend our council rates on making our lives harder.
- Residents of and visitors to properties on Battams Road would be extremely inconvenienced by the proposal to have a median strip with its restricted openings.
- Battams Road is a critical street for traffic flow, and I fear it would slow traffic and make the road hard to drive to the point of great inconvenience.

## Other priorities in the area

- ▶ Firstly I would be more concern about a group of men that I see walking our streets, homeless? / living in trust homes? they are drunk and looking to open our car doors as they walk Battams Rd in their poor state, swearing, obviously needing help, I feel for these people..
- You actually have no idea about planning and should focus on footpaths that have been uplifted and dangerous due to poor council planting decisions. Invest in better street lighting as it feels unsafe walking as a female or a teenager when the sun goes down.

## **Parking**

- I am the proprietor of a business in Battams Road] My current clientele is a mix of young and old with the majority being the older clientele, many of whom are now reliant upon walking aids and driver services, i.e. family or taxis. I am also required at times to assist the elderly to alight from and enter the vehicles. Should the council proceed with the proposed Traffic Management on Battams Road, it will affect us in two major ways: Firstly, it will reduce the car parking at the front of the salon to zero. Clients would then need to park a fair distance to reach the salon and those with walking aids will make it cumbersome for them. Secondly, those clients in need of transport will be unable to be dropped in front as they do now.
- Bad plan putting in so many wombat crossings will make have no parking for homes and shops. Cars will be forced to park in other side streets. Already more cars utes anf large 4wd parked on side streets harder to drive out of driveways higher risk not seeing people walking.
- I am horrified at the images of all the proposed measures, especially the median strip running most of Battams Rd length, which affects me and my family the most of all the proposed measures. They take away so much access to my own neighbourhood and so many parking spots for people to visit family, friends and the local cafe.
- I drive to the cafe and use the car parks out the front. I noticed these would be removed with the crossing which would be inconvenient.

- I frequently visit the cafe and use the carparks, i understand that these would be removed with the new proposal, which would make it very difficult for me to meet there.
- I visit the cafe frequently and use the carparks in front of the cafe. I understand that the crossing will remove these car parks which will frustrate many.
- I've been a business owner here for 9 years and loosing parking and while the proposed work takes place will impact my business as well as the others in the complex. Small business is hard enough without making things for difficult for customers to access.
- On behalf of myself and our next door neighbours: We are against the proposed work done to Battams Road especially on the West side where we reside. Following reasons: I. The Kerb Protuberances (IA) removes a parking space in front of our house - this is a significant inconvenience to our guests and tradesman.
- Please DO NOT add any crossings etc that would reduce parking spaces outside Marbella cafe.
- STRONGLY DISAGREE TO THIS PROPOSAL. This would severely impact on me attending appointments in the shops on Battams Road. Parking is already limited at times and this will make it even harder and more inconvenient for myself, other customers and visitors. It will also cause disruptions to residents as you will be taking away parking spaces and we will therefore need to encroach on their spaces. Money should be spent updating other areas within the catchment not this area that works

- perfectly fine.
- The loss of car parks will make it very difficult for me to take my parents/family to the hairdresser and then for a coffee. There is a lovely community feel that the shops bring to the area and making it harder to get to will not only kill business but the community will become less connected. It will also bring added pressure to the residents in the area.
- The number of median strips and build outs seem excessive - it this to model St Peters St? This reduces parking on an otherwise wide and accessible street, and will encourage people to make turns into driveways and in areas they shouldn't.
- This will take a lot of parking of this street that contains many multi car units.
- Too many build-out. They are going to reduce the number of on street parking spaces. Especially near the businesses.
- Too many car parks lost around Royston Park Café.
- We have been operating for 8 months and are just finding our feet as far as financial viability. We are extremely concerned any disruption to our business at this time would be very detrimental to our viability. Whilst we agree to slowing the speed of motorist along Battams road, we are very concerned we will lose valuable parking spots for our valued customers and businesses on Battams road.
- What is proposed is appalling and completely underestimates the demand for parking in

Battams Road. Visiting our daughter and grandchildren, who live in Battams Road, would be made difficult by this proposal, especially as I have mobility issues which would not be helped by a median strip. This is probably the worst traffic management proposal I have ever seen for NPSP, and I have lived in the area for 47 years.

- The wombat crossing will leave no parking for shops. Cars will be forced into other side streets.
- Another issue that affects my personal circumstance is the reduced parking capacity due to the kerb protuberances in front of [my property]. In my household of 6 people (4 current drivers and 2 in the near future) this is material notwithstanding my neighbours who already have 4 cars in use. One of the things I love about Battams Rd is it girth - I enjoy its visual amenity and it is ascetically pleasing to my eye. As a resident in the areas for 25 years and for record I am opposed to this particular proposal. I am also aware after discussing with my immediate neighbours on both sides of the road, that they are also opposed to this particular proposal. I do want to stress that I am in favour of efforts to either calm or slow traffic and/or reduce rat running but this solution could be taken as disproportionate to the issue.
- As well as this, removing parking from in front of the Retail area will redirect these cars to adjacent streets in front on neighbouring dwellings. A lack of parking to this retail area has the potential to drive customers away which would result in a loss of business.

- Concerned about the lack of parking for the shops on the corner of 6th Ave and it will be more inconvenient for us to exit and enter our property but worth it.
- How does this median strip impact street parking? there are a number of units with more cars than onsite parking. A loss of street parking will be a problem.
- I am also concerned that parking for visitors / ambulances etc will be limited for the residents along Battams road causing inconvenience. The Wombat crossing near the retail outlets its too large for the volume of foot traffic and I think will reduce the available parking for these shops far too greatly parking for elderly people visiting this precinct will be the most impacted resulting in them having to walk further or not visiting at all.
- I am concerned that on street carparking will be reduced.
- It is ludicrous that you are planning to do this as there has been no consideration on your part in regards to the detrimental negative affect this would have on the businesses in the form of taking away 6 onstreet carparks from in front of their business. Our tenants and the customers who use and frequent these businesses rely on these carparks to get into and out of these shops (some elderly customers need to park right in front, or be dropped off right in front, as they have walking frames or wheelchairs). There is already a very limited amount of on street parking especially as you have already taken away nearby parking on Sixth Avenue. These

- businesses rely on these car parks and in you taking them away will impact heavily on them.
- It will almost be for any parking on Battams with a median stop as designed. What will be the parking arrangements for customers of the shops on the corner of Sixth Avenue.
- Living near the Marbella cafe, I find it very annoying having cars park very close to our driveway. It makes it difficult to get out of our driveway. I wish the yellow lines would be further along from the driveway.
- Reduced amount of parking is also very undesirable.
- The cars will be forced to park on other side streets and bank them up. there will be no parking for the shops in the street.
- The crossing also grossly impacts parking for the patrons of the retail space. Of the limited parking for the retail space, this crossing will impact at least 4-6 vital car park spaces. Without these car parks, the tenants of the retail area will be greatly impacted as there are limited parking options in adjacent streets. This will negatively impact the businesses and also surrounding neighbours as patrons seek parking in other residential areas.
- The proposal indicates a reduction in parking, whether it be intentional or due to the reduced lane width. Please reconsider this: 1. My husband drives a truck for a living, which uses both Battams Rd, Pollock Ave & First Ave. 2. With numerous units located on Battams & Broad Street, parking to date has also been an issue, especially on bin days where the residents are

- forced to put their bins on the road, causing hazards for drivers, pedestrians & cyclists.
- We have 4 cars at present. One is usually pathed out the front where a protuberance is proposed. We will likely have to park two cars in driveway leaning when a car in the garage needs to used (every work day at least) I may need to move two cars to get that car out. Where will I park these cars while moving cars while moving them around. This will be very inconvenient and add time to my work travel time which is already significant (outer harbour). I also worry about my daughters who work late at night having to park further away.
- We have 5 adults in our household. We presently have 4 cars. At least I needs to be parked on street. The island out the front of our house will restrict parking. We have two young females in our household who work later hours and now may be required to park further from the house upon their return home. we consider this a safety issue.
- Also by placing build outs on Battams road this would give less car parks and they would then park in Pollock Avenue, reducing parks for the residents of Pollock avenue.
- Reducing the parking for the businesses on the corner of Battams Rd and Sixth Ave is unacceptable and unfair to those who provide services to the public.

## Pedestrian crossings

Due to potential for new driveway at 44

- Battams Rd, move the crossing to the other side of the existing tree.
- Definitely don't like the idea of wombat crossing opposite retail shops, need this space for parking.
- I agree with the crossing near the cafe & hairdresser
- I am one of the owners of the retail centre on the corner of Battams Road and Sixth Avenue, Royston Park. I STRONGLY object to the proposed wombat crossing and landscaped kerbed medians that will be placed directly in front of our shops. We DO NOT WANT or NEED this wombat crossing or landscaped kerbed medians in front of our shops, and including the driveway into our shops as people need to get in and out with no obstructions to be able to do deliveries and pick ups and we will strongly object to these coming into effect.
- I am opposed the construction of a wombat crossing adjacent the group of shops at 59 Battams Road. This wombat crossing will be a obstruction to anyone trying to access the shops in a vehicle/truck, limiting park space and access. Please provide findings/study, for the requirement of a wombat crossing in this scenario.
- I am strongly against the wombat crossing on Battams Road in the retail area. How will this greatly impact traffic when there is already a roundabout in such close proximity already slowing traffic around the area?
- I don't mind the Wombat crossing opposite the retail outlets.

- I support the Wombat crossing, excellent idea.
- Median strips and wombat crossings are a good idea.
- Seems a few too many informal crossings.
- Strongly against the Wombat Crossing. To suggest it is to slow traffic is laughable as there is a Roundabout within 5m of it which naturally slows traffic. Please provide the research around pedestrian numbers crossing in this area daily that suggest this crossing is required. The cost to construct something like this would well outweigh its value to the street.
- Suggest multiple wombat crossings along Battams Road, e.g. changing the proposed informal crossings between Addison ave and River Street, and the one between River St and Ninth Ave to wombat crossings.
- Support smaller pedestrian crossing near retail area, but further back from intersection (opposite cafe).
- Support the pedestrian crossings.
- Supportive of wombat crossing, and median strip. Kerb protuberances will reduce through traffic - great.
- ▶ The amount of wombat crossings proposed along Battams Rd is excessive. A few informal crossings are appropriate.
- Will the Wombat crossing be raised? Any additional signage need to be avoided as detracts from the amenity of the residential street scape.
- And the informal ped crossings on the steeper

- end of Battams Road may become a risk on pedestrians due to the geometry of the road.
- Beasley-Fifth & Dix-Second median crossings should be a wombat or zebra crossing for pedestrian priority.
- Happy for Wombat crossing on Battams Road near coffee shop.
- I feel it's a waste of money and totally unnecessary to put a landscaped median strip. If you are worried about the speeding why not add speed humps and just a normal pedestrian crossing. I think the wombat crossing so close to the roundabout is also unnecessary.
- Maybe a few too many crossing sections.
- Remove Wombat Crossing in front of shops and keep existing crossing closer to Addison Avenue.
- Retail area great except for the Wombat crossing - this seems excessive and not necessary given that the retail precinct is under utilised at most times given the tenancies. As residents for 23 years the retail / pedestrian demand probably doesn't warrant the expense bit of an overkill.
- Strongly support the wombat crossing as its an awkward intersection for pedestrians.
- The "retail" area is a small number of shops on one corner. The proposed crossing near Addison Ave is positioned immediately after a roundabout, again, creating further unnecessary congestion so that a few people can access a cafe.
- ▶ The wombat crossing proposed close to the

- business area on Battams Rd has merit, but I cannot see the sense in placing that crossing so close to a roundabout. This surely presents added frustration to vehicles leaving the roundabout into Battams and consequently compromising the safety of pedestrians.
- I am in SUPPORT of #IA wombat crossing to support increased pedestrian access to the shops at that location.
- I do like the addition of a pedestrian crossing near the cafe but I am concerned about the impact of so many build outs on reducing parking which already in high demand in this stretch of the road. The reduced access and car parking may have a negative impact on the businesses in this block of shops.
- It is unclear why there is a need for a wombat crossing on Battams Rd. I often sit at the cafe and observe that the traffic is not so significant as to make it dangerous or difficult to cross the road. Adding a wombat crossing so close to the roundabout will reduce parking spaces and increase the risk of accidents as traffic could bank up across the roundabout.
- Pedestrian safety in this area would be better served by a simple pedestrian crossing with refuge in the middle of Battams Road.
- The impact to shops and businesses with the raised pedestrian crossing directly in front of the shops is III conceived as shops generate the activity for people/ pedestrians. The crossing will change where pedestrian activity will be generated from.
- The proposed pedestrian cross over on the

- corner of Pollock Ave & Battams road (8 Battams Road) is positioned directly under a gum nut tree which we are forever sweeping to keep the surface safe. In our 28 years, we've witnessed multiples pedestrians slip on the gum nuts. We feel directing pedestrians to this specific point will increase the slipping incidences. We don't want the tree touched and / or car parks removed. It makes sense to have this pedestrian crossover relocated to 6 Battams Road so it's positioned directly opposite the opposing pedestrian crossover.
- ▶ The raised crossing in the retail area is probably the only potential reasonable section.
- The retail area wombat crossing and kerb protuberances are good additions and should increase amenity for this area.
- Wombat crossing at retail area is good.

## Scope

- I think it will be good to keep the verge from ninth avenue royston park up until 7th avenue royston park to stop rat running and people turning from those streets onto river street.
- The lane works at the Payneham Road junction must accommodate both left and right turn lanes - so traffic turning left is not held up by the long delays in turning right.
- Why is there only a plan for the area between lower portrush and battams rd - when the issue is between lower portrush and stephen terrace it seem we will be significant impacted compared

- to what is likely for the rest of the areas in future stages.
- Will the round abouts currently at the intersection of Second Ave & Battams Rd & sixth Ave & Battams Rd be removed? If so the new traffic slowing devices look good.
- If you stopped right hand turns from Payneham Rd to Battams Rd you will stop the "rat run".

  Problem solved!
- ONLY issue is the funnels at Sixth Avenue and Second Avenue. These should be off-set or additional rat-running prevention installed.
- The Council should also considering taking this traffic plan a step further by preventing a right hand turn on-to Battams Road from Payneham Road during peak hour traffic, as this causes significant traffic congestion on Payneham Road. There is only one reason why people would be turning onto Battams Road from Payneham Road during peak hour, and that is to 'rat run' through the suburbs.
- Payneham-Battams kerb radius to be reduced to enable room for compliant kerb ramps and reduce vehicle speed. Ideally Payneham-Battams would be a raised threshhold treatment to signify pedestrian priority to entering traffic.

## Speed limit

- Strongly support 40km per hr speed reductions on Battams Rd & the St Peters avenues.
- ▶ Too much car speeding on battams road. please put some 50km/hour speed limit signs on to

- remind people. Thanks you.
- Council need to confirm why implemention of an area based 40 km/h speed limit has not been implemented first to then assess the change in traffic volume and travel speeds.
- If the area speed limit were reduced the buildouts would be unnecessary.
- Please add a 40km zone.
- I would suggest a 40 kph speed limit would assist with calming traffic.
- Once again a 40 kph speed limit needs to be introduced.

#### Traffic relocation

- All you are doing is punishing the residence of Marden and Royston Park by implementing this traffic management proposal. Subjecting second and sixth Avenue to ALL the traffic is particularly unfair to the residents on these two avenues.
- Apart from 'U' turns over painted sections of the proposed median strip at the eastern & western ends and the existing roundabouts at Addison Ave, & Second Ave, in order to access from the South, entries to avenues on the northern side of Battams Road. This will affect the volume of traffic along this road in both directions and add danger to the many informal and wombat crossings.
- As above lazy drivers coming off Payneham Road will use the upper end of Broad Street instead.

- Don't think it's the answer. It's just going to divert the traffic to Broad Street and Addison Avenue.
- I am opposed to the proposed kerb protuberances, same reasoning as per above for Addison Avenue. I am vehemently opposed to the landscaped kerbed median which, in essence, is paramount to partial road closure. This proposed Traffic Management Plan will prevent most traffic using existing side roads from making right hand turns from either north or south of the median. With Addison Road having the only access to pass over Battams Road, or one of the only areas to make a right hand turn from either north to south onto Battams Road, this will definitely increase the traffic at this one intersection.
- The idea of landscaping appeals. However it will make it difficult for family living on different sides of Battams Road. It is the lesser problem of this whole issue and we will accept this inconvenience but we will not accept leaving Grivell Road open for becoming a rat run.
- The solid median will split the suburb and channelise traffic to Sixth Avenue and Second Avenue. Unsure of reasoning to channel traffic rather than manage access using all local roads.
  > With the design layout and treatment at Batam's there will be a shift of traffic to Addison Avenue. What volume of traffic will shift to Addison Avenue?
- The solid medians which are proposed for Battams Road will add a level of inconvenience to residents. For example, many of the residents living on the Portrush Rd side of Battams Road

will, when driving down Battams Rd from the Payneham Road end, be forced to drive past their house and do a u-turn or drive to a roundabout so they can get onto the other side of the road in order to access their driveway. - Why does, in some places, the solid median continue where one of the streets joins Battams Rd? For example, under the proposed plan if you approach Battams from First, Third or Fifth Avenue from the City, you will only be able to turn left y car onto Battams Rd. This will simply encourage more traffic onto Second Avenue where you will be able to turn left or right. The works are then likely to concentrate through traffic on less streets rather than spread the load across all streets.

- These changes will benefit everyone except for those on Addison and Sixth Avenue who will now get all the traffic.
- This is a ridiculous idea! Battams Road is such an important thoroughfare that by adding speed humps it will just force traffic to take alternate routes via side streets increasing the traffic in other areas.
- This is my biggest concern, I believe the work to be executed will send more traffic past my homes on Broad Street. I expect and will demand a full report that states as per the conversation I had with the engineer whom stated they do not believe more traffic will come past my home. As such I have been recording all traffic movement past my home and I will use information as a base line to seek reparations due the loss of property value, I will engage in what ever action is required to ensure my family

is not at a loss. We already have MAJOR issues with excessive parking, I WILL DEMAND A WRITTEN STATEMENT WHICH IDENTIFIES AS PER THE ENGINEERING REPORT THAT THERE WILL BE LESS TRAFFIC MOVEMENT PAST MY PROPERTIES, I WILL BE ASTOUNDED IS ANY OF THESE ENGINEERS WILL PUT THERE NAME TO A DOCUMENT BES=CAUSE THEY KNOW IT IS NOT TRUE!!!! I WILL MAKE MY LIFES MISSION AT ANY COST IF THIS CAUSES MORE TRAFFIC MOVEMENT PAST MY HOMES. IF YOU CHOOSE TO PUSH MORE TRAFFIC FROM A PROBLEM TO CREAT A BIGGER TRAFFIC PROBLEM THERE WILL BE HELL TO PAY.

- I think there will be lots of people doing a u-turn on Addison and Ninth but will probably find a different route eventually.
- Although as a resident of Second Avenue, I am concerned that additional traffic will not be routed along this street by locals, given the other avenues are being blocked for right turns. I am not suggesting the design is bad, but it needs to be backed by road treatment on Second Avenue to avoid this avenue being used as a "rat run" opportunity.
- ▶ Lower Broad St and Addison Ave\ Sixth Ave are going to see big increases in traffic..
- What is proposed will divert ALL traffic down Addison and 6th Avenue, with the round about at the junction of these two roads taking the brunt of the load.
- This will also cause traffic to only go down Nineth, Sixth and Second avenues causing issues

in other streets and increasing traffic in those three avenues.

## Trees and landscaping

- Buildouts should include WSUD. Median should extend to Ninth Avenue or smaller sections of median for tree canopy. Central median must include tree planting to increase canopy cover. Section between First & Payneham should have smaller sections of planted median for tree canopy.
- I don't believe it is necessary to have the median strip running down the length of Battams Rd. Once the plants are established they may restrict the view of traffic coming into and out of side streets. Will those business premises be able to get deliveries.
- Seeing as Battams Road is wide, a median strip would enhance the area especially if planted with greenery.
- ▶ The amendments look good. The green zone will help create a cooler and better looking environment. I love crepe myrtle trees. They are deciduous. This allows for shade in summer. Sun through in winter as the leaves are lost. And when the trees loose their leaves they are an attractive silhouette.
- The landscaping choice for the median strip needs to be very well considered. Tall plants pose a traffic hazard - particularly for traffic on/off a main arterial route like port rush road. For example, the landscaping in St Peter's on St Peter's street is too high, and blocks a clear view

into the roundabout. The choice should also be aesthetically pleasing and add greenery - the dry grasses on St Peter's street looks untidy and does not fit the character. The plants should require minimal to no maintenance and expensive watering to ensure that council rates are used efficiently.

- We would also encourage the Council to consider landscaping the road verges along Battams Road. The plans indicate that the median strip and buildouts will be landscaped but the road verges along Battams road will not necessarily be landscaped.
- Aesthetic improvements could be made by landscaping the footpaths between Payneham Road and Addison Avenue.
- Also, there are plans for an indentation outside 51-55 Battams Rd, with paving, but this will then take out the garden I have planted on the verge at significant cost, and also cut through my watering system I have placed. I have a permit for this for 99 years, and feel it will be ruined. I hope the indentation can be further up from the garden verge at the junction between 51 and 53, where there is a dying tree and no garden. I think care should be taken to plans to preserve green verges.

## Unnecessary

A landscaped median strip along almost the full length of Battams Rd is ridiculous and unnecessary, as this street is not wide enough as it currently is, particularly due to the bike

- lanes. A painted median strip for a small part of the first section of Battams Rd, near Payneham Rd, would suffice for Battams Rd. Having 37 traffic devices implemented on one narrow, small side street, consisting of 24 buildouts, 12 informal crossings and a wombat crossing, on Battams Rd, is absolutely ridiculous and extreme!, particularly as it already currently has 2 roundabouts at 2nd Ave and 6th Ave/Addison Ave. It is also a ridiculous waste of money to be so heavy handed and will also make accessing my own suburb and streets, where I have driven comfortably and lived happily for over 30 years now, very uncomfortable, inconvenient, challenging and annoying! As there is already currently a roundabout at 2nd Ave, there is absolutely no need for any of the 7 buildouts proposed for 2nd Ave, Dix Ave and 3rd Ave's.
- Absolutely unnecessary and will be a disaster for local residents. Ridiculous overreach- there is no problem with Battams Rd. Leave it alone.
- Battams Road looks like a total disaster for local residents. A solid block all the way and for us not being able to access the streets is totally unnecessary. We love the nice wide street as it is.
- ▶ Entrance from Payneham Road looks appropriate. The use of a solid median strip is an unnecessary inconvenience to local residents and a gross waste of money traffic will have been slowed before they get to Battams Road existing roundabouts are already effective If you want to proceed with the median strip, at least delay it until the effect of the other traffic calming devices can be assessed.

- Happy as it is, we already have roundabouts to slow down the traffic.
- I don't believe the way that people drive down Battams Road is a danger or causing any issue to anyone.
- I don't believe that a medium strip across Pollock Avenue is needed. Currently residents of the units on Battams road leave their cars on the street and on bin day put their bins on the road in front of their cars reducing the width of the street, if a medium strip were to be installed then on bin days this would be unsafe for traffic. The cars parked on Battams from the units and the trees make seeing traffic when leaving Pollock very difficult.
- I live on Battams road with my wife and 3 adult children and strongly oppose the proposed changes. I see no problem that needs to be fixed. Traffic is light and easy to navigate. This is a real inconvenience. I can't labour enough how much this will iniact our wellbeing and the amenity of our home. I also worry about the effect on value. There is nothing to fix here so please leave it alone.
- The garden strips with crossing seem a waste of money. There is not an issue with crossing this road.
- There is absolutely no need for this. There are enough roundabouts to control speed and this will only add further issues.
- There is absolutely no need for traffic management on Battams road. The road is wider than the average suburban street, with wide bike lanes allowing ample distance for

cyclists and pedestrians. Also having been a resident for many years I have never felt unsafe or observed any motorists going too fast. This will be an unnecessary use of government money and will cause more inconvenience for locals than help.

- This is unacceptable and will impact the trading shops on battens - there is no need to reduce parking area or build out roads. You are proposing a project for project sake and very little to do with a broader benefit. Stop wasting taxpayers money and be effective!
- This proposal is completely ridiculous and a waste of tax payer money. This road can already get very busy during peak times and especially on weekends with the cafe near sixth avenue. The sheer amount of work proposed is ludicrous and will severely impact residents and local business.
- This seems over done. No issues.
- This street is wide enough to continue to be a thoroughfare. Never known of any fatal accidents in over 20yrs of residency.
- What a joke that that residents won't be able to turn into their driveways from left or right !!!! You're obviously thinking of yourself and not the residents we have never had issues in the past & we have all loved living in this area !!! So I honestly believe a build out is a waste of time NOT Necessary.
- What a ridiculous proposal! The residents that live along Battams Rd should not tolerate this. This will cause residents to leave the area because they will get so pissed off being forced

in a particular direction when leaving and entering their properties. Cars will be forced into other side streets. All unnecessary and a waste of rate payers money.

#### Waste collection

- I think there might be a problem down this street on bin days. With a wide island down the middle, then you have cars parked on the street, bike lane, then the bin are lined up outside the bike lane, there won't be much room to drive down.
- With a median strip reducing road width I hope you will advise/inform/instruct residents in Battams Rd to no longer put their rubbish bins out on the roadway on the outside of parked cars. They are currently already a road hazard.
- Most of the residents in the units on Battams Road place their rubbish bins on the road side of the parked cars. Will there be enough room for the rubbish truck to collect the bins.
- The rubbish bins on the road problem is likely to get worse.
- Existing waste bin placement for flats/ apartments along Battams East needs to be considered - these are currently placed on the road beyond parked cars creating a cyclist and traffic hazard. A landscaped median may exacerbate this problem.
- The bin night would be ridiculous, already bins along the units are on the road so it would become a hazard if you tighten the road.

#### **PHONE COMMENTS**

- We will be severely inconvenienced by this project as we will not be able to travel across after landscaped medians go in. Going around Pollock Avenue is not acceptable, especially for senior citizens. Many units with senior citizens between First and Second Avenue will be impacted.
- Viability of businesses will be placed at risks, as trucks will not be able to back into properties due to the medians reducing road widths. 2.6 metres for landscaping is too wide. All driveways are angled, so they require more of the road widths for access. There are hardly any pedestrians in Battams Road and wombat crossing is not needed, especially considering the loss of parking. Businesses in Battams Road rely on the frontage car parks and will be devalued if car parks are lost. Suggest the landscaping strips need to be significantly narrowed to maintain driveway access. The roundabout already creates a sufficiently slow environment. We do not want the wombat and we do not want the median, because of the truck access. and driveway manoeuvres. We also do not support the loss of parking due to the wombat. Not a lot of customers walk here, so the vehicle access will be hampered without benefits. If you can beautify this street for us, go ahead, we will support it. But other than that, we do not want the loss of parking. We would rather a painted median. The street has been operating fine for the last 70 years. Noone drives fast here. Noone needs a wombat. We lived and worked here for years, we can tell you. This is not a busy congested area, none of these things

- are needed. Edward Street and Beulah Road in Norwood see this intersection for a more successful outcome.
- The median looks great. We do not want low level planting or little trees, we want large trees on Battams Road. All roundabouts other than in Battams Road already have large trees - we want large trees also as part of this project.
- The intent of the Battams Road median is not clear from the drawings and people will not understand that they cannot turn across this median, it is not explicitly stated.
- Would have liked to see more information on Battams Road.
- I would prefer no change. I spoke to many of the local residents and noone is interested in any turn restrictions. I oppose any restrictions to turns in Battams Road. Width of Battams Road in not enough to accommodate cyclists, median and parked cars. I like Battams Road as it is: a nice wide road. I do not want it congested with the median, it will only cause a heartache for the locals. I do not believe that landscaped islands will allow trailers to go through. I want my wide lovely street to stay as is and just 40 km/h to be implemented.
- There are multiple unites at 2, 2a, 4 and 6 Battams Road, many people live there. If the median is installed, these people will not be able to go south. The project is totally unfair. We will be trapped. It is not acceptable to be sending us around.
- The planted median concerns us: we will not be able to turn onto our own street. If there was an emergency, this significantly cripples us. I know

- you will also consider doing the same in Lambert Road, which will be very bad for us. We are tax payers, I pay five lots of Council rates.
- Informal pedestrian crossing at its currently proposed location will prevent me from constructing a driveway into my property in the future. It needs to be moved.
- I like being able to get around. I do not think that movement restrictions are a good idea, it will make things difficult. I understand the reason for the proposal. It is very hard for semis to negotiate residential streets to deliver construction material. I am not sure about making movements for trucks even more difficult.
- I think the proposals are very very good and I fully support them. There are people who live on Battams Rd there are thousands of cars and stink of air pollution. I am very pleased that the Council will do something about this. Battams Road is becoming awful. People are speeding a lot. Pollution is getting so much worse, and cars are speeding. We are so happy that something will finally happen. I can't understand why anyone would object. All of these people take shortcuts, contributing to the problems. It is time to slow down.
  - It would be great to also get better crossing points. Many trucks drive too fast and clip roundabouts, 'keep left' sign got knocked over now many times, it is becoming a speed trap. Second Avenue is the same the number of cars going through is a nightmare. A police camera should try and stop of the speedsters. I am not the only person. All of our neighbours are very supportive.

- I have children and they drive, we need to park around 4 vehicles on the street. The bin collection is also an issue, especially on the eastern end of Battams Road. What about ambulance drivers? A lady next door is visited by an ambulance every week. What about safety and overtaking? I will be inconvenienced on my travels. I will now spend a minute longer on travel. I have to make a three-point turn in side streets to get into my property, I am not happy about it. Battams Road is not suburbia, it is not meant to be a narrow pretty street. We are not Prospect. Hobos in the area are of more concern to me than traffic or speeds. We are overpopulating this area. I am all for slowing down the traffic, but this island will make Battams Road too tight. I suppose if I have to live with it. I will.
- I do not care about rat running. I must have missed the consultation back in 2022. I will not be able to turn right onto my property and I won't be able reverse a trailer into my property. This will be daily and forever. What about heavy machinery getting in and getting out? There is no rat running past Seventh Avenue. I completely support a speed reduction, but not the median.
- I live in Battams Road and I am very unhappy about the design. It is lunacy and not a good idea. There are ulterior motifs here to serve residents of St Peters. What percentage of the actual residents want this project?
- I think that Battams Road median is a good project, but understand that it is perceived as a barrier.

# **GENERAL COMMENTS**

#### **SURVEY COMMENTS**

Presented by generalised topics/categories in alphabetical order

# Budget and spend

- Has council fully funded the entire scheme? Stage I and future stages? Is there a proposed schedule of works allocated by financial year? The stage I proposed works are being consulted on, what is proposal for stage 2?
- I like it how it is but if you insist on doing something for millions of dollars looks reasonably workable.
- It is a significant proposal, with which I agree, however I am a little concerned about cost implications. If budget is a problem I would like to see works prioritised in River, Beasley and Battams roads.
- Look at spending money on more important issues rather then making upgrades this substantial unnecessarily.
- Not much point in commenting, you will carry on blocking the roads and wasting money anyway.
- Please don't spend our council rates on making our lives harder. Please.
- Please just leave it alone and maybe put some other control measures in place and allow Right Turns onto Battams Road. Narrowing Battams road with Median Landscapes is an unnecessary cost and will need road closures for maintenance. A cost saving that should be under

- taken, better still to remove this feature from your traffic management modeling altogether. Narrowing roads in not in anyone's best interest.
- See comments above. I believe the money could be spent more efficiently and effectively.
- Stop wasting resources on things that aren't broken.
- The council clearly has excess money to spend - use it on green spaces or on community programs. Use it on something that will actually benefit residents and business (who pay premium rates to live/work here) rather than disadvantage them.
- There is no information provided in the consultation pack about estimated costs or proposed funding sources for this infrastructure. How can ratepayers make an informed judgement whether this project is a spending priority for OUR money without this financial context. Overall, this is a very expensive, overengineered solution to a problem which does not exist, or at best, has been significantly overstated. Yes, local traffic volumes have increased, but driven by new residents of infill development, not rat-running. Council should focus on the real rat-run precinct, between Stephen Terrace and Harrow Rd in St Peters.
- The total cost of this exercise is also a moderating consideration for me, as a tax payer and local rates payer. Everything requires compromise. Thank you for the opportunity to comment and for your consideration of these comments.

# Consultation approach

- I gather a lot of concerns have been raised by residents along 1st and 2nd avenues, but they have had no change recommended for their areas. The management plan is listed as Marden and Royston Park, but the only change in Royston park is limited to Battams road, without any obstruction elsewhere. There seems to be an undue imposition of inconvenience on residents of Marden in order to benefit people in other areas. To say that most support has come from residents of the 5070 postcode is massively misleading, as it covers many people in the "benefit with no downside" areas.
- I understand that the proposals for traffic management for these areas (Marden and Royston Park) are, at this time, satisfactory. I had a consultation with Council staff member to clarify issues I had at the drop-in meeting on the I5/3/24. A one-to-one meeting was very helpful and a relief to know that my street (I48 First Ave) willI have strategies put in place in the following stage; to the changes proposed on I5/3/24. Please refer to feedback I provided I0/9/2015.
- ▶ Limiting my comments to the proposal for Pollock Avenue, I feel the previous consultation process was flawed resulting in a flawed proposed solution that should have never been presented. A case in point, the previous consultation (which I did not take part in) highlighted I2 responses from Pollock Avenue Property Owners. This cannot be correct as the street only has I2 dwellings with Pollock Avenue addresses and we did not partake in

the previous consultation process (I sincerely wish we had as I am all but certain we would considering a different solution for Pollock Avenue). Attending the March 2024 session it was noted that many residents had the chance to have their say (listing multiple address and filling out multiple surveys knowing that there were limited checks and balances attached the survey process other than looking for duplicate names/addresses ect). One easy fix for future consultation processes would be to require respondents to list their valuation number which is unique and listed on NPSP Council Rate invoices as a check and balance measure. This would soon limit responses to one per property and present a data set of responses that would be more reliable than the current system.

- Need diagrams/photos for each of the proposed measures.
- Only to reiterate my comments above. No resident I've ever spoken to wants these measures and we were never surveyed to see if we wanted traffic management, only about which of a series of unnecessary options we least disliked.
- Please can the council mark the road to scale so resident have a better idea of the different planned options and no parking spots.
- The premise that there is a traffic management problem in the area is based on limited and questionable data. Only 332 people responded to the survey. Of these 213 wanted the council to address rat running. There was no data about the number of residences in the area -

this makes the number of responses only that and gives no indication of the percentage of residents wanting action. The proposed plans do place a heavy and disproportional burden on the residents of Marden and much less on the residents of Royston Park, other than those on Battams Road. The benefits of these proposals appear to be not in Marden.

- Was never consulted on this and have been a resident in the area for more than 25 years!
- When you do consultation and advise you will provide feedback - feedback is required, at the community drop in session on battams rd when i asked if they were thinking of block battams rd i was told "NO" and there were measures show on the city side of battams rd. I still have seen the results of the first community consultation session - the second consultation round turned of a drop in to a presentation without any notice (vou had the contact details from the first time) -I missed most of the session - and there was no introduction at the end.
- Where can we find the results of these traffic studies and surveys?
- And finally, stop sending out this type of survey, which most people do not reply to and go straight in the recycling bin (hopefully) and recruit people (students perhaps, or the under employed) to go house to house and ask people directly. Then publish what you find rather than trying to make out that this is driven by the majority of residents. Lift your game please or I will have to attend one of your council meetings, and I can assure you, that would not

be comfortable for staff or elected members.

- I am also interested to know the proportion of survey responses to residents in the area - this is a meaningless statistic to quote 400 responses unless you can demonstrate representation. There would be close to 400 people living in my development alone. And not once have I seen a traffic survey conducted in this area to support this plan. It seems to be issued in response to a small number of resident complaints.
- I don't believe this phase of consultation was adequate. When I responded to the original survey, I was living on Grigg St Marden and turning right onto Portrush Rd every day then turning left and driving along the backstreets in the river precinct to visit my sister on the lower end of Battams Rd, to go to Royston Park Cafe/ Marbella and to visit friends living in St Peters and Joslin. I was vehemently against cutting off the access into that section of the suburb from Lower Portrush Rd. My house received a postcard in the mailbox seeking feedback. But there were never any posters on my street nor the surrounding streets, even though we were going to be heavily impacted by a proposal to cut off the Lower Portrush access into Royston Park, St Peters etc. The only posters I saw were on the western side of Lower Portrush Rd. never our eastern side, which I thought was unfair and people could easily miss what was happening. I was so dismayed by the initial survey, that I actually did visit the council website periodically to check in on survey findings. I did not hear anything about this second consultation phase until family members alerted me today and

I rushed to complete the survey in time for tonight's deadline! I think there should have been a lot more consultation. I believe if more people knew about the Battams Rd proposal. they would be horrified too. I would have liked to have seen very large pictures at Marbella for cafe customers to see what's being proposed. I think you would have got a lot more feedback. Once it's done, I'm fearful it will never be undone. I hate the proposal so much and am so upset this might be happening to my local area.

### **Impact**

- All the traffic management proposals look appeasing and will reduce /slow down traffic. My concern is it may shift the issue to Lambert Road with traffic avoiding Broad and Battams Road. How will this be curtailed ?Your response would be appreciated.
- Any traffic management single lane method which stops a vehicle from flowing is not practical. Continuous 2 lane flow which is slowed is ideal and will not bottleneck parts of the road where other roads meet up with River St for example. Trying to get onto River St will become increasingly difficult with single lane traffic management. Please don't use single lane management. Two lanes are required at all times. It is a major thoroughfare and only needs traffic flow to be slowed not stopped.
- As a result of the propose strategies, traffic will divert onto Dix avenue and others without strategies in place. Cars fly up and down Broad Street and Dix ave. Including an angled slow

- point on Dix Ave is simply given the minor narrowing halfway along the street.
- As discussed if this is to go ahead and the traffic increases in front of homes on Broad Street, I expect and will demand a written statement that's proves the traffic modelling and engineering will not increase traffic flow past my homes. Every engineer has liability insurance and I would expect they also provide a copy of such. Or more importantly YOU FIND AN ENGINEER WHO WILL SIGN OFF ON THE MODELLING THAT SHOWS AND PROOFS NIL EXTRA TRAFFIC WILL COME DOWN BROAD STREET!!!!!! I BET NOT ONE ENGINEER WOULD SIGN IT!!! Just ask the traffic engineer who you have used as consultants.
- Buildouts don't slow traffic down. You can choke it, but nothing in the plan slows it down. I think it actually will speed it up because travellers have less side traffic to worry about from
- Closing Battams does not allow emergency services into Marden area at all.
- Concerns that the works on Beasley and Addison will push traffic onto Grivell Road which is currently has minimal traffic.
- Current plan make life harder for residents living west of River St, by stopping RH turns from Battams Road, and installing slow points. Stop the "rat run" at its cause.
- Emergency Services unable to access any streets on Marden side ie Pollock, Dix. This could have life or death consequences. Why is 1st ave closed to rat running in am is that because the petition by Mr Warn put into the council Closing

- one road only sends traffic to other streets ie 2nd ave. Your study didn't recognise 1st ave as the 4 highest daily traffic volume. Turning Right on Payneham Rd in AM will lead to increased traffic crashes Your plans will only cause problems for residents of Marden and Royston Park we are rate payers and we have not been looked after
- Has the council undertaken a survey or similar to ascertain the impact / success of the traffic management changes for St Peter's street. Has it reduced the number of cars and or slowed the traffic down?
- I am not convinced these measures are necessary at all.
- I believe the work to be executed will send more traffic past my homes on Broad Street. I expect and will demand a full report that states as per the conversation I had with the engineer whom stated they do not believe more traffic will come past my home. As such I have been recording all traffic movement past my home and I will use information as a base line to seek reparations due the loss of property value, I will engage in what ever action is required to ensure my family is not at a loss. We already have MAJOR issues with excessive parking, I WILL DEMAND A WRITTEN STATEMENT WHICH IDENTIFIES AS PER THE ENGINEERING REPORT THAT THERE WILL BE LESS TRAFFIC MOVEMENT PAST MY PROPERTIES, I WILL BE ASTOUNDED IS ANY OF THESE ENGINEERS WILL PUT THERE NAME TO A DOCUMENT BES=CAUSE THEY KNOW IT IS NOT TRUE!!!! I WILL MAKE MY LIFES MISSION AT ANY COST IF THIS CAUSES

MORE TRAFFIC MOVEMENT PAST MY HOMES. IF YOU CHOOSE TO PUSH MORE TRAFFIC FROM A PROBLEM TO CREAT A BIGGER TRAFFIC PROBLEM THERE WILL BE HELL TO PAY. Just because we are not as rich as some other residence we are just as important, I have lived on Dix Ave and Broad Street ALL MY LIFE SO I BELIEVE I AM MORE QUALIFIED THAN MOST.

- I do not wish to see an increase in vehicles using Sixth ave as a through road, its hard enough now to get out each morning. Are you considering lights at corner of Sixth & Stevens? have you carried out a car survey so you know how many cars go down the street each day during peak hour?
- I have no objections to the above individual traffic taming measures. However, I am very concerned the overall impact will divert a great deal of traffic to Lambert Road. The section of Lambert Road between Payneham Road & First Avenue is already the busiest in the entire area & bears a very substantial traffic load. The above traffic plan will just potentially exacerbate it further. Living there for 30 years, we have observed it increase considerably. It is becoming increasingly difficult & fraught to exit our property (incidentally not helped by the cars encroaching or sometimes obstructing our driveway)! The above proposal will just simply increase the overall amount of traffic cutting through the avenues between Stephen Tce & Payneham Road. Thank you for your consideration of my concerns.
- I live on Grivell Road and have done so all

my life. My house is on the W90/91 bus route which already poses risk to traffic when the bus is negotiating turns with parked cars or/and oncoming traffic. The traffic volumes in my area are not of a concern to me. The only change would be 50 kph to 40 kph as per other areas within this council. If there is a choice between your current plan proposal or nothing at all then I vote for nothing at all.

Surely there is some middle ground, that it is not severely impact the locals and be far cheaper. The road treatment you are currently proposing will only increase traffic down Grivell Road (my street), Caleb St and Tippet Ave. It will also hinder emergency vehicles, especially fire brigade. Residents with trailers and/or caravans will have trouble reversing into their driveways in many of the areas in the proposed design. Currently, I have to contend with the buses constantly coming around my corner. A few years ago, they changed where the buses stop and start from which increased bus volume by 25-30%.

Before any of these road proposals were surveyed, a 40 Kph speed limit should have been implemented as per the majority suburbs in the Norwood/Payneham & St Peters Councils area. It should then have been analysed at a later stage, and if necessary, then review other methods of calming traffic.

I have no problems with "Flat top road bumps" with or without road narrowing, speed humps etc. They work well when installed properly. If people are going the speed limit and their cars are roadworthy there will not be extra noise. We are a house hold of 4 adults, all with cars.

Many house-holds have 2 cars. A lot of the traffic in our area are just locals going about their daily work, school drop offs etc.

To sum up I do not want what you are currently proposing. "

- I live on Grivell Road and my house is on the W90/91 bus route which already poses risk to traffic when the bus is negotiating turns with parked cars or/and oncoming traffic. The traffic volumes in my area are not of a concern to me but recognise that some locals would like to see improved traffic management in the area. The design you are proposing will increase traffic down Grivell Road, Caleb Street and Tippet Aveue. It will also hinder emergency vehicles, especially fire brigade units, of which there have been several attendances in recent years. Residents with trailers and/or caravans will have trouble reversing into their driveways in many of the areas in the proposed design.
- I object ALL the traffic management proposals in Marden and Royston park because all the roads and streets are already narrow and implementing these traffic managements will just cause residents to be forced to park in other side streets, it will stop them from being able to turn into there driveways and it will hinder the flow of the traffic. THIS WILL CREATE A PROBLEM NOT A SOLUTION DO NOT AND I OBJECT THE TRAFFIC MANAGEMENT PROPOSALS FOR MARDEN AND ROYSTON PARK!!!
- I would like the council to consider more in-depth on how the impact of the build-out works will affect the surrounding residents, their quality of

daily life and daily traveling time on the Battams Road. The proposed build out could also bring potential safety hazards during the building time. Also, the expenses on this proposal will be another issue.

- If the objective is to reduce "rat" running traffic during peak hours, I expect this will have limited impact because it will still be quicker than Payneham road congestion. In the mean time, local traffic is significantly inconvenienced (full time) and could cause issues for emergency services.
- It is not clear why much of the proposed works are needed and how they will actually help improve overall traffic management in the area (rather than make it worse). To the extent that the works seek to persuade through traffic on the streets on which works are planned, it will simply push that through traffic to other streets in the area. It will not solve the problem, rather it will just move the problem to other streets which are less suited to carry the traffic (Battams Road is perfectly suited to carry through traffic). Issues with through traffic are overstated by a minority of residents. Most residents in the area do not have an issue with the current level of traffic in the area. The buildouts will reduce on street parking. Given the increase in higher density housing in the area, council should be preserving on street park rather than reducing
- It's important to stop rat running and I believe by installing some of the slow angled verges and pedestrian crosses will help but the long verges located along battams road and lambert road

- will cause alot of turning issues for the residents who live on the street. The middle verge will make the street considerably smaller in width and cause issues with cars that are parked and cars driving by. Definitely install some of the rat running solutions but the long verges and not being able to turn into streets will be a nuisance.
- Maybe curb the enthusiasm of road engineers to make mass changes without understanding what it will do to people who need to commute. Living at the bottom of Battams Road this would be a disaster to drive up every day.
- My wife liked the idea (Heather) but now thinks it's a terrible idea. How will emergency services get into River Street? There is a blue marker in front of 5 River street that was never replaced. There is a sewer outlet in front of I/5 River street too.
- Not sure if the traffic management implemented on Battams road will impact the number of parking opportunities as there is a busy cafe and business as well as units that utilise the road for parking.
- Proceeding with the proposal will affect my business immensely with a substantial loss of business with the greater proportion of my clients being disadvantaged and therefore as a result of this would be more likely to take their business to another salon with better parking and drop-off facilities.
- Quite often it's local residents who are using these roads to "avoid" the main roads where possible. I understand the need to balance the inconvenience / disturbance to residents who

- live down these streets but pushing traffic on to the main roads is surely a worse outcome.
- The effect this will have on surrounding streets needs to be explained through traffic management surveys, in particular Second Avenue and Lambert Road. Where is the data to show how this will actually reduce through traffic in the area? Rather than just push it to other streets. Wouldn't lowering the speed limit along Battams have the desired effect without the same inconvenience to residents and cost to council?
- The excessive interventions proposed for Battams Road appear to add little to the overall reductions in traffic speed and flows through Marden. Please let the rest of the residents enjoy the amenity this suburb offers, without the aggravation of finding complicated routes into and out of our suburb and into and out of our residences. The proposal will paradoxically increase traffic flows due to doubling back and re-routing, and will increase traffic conflict at intersections due to more complex and roundabout routes forced on residents.
- The proposals will encourage drivers to use other side streets to avoid slow points. This will cause even more serious safety issues as these streets are significantly narrower already.
- The proposals will encourage drivers to use other side streets to avoid slow points. This will cause even more serious safety issues as these streets are significantly narrower already. I catch the bus everyday to school and work, I cannot afford for the bus to be late due to the proposed

- changes as I will miss the connecting bus.
- ▶ These are not solutions will cause more problems.
- This idea of employing kerb protuberances etc placed to 'create side friction and reduce vehicle speeds' is flawed. I suggest you go to the recently redesigned St Peters St/Eighth Ave St Peters during peak times where this technique has been employed. It has not slowed traffic in any way. All it has done is make the roadway narrower, vehicles move at the same speed and now vehicles and cyclists have been brought closer together. A very poor outcome.
- This is putting a band aid on a removed limb. None of this will reduce the traffic off spill from Payneham road, as even using these 'traffic reduction methods' is easier than dealing with traffic on a poorly designed intersection of Payneham and Portrush.
- We already experience cars avoiding the dip in Beasley street turning to come down Blanden avenue to cut through to Battams. Could you please consider what could be done to not increase cars coming down Blanden instead of Beasley?
- With the proposed changes, the only way cars will get from Stephen's terrace to portrush road (and vice versa) is through sixth avenue, so I believe this is only going to make matters worse for our street. I like the idea of the scattered slow points and median strips but believe that the only way to make this work is to somehow slow traffic on sixth avenue as well.
- Having a continuous landscaped median strip on

- most of Battams is particularly egregious and will create localized rat running by frustrated residents.
- I'm just worried about the separation and lack of access on battams road. It is extremely blocked off and may need some more areas for u turns or access.
- In short, the Council is not undertaking an evidence based approach. It appears to be reacting to a very small number of complainants, and based on the negligible number of comments on Facebook that refer to \*potential\* risks of speeders without providing evidence in the form of speeding fines issued nor higher than average accident rates. Council should remember its commitment to all residents and take an evidence-based approach. The State Government accident data is not showing these Streets and Avenues as inherently unsafe, and the Council has already determined to reduce the speed limit, so all these proposed works should be paused and only reconsidered after a period of time (suggested period of 2-3 years) with the reduced speed limit in place. If the reduced speed limit sees a reduction in danger, the Council will have saved ratepayers from significant unnecessary expense. As a final note, this survey is flawed in not permitting respondents to choose multiple statuses for Question 5. I am a regular visitor as pedestrian and driver in the area, as well as travelling through to visit other parts of Marden and Payneham. Being forced to choose only one has underrepresented my experience and knowledge of traffic in these streets. If

- you require any clarification on any aspect of my responses, or would like to discuss my knowledge of this area further, please don't hesitate to contact me with my provided details.
- No additional signage to be installed, as it detracts from the amenity of the residential street scape. Any traffic measures must not create any additional road noise (eg. raised road crossings/'speed bumps').

### Inconvenience

- Aim of the Project is to slow traffic down, not inconvenience residents.
- Blocking residents from exiting the suburb by disallowing right turn into Beasley street from Battams Road for north west bound traffic is only going to inconvenience rate paying residents and will not add to the mitigation that is otherwise proposed and will divert traffic into Pollock Avenue and Broad Street.
- Don't make it a pain for your own residents to live here. I will take a few cars over the proposed changes any day of the week. Furthermore these changes don't mean people won't use these roads to cut corners, it just means it will cause the residents more issues when they do.
- I agree that action is required however it should not compromise the functionality for existing residents.
- I don't think the people who designed this plan have been to site at peak hour weekdays or quietness on weekend. I'm certain no one who

- planned this would want to live here after this plan! Also if Joslin/st peters are having such a bad problem implement buildouts, crossing, angled slow points for them. We in marden are always being asked to change name of suburb, streets changes and now this. It sucks!
- I saw that a median strip is also planned for Lambert, limiting being able to turn left or right depending on your direction. This will be a major inconvenience to many residents (myself included). If there is a build up of traffic on Stevens I often choose to turn off sooner to get home quicker but with a median strip on Lambert that wont be possible. Again unacceptable for paying resident to have to be disadvantaged. Are you considering traffic lights for the corner of Sixth and Stevens? The extra traffic will cause chaos at that corner leaving and entering Sixth Ave. If there is a constant build up drivers will divert themselves down Winchester. I am happy with the slow points but please seriously reconsider the median strips as its not something that will assist traffic but cause more issues in another area. Also no residents on Sixth that I have spoken to agreed to the median strips so we do not understand why its being considered.
- I support the use of traffic management devices in these areas but this has to be done without sacrificing the convenience of the local residents. I believe the local residents living in housing complexes built on the west side of River St are being penalised by the proposed angled slow point installation. I strongly disagree with the use of angled slow point there.

- I will certainly protest at the fact of having a slow point situated out front of my house. In fact, having a slow points throughout the area will only cause more traffic build up, more noise and make it impossible to get out of our driveways during heavy traffic times, the proposal is most unacceptable and needs a big re-think.
- Installing so many traffic management devices in Pollock Ave, Beasley St, Addison Ave and River St will only serve to create a bottleneck by pushing the traffic to ratrun through Grivell Rd, Blanden St and Dix Ave instead, as they will not have any of the traffic devices to slow down and deter drivers. Having an absolutely ridiculous amount of devices, 37 in total, in Battams Rd alone, will create a bottleneck and only push drivers to ratrun through Broad St and Salisbury Ave instead to avoid the traffic devices and make driving in and out of my streets and suburb very awkward, annoying and unpleasant. Such heavy handed traffic management is a gross waste of council and resident monies.
- Making it difficult for residents is not the answer. A new traffic plan needs to be made. Maybe look at the cause of the problem and why the cars are using our area to cut through.
- No don't do it because it will be extremely inconvenient especially for my elderly grandfather who often needs an ambulance and it will be hard for the ambulance to come through.
- The area is getting busier, but that is the nature of our world at the moment. We do need to make things as safe as possible, but not by

- disadvantaging the residents who live in the space. By redirecting traffic, we are only causing problems in other areas. We need to absorb the extra traffic in a well-managed street environment that is safe, but also is suitable for the residents. For us, being able to access First ave from Pollock and just doing something to slow traffic on the Broad St entrance would be good. Also it needs to be said that if we should need any services (ambulance/fire), redirecting, slowing and making entrance to some streets difficult, would be disadvantageous
- The planned proposal is expensive, invasive and puts the residents at a major disadvantage, eg parking in front of own home, accessing the avenuesl-8 caused by blocking off access through Battams Rd and forcing more traffic along Addison, 6th Ave and 2nd Ave. Not forgetting the increased inconvenience to services like, Fire, ambulance, police, rubbish collection, public transport, concrete mixers and building redevelopment.
- The traffic management plan is unduly focussed on pretty streets at the expense of the dayto-day needs of residents. In particular, the 40 or 50 units between 12-18 Battams Road have apparently not been considered. They do not even appear on the large scale plans available at the meeting last night, making it very difficult indeed to discuss the problem with the various experts available to help. [It is not] OK for this group of residents to routinely circumnavigate the Pollocks Road, Broad Street, Dix Avenue blocks every time they wished to leave home. For me, this is 4 times on the average day,

this is far in excess of the inconvenience to be experienced by other residents of Marden. It should be noted that it is virtually impossible to turn right into Payneham Road from Battams Road - problems of poor visibility across multiple lanes of fast traffic and limited and unpredictable breaks in the traffic. Most of the residents proceeding south along Battams Road can make an alternative right hand turn at Second Ave, but those of us of Second Ave cannot. My present solution is to make a right hand turn into First Ave, but under the proposed plan this will not be available.

- This traffic management plan is unbalanced for most of us who live in the Marden area. It focuses almost exclusively on controlling through traffic at busy times of day, t raffic which is seeking to avoid the pressure on Lower Portrush and Payneham Roads. It largely ignores the competing needs of residents living inside the Marden area, many of whom must make multiple daily trips exiting, entering and moving around the area. In my view the Marden area, and especially the 4l unit holders at 12, 14, 16 & 18 Battams Rd will be significantly more severely disadvantaged than residents of the Royston Park area.
- We believe this solution will cure very few problems but create significantly more issues in the area, particularly for the local residents.
- We have lived here for 30 years and have no issue with the current traffic system. We like easy access and the wide roads. This is a major selling point for the area. Don't stuff it up!!!! If residents on some roads want slower traffic, put

in a couple speed humps. Keep the roads wide and uncluttered and do not restrict access.

### Other problems in the area

- CONCENTRATE ON ISSUES THAT ARE IMPORTANT not speed bumps that are an issue .. More street Lights would be great
- Fix the flooding in Grivell Road! I have emailed about this 3 times now.
- Stop trying to pacify, what can only be assumed is a very small number of people who are pushing for this. It will inconvenience the general public and certainly many residents of Marden and Royston Park, will cost a lot of money to construct and maintain and will disrupt major thorough fares during construction. Here's an idea, plant some decent flora in medium streets, get rid of those terrible trees outside so many houses that drop hard little beads which are as dangerous as marbles and plant some suitable trees, fix the deplorable condition of the footpaths around Royston Park, beacuse if I or my wife trip and hurt ourselves, as a number of my neighbours have done, I sill sue council as you have know about this for many years and have done nothing about it.
- As the plans currently stand, I oppose any recommendation that cuts people off, effectively make the avenues one way streets.
- Spend the money on resurfacing Seventh Avenue.
- ▶ The western end of Battams road does not drain

- properly and residents of 92 and 94a and b must sweep water along the gutter to avoid a build up of mud and leaf litter whenever it rains. We have asked many times for this to be fixed to no avail. The money this proposal will cost now and in future would be better spent making sure all our streets are in good enough repair to safely ride a bike down which I can tell you from personal experience they are not and to drain properly in winter.
- This money would be better spent paving the footpaths in the section of Marden that is contained in this proposal. This has already occurred in every street in Royston Park right through to College Park, and actually begs the question, why has this not already been done in the streets of Marden? This money would also be better spent on decent trees in the Marden area. such as the same species of trees already planted in Royston Park through to College Park, being mostly Jacarandas, and the removal of all the awful, ugly trees that are currently planted in the streets of Marden, that have roots that continue to lift and break up the footpaths and then need repairing on a regular basis due to this, along with these trees dropping ugly and messy seed pods and nuts. Both of these issues with these trees are a trip and slip hazard and a health hazard in this area, and this needs to be addressed due to liability claims and keeping people in our neighbourhood safe, as I have myself seen many people trip, slip and roll on the droppings and uneven pavements. It is very dangerous!

### Scope

- I) I am surprised that there will be no specified speed restrictions. The Unley Council has ruled 40kmh in all of their area, so why can't this be added? 2) Will this stop people from using both Grivell St and Blanden Ave as a rat run? Do those streets also need some ways of slowing down the traffic?
- Are there alternative solutions or proposals that have been considered? What affect will subsequent stages have on the residents in the area? as this being stage one presumes a minimum of a further stage? Has this proposal modelled the traffic effect at the corner of Ninth and Stephens Tce? This is already a very difficult exit turning right out of Ninth Ave especially during peak traffic times and this might increase that for some time or permanently. I ask this as I use this each morning and find it a terrible experience.
- As a visitor to residents and busnesses in the area, as well as a person that travels through the area. I understand the desire to reduce traffic rat running through the suburbs. Regardless, the Battams Rd proposal in particular seems so excessive. Some of the other solutions could be implemented in the other streets, and maybe some slow points, but I believe blocking traffic from crossing the suburb altogether will be very frustrating for residents as well as visitors. I'm particularly concerned for any cyclists on Battams Rd with the lack of space to safely pass.
- As soon as funds become available, traffic calming measures need to be extended to

- include the Avenues. Particularly, First, Second and Ninth.
- At the first consultation in 2022, we were provided with plans for traffic management on the city side of Battams Rd in Royston Park, Joslin and St Peters. This time this information is missing. Can we please see what is proposed in this area to complete the picture of traffic flows and management?
- By only placing traffic slowing devices on River St, Addison Ave, and Beasley St it is likely that traffic coming into the area from Lower Portrush Road will choose the streets without slowing devices. The issue of the volume of traffic has not been addressed. If a resident wants to travel in an easterly direction between 7am and 9am how are they going to get through the slow points when there is a constant stream of vehicles heading towards the city. As a resident who walks regularly in the area I have witnessed constant streams of vehicles heading towards the city in the morning. The way to address the issue of the volume of traffic is to not let cars turn into River Street and Beasley Street between 7am and 9am Monday to Friday. This would be a far more effective and much cheaper option. The problem of Salisbury Ave has not been addressed. There have been several crashes at the intersection of First and Salisbury caused by vehicles from Salisbury Ave. not giving way to First Ave vehicles. The proposed plan is very likely to increase the traffic in Salisbury Ave.
- Can we please get a painted median strip on Arabella Court too where there is the T junction

- with river street? Lots of people don't turn in/out well as they creep into the other lane. Thanks!
- Consider making it no right turn from River St into Lower Portrush Rd during morning peak.
- Consider putting traffic signals on Lower Portrush Road to make entry and exit to Marden Shopping Centre easier, especially at peak hours. Compare with Campelltown Shopping Centre, Ann St and Lower NE rd.
- Consider the Payneham Rd and Portrush Road Intersection and timing. The easier and guicker for morning and afternoon traffic, people will be less likely to sue the side streets.
- First Ave is also of particular concern, often getting the overspill from payneham road.
- Good afternoon, I appreciate all the effort that has gone into investigating the traffic concerns of the area and the time you've taken to listen to our feedback. I am both a property owner and resident and I have made some comments above on a couple of the streets that would impact me the most. Of the streets where I don't have any comments I'd like to put my support behind the opinions of the people who live on those streets. I would like to make further comment about Payneham Road, from Battams Road to the Lower Portrush Road intersection. I would really like to see a turning lane on the Eastern side of Payneham Road to turn right into Battams Road. Currently there is a 'Keep Clear' on the Western side of Payneham Road. however any time anyone wants to turn right into Battams Road from Payneham Road (which is very often) it blocks an entire lane of

Payneham Road traffic, a turning lane would ease a lot of congestion and create a better flow of traffic into the city. I would also really like to see a larger turn right lane at the intersection, from Payneham Road turning right on to Lower Portrush Road. The current turn right lane that is at the intersection is very short, it allows for 4 cars and if there are more than 5 cars in the middle straight lane then you can't access the turn right lane at all. We would daily have to sit through up to 4 sets of lights in the mornings in order to turn right (from Payneham Road onto Lower Portrush Road) to drop our daughter at school. I understand that these comments are likely outside of the scope of Stage I however I'm grateful for any consideration. Thank you

- Humps and speed restrictions work. And as for people saying that they damage cars, well simple advice would be drive more slowly!
- I believe many of these measures are only band aids measures. The traffic needs to be properly addressed at the major roads where the traffic lights for the RH turn into Payneham Road from Lower Portrush Road causes frustration as it only operates intermittently. This is why traffic use the cut through. How about considering how traffic management was changed at Richmond Road, College Park.
- I believe that the number of kerb protuberences / build-outs on Battams Road is excessive.
- I believe there is a need for a roundabout at the intersection of Salisbury and First avenues as the current give way signs aren't adhered to by cars travelling along First avenue and Salisbury

- Avenue. This would slow down cars between Battams and Lambert Road.
- I feel that the current design is a rather heavy handed approach to traffic management. The impact to the residents in the area I feel will be far greater than the impact on the rat running traffic we are wanting to deter from using our streets. I think rate payers would rather see a more considered and step wise approach to reducing the number of vehicles cutting through this area during peak hour. I would suggest the sue of times no right hand turn signs on lower Portrush rd with commensurate policing of abiding to the sign rules, implementation of 40km/h speed limits in the affected areas and installation of angled slow points on all of the above streets would be an adequate start and would cost far less than the proposed design. I do not agree to the current proposal being the best design to alter traffic behaviour in our area.
- "I hope that the ease of buses travelling along Addison Ave has been considered. Slowing down traffic in Sixth Ave near the Battams Road intersection needs attention, I believe."
- I think adding extra angled slow points on blanden street will help slow down traffic.
- I think they could have a slow point on Broad Street between Beasley Street and Blanden Avenue, otherwise traffic will move from Beasley Street to Blanden or Dix Avenues. Battams Road entry "2A Median" - a definite must. A dangerous intersection to cross as a pedestrian. Perhaps drop speed limit to 40 kms.

- I would like to see another break in the Island on Battams Road.
- I would like to see similar treatments made to the streets south west of Battams road.
- I'm a NPSP resident with a family member living on Battams Rd. I am very upset about the traffic management proposal, the money being spent on it, and the ideas that look like they will be implemented. I have never agreed that any traffic slowing measures were needed at all in the area, with a speed limit being enough in my eyes. The only measure I would ever support is speed bumps, I am fine with that if the council is determined to go ahead with some kind of traffic slowing measures (and it appears council is trying to deter people from driving on some of the streets at all which I don't agree with). I am horrified at the images of all the proposed measures, especially the median strip running most of Battams Rd length, which affects me and my family the most of all the proposed measures. They take away so much access to my own neighbourhood and so many parking spots for people to visit family, friends and the local cafe. I am so disheartened that the proposals may happen in my council area. It isn't what I want. I wish I could stop it going ahead.
- It would be good to have many more yellow painted medians in Marden to keep unauthorized, non-resident parking under control, for residents to drive and park safely when leaving/entering their driveways. Mostly where the streets face Payneham, Lower Portrush. and Ascot.

- It's fraught and control of Battams from 2nd to 5th would give optimum results. Other is creating problems.
- Listen to the residents and leave it alone. Focus on the bigger issue being the intersection of port rush and Payneham. Fix that and there will no longer be an issue.
- One of the most significant issues impacting residents using Battams Road is unaddressed here, which is the intersection with Payneham Road. This is regularly gridlocked during the afternoon rush hour which makes it difficult to access Payneham Road. The current "keep clear" signage on Payneham Road is often not respected, and I have personally witnessed multiple accidents at this intersection involving cars attempting to enter from Battams Road, From the other direction, cars waiting to turn right into Battams Road routinely block the lane on Payneham Road. The current Google Street View images of this intersection dated July 2023 shows a good example of the issue. Ironically, the traffic management alterations in Royston Park are likely to move more traffic back to Payneham Road and increase this problem for local residents. This may be beyond the purview of council, but a solution (such as traffic lights) is desperately needed here.
- Please consider the residents here by using traffic management systems like speed humps that will not impact the ability of the residents to drive in their area.
- Please give consideration to a no parking area required on Battams Rd southern side just

- before Seventh Ave as you turn right out of River Street it is really dangerous when a car is parked at that point. Also same area on opposite side (northern side) in front of units it makes it a blind spot when turning right into Battams heading towards Ninth Ave.
- Please paint yellow lines along Alexander Lane and Arabella Court to dissuade people parking on the road creating a parking hazard by blocking one lane of traffic. Parking obstructions are particularly dangerous at the entry/exit of Alexander Lane into River Street and Isla Lane into Arabella Court. Please install convex mirror on the blind corner of Alexander Lane.
- Refer to above re: Battams Rd issues that need to be fixed. Any proposed changes need to benefits residents not restrict access in and out of their properties. This will also restrict emergency services access to properties. I hope that the same proposal is not considered for Lambert Rd in Phase 2 of this study. Please consider the above comments.
- Should this not alleviate the issue through the avenues of Royston Park, something similar may need to be put in place for Royston Park too. Particularly on First Avenue every day from at around 4.30pm we have an influx of cars driving past and some are speeding up to 80km/hr. It is not only noisy but so unsafe for the community. I worry about our children, our pets, and all our elderly neighbours in their self contained units and those in the nursing home just around the corner.

- The proposed plans will impact local resident access to streets. Do not see the point of shifting traffic to Addison Ave/ Sicth Ave which is already busy enough. Do not object to some of the angled slow down points but do object strongly to blocking our access to our community.
- Three points raised at the community meeting I want to comment on:
  - 1. Comparing the proposed median strip in Battams Road to the one in St Peters Street is not valid because A/ there are very few driveways onto St Peters Street, so the median there does not impede access to homeowners B/ that median does not block any side roads, they all have roundabouts which both slow and facilitate traffic flows C/ that median strip was already there it was not imposed on residents after they chose to live there, as this one would be.
  - 2. The location and size of the pedestrian crossing takes up all the parking in front of the businesses and cafe, which is needed by them for drop off of elderly clients, pick up of takeaways, and loading of delivery vehicles by the delivery drivers of the kitchen etc.. The negative impact of the proposed crossing is massive. The 'formal' crossing IA would be better located where the 'informal' crossing IC is proposed. When I said I support a pedestrian crossing I didn't realise that.
  - 3. "Build it and they will come". We, like most people who live here, came because we like it how its built. We do not want a suburb like Unley or Prospect."

- Very disappointing to charge rate payers for these proposed changes when Main Roads in the area need serious upgrading beforehand... Payneham Rd, Lower Portrush, Stephens Tce
- We live on first ave and experience high volumes of rat running morning and night. Restricting access to first from Battams is useful, but won't drivers instead now turn down second and then get back on to first (via Salisbury or Lambert)? Should there also be measures in place to prohibit this?
- We really need to deter vehicles coming and going to the City from using suburban streets, Rat Running. More emphasis on using main anterior roads such as. Lower Port Rush Rd Payneham Rd and Stephen's Tce. To be honest the State Government needs to do more. Get rid off major car parks in the city. Better use of transportation infrastructure. You only have to go to other big cities in the world to see the difference. We are tiny compared to them in population size of a city and they have mastered the art of human transport systems, pedestrian and cycling friendly. You don't have to have a single driver, driving everyday solo of course, taking the vehicle into the city and back.
- We understand & appreciate the need to slow down & direct traffic for safety reasons. However this can be done with further consideration to the local residents & minimizing permanent inconveniences. We are all for progression & for upgrading infrastructure to suit an evolving community. This is why we are happy we have chosen to invest in these suburbs (5 properties) from St. Peters to Marden. Not

- only have we resided in Marden for 28 years, I also run business in Royston Park & have to travel this affected route daily. A collective suggestion from residents is to review the need for speed reduction / traffic management at the intersection of First Ave & Salisbury Ave. This intersection is constantly used as a short cut to bypass the traffic on Payneham Road
- Why not consider round about and speed humps as a cheaper and more cost effective measure.
- Would like to see additional speed restriction measures implemented at the corner of Battams Rd. & Ninth Ave. Proposed traffic management plan does not address vehicle speed at this corner, which is critical to associated vehicle speed reduction on Battams Rd.
- Yes, I believe that having no turn right arrow on Payneham Road city bound to Lower Portrush Road in the late afternoon causes motorists. to travel over the intersection and turn right onto Battams Road. This causes rat running on Battams road and River Street.
- Acquire the commercial premises on the corner of 6th and Battams, subdivide into residential lots and sell them. This would be a cost effective way of partly reducing traffic volumes. Upgrade landscaping in selective areas. This would acheive the desired result at minimal cost.
- Can the boundaries of stage 2 be shared with community The entire scheme will need to be implemented for area based traffic management scheme to be successful for these suburbs and the adjoining suburb of St Peters.
- I am disappointed that Grivell Road has not

- been included for the proposed medians, build outs and slow points. Grivell Road is already part of the current 'rat race' problem, which often includes Adelaide Transport Buses as part of the speed problem throughout the street, and the exclusion of any control measures will only increase the problem particularly in the street. There are a number of young families on the street, with ours also expanding, and I'm incredibly concerned that it will only be a matter of time before a young child becomes a road incident statistic.
- I would like further consideration to be made for Second Avenue to reduce "rat run" opportunities from non-locals.
- If rat running is truly a problem, greater effort needs to be investigating the reasons. If rat runners are crossing Marden and Royston Park perhaps installing traffic calming infrastructure in the middle of the area would be more appropriate action. This would allow residents to access their properties without inconvenience and discourage the through traffic. The council is at risk of being trapped by a small number of complaints and engaging in squeaky gate decision making. Many thanks for your efforts.
- Perhaps turning into the area from Payneham Road or Lower Portrush Road during peak hours could be restricted to "Local Residents" and policed to reduce "rat" running impacts. I'm OK with most of the traffic calming measures but not happy with the no right hand turn measures on Battams Road.
- Slowing measures such as speed humps are

better than slow points in still allowing street parking. Roundabouts at more points along Battams Road would be effective in slowing traffic without the need for a restrictive median strip. I do not see the proposals achieving a reduction in cars using River St as a thoroughfare from Lower Portrush Road to Stephen Terrace. They will instead cause inconvenience to the locals.

- The exit from Arabella Court is unsafe- that should be a higher priority that angled slow points.
- There is only one way to slow traffic in the Marden/RoystonPk (and the Richmond St/Eighth/Ninth precinct that is on your radar also) and that is speed humps and other similar 'no other option but to slow down' devices. Just last night drove from Unley Rd to Goodwood Rd and took Park/Mitchell St speed humps the whole way and immediately wished I'd gone up to Cross Rd. They work. Side Friction is a buzz word fallacy. Best wishes.
- Whilst supportive of the ideals of the proposal, the current proposal for Pollock Avenue is not something we can support and alternative solutions including closing the Pollock Avenue at Broad Street or leaving Pollock Avenue as is are solutions that would view as preferable outcomes. I stress again that it seems obvious to me that current proposal is based on flawed methodology regarding the views of Pollock Avenue residents being unsupportive to closing Pollock Avenue at Broad Street and a simple initial street meeting with residents of Pollock Avenue initially (given the unique set of

circumstances given residents had previously had to co fund their own street trees/street scape) would have given rise to solutions far in advance of the current proposal for the street.

### Speed limit

- ▶ 40km/h speed limit.
- ▶ A 40 kph speed limit would be sufficient.
- Grossly excessive, and a very poor use of council's limited funds. There are no significant advantages and numerous, costly disadvantages in these proposals, particularly for Battams Road. Why not try reducing the speed limit before committing to these costly, and frankly ridiculous, proposals?
- Has a 40 kph speed limit generally been considered for the area?
- I agree the proposal of implementing a 40km per hour speed limit would be beneficial to the area.
- I am concerned that my street (Grivell Road) will be the rat run alternative. Once a driver is off Broad street there is nothing to prevent speeding on Grivell Road. Also, I am concerned that all the drivers will do is turn left off Payneham Road onto Broad St, hoon down Broad, right into Beasley as well to get to Lower Portrush Road. My concerns with Grivell Road are also for Blanden and Dix Streets also. Please add a 40km zone or speed bumps.
- I disagree and I think what you have planned is over kill when a cheaper alternative such as a

- reduced speed limit would initial suffice.
- I understand you want to stop Marden as being a thoroughfare for the increasing traffic why not move the traffic lights on Lower Port rush Rd at the Beaseley Rd intersection, so that traffic congestion is reduced. Why don't you make the speed limit at 40km/h like at Stepney and Norwood? That seems to work for those areas.
- I would love to see speed limits reduced to 40km/h as an additional measure.
- I would prefer a lower speed limit be signed in this area, perhaps in conjunction with some devices.
- Instead of the expensive proposals it might be worth first introducing a 40kph speed limit for the area.
- Just reduce the speed limit to 40kph for several months and see if that works. It appears to work okay for Unley, Maylands, Walkerville.
- NPSP Council is proposing to undertake a financially expensive activity with no evidence of need to perform the work. In recent months, NPSP has determined that these streets should be reduced to 40kph in the interests of road safety. This change has not yet been introduced and therefore the impact of that speed reduction is unknown. The argument for the reduction to 40kph was that the streets would be safer and the risks of accidents reduced. NPSP Council is now proposing to use residents' rates to additionally undertake significant roadworks that may deliver no value above and beyond the reduction to 40kph. Some commentary on a small social media site about

The Avenues refers to the danger posed to unrestrained pets which are struck by passing vehicles. While I am disappointed to learn of the death of an unknown but presumably small number of pets, I also note the responsibility of pet owners to prevent untethered animals wandering on streets where the likelihood is significant of being struck by a vehicle at any speed. I feel sorrow for both the owner of a deceased pet and the driver of a vehicle that strikes an unrestrained animal on a public roadway due to owner negligence.

- Perhaps you could also suggest a police presence or speed camera to divert traffic and slow it down.
- Thanks for listening to my previous comments. I like these proposals much better than road closures.
- The entire neighbourhood should be a 40kpm speed limit.
- The following two point solution would be better (I) slow down vehicles on entering the general area (2) Impose a 40km/h zone from Stephen Terrace to Lower Portrush Road and ENFORCE it!! Explore ways for the Council to control the enforcement and retain the revenue? The solid median strips would be just too disruptive. Clearances between parked vehicles and the median strip would be inadequate overall for comfortable general traffic. One large vehicle associated with building work would cause chaos for local residents. Whatever else happens please leave Lambert Road alone. Very little rat running up and down the road apart from

- perhaps Payneham Road to First and Second Avenues. The Seventh Avenue dogleg is slow speed and not too busy and is only for a couple hours each working day.
- The proposed traffic management devices may not be the most effective option. Council should consider propose a number of options including traffic management devices, additional speed limit signs in local street, reduced speed limit on collector road and temporary speed detector and electrical speed signs.
- The traffic management proposal appears excessive (cracking a nut with a sledge hammer) and no doubt, very costly. I believe the most practical and sensible solution is to trial the reduction of the speed limit in all areas to 40kph with initial policing, either a SAPOL physical presence or cameras to deter speeding drivers and to reenforce in drivers' memories the speed limit change in the area. If success with speed reduction to 40kph has been successful in Unley, Walkerville and Maylands, then this must be tried first before the proposed expensive and disruptive changes to our roads is undertaken.
- There has been some comments made that reducing the speed limit to 40km per hour would resolve the issue in our area. I don't believe that would the answer, but only an hinderence to the locals that use the streets to get in and out for their daily routines. Residents would be dissadvantaged because of the influx of nonresidents using our streets to avoid the main roads. There are suburbs that have a number plate monitoring system that prevents this sort 'rat run'. I don't want to have to 'crawl' through

### MY SUBURB at 40 Km/h because of others!!

- There is a much simpler solution to any perceived speeding and traffic volumes. Designate to whole area as 40kph. Mount strategically located speed camera devices, liase with SAPOL to regularly monitor traffic speed.
- Yes. For me this issue is about speeding traffic, not trying to restrict 'rat runners' from driving through, as this only happens twice a day in the morning and evening. The rest of the time, the roads are not overly busy. I would prefer to see a simpler and I imagine less costly solution of reducing the speed limit in the area to say 40kph and policing it diligently with speed cameras, permanently if possible, particularly on Battams and Lambert Rds where the opportunity for speeding is greater. Then, if this doesn't work, it might be time to try other physical barriers.
- I suggest, to begin with, implementing a speed limit reduction from 50 kph to 40 kph as a starting point, which is also the cheapest option of traffic calming and reduce the risk to pedestrians.
- Introduce a 40km speed limit or speed humps instead of expensive infrastructure if speed is an issue.
- I don't have a problem with so called "Rat Runners" who are only trying to find another way to get to where they are going. It would be sensible to just have a 40km speed limit to cover the area. What I also can't understand is why our area is being targeted when people will still have access to the lovely wide streets in St

Peters, Joslin and Royston Park. Overall it seems like a large outlay of public money which in my opinion will only make the traffic management a problem for those other roads to where the "Rat Runners" are being directed. I support a 40km speed limit and minimum slow down areas and even a few more roundabouts but as a local resident I feel I am being penalised with these proposed plans.

- Perhaps just bring in a 40k zone to slow cars down.
- Perhaps making BATTAMS RD a 40 km road.
- Suggest you try the K.I.S.S. method. Drop the speed limit to 40kph, pick up some speeding fine revenue and this could all happen in a matter of weeks rather than months/years. How long does it take to get some 40kph signage put up???
- The implementation of 40 kph speed limit should calm traffic and reduce the risk to pedestrians.
- The particular issue of high traffic speed and volumes in Beasley and River Streets during peak hour can be addressed by a simple 40kph in those two streets alone.

### Unnecessary

- Cannot stress enough how utterly opposed we are. We have not come across one person in favour. It is not necessary and in addition to making people's lives harder will be a waste of rate payer's funds.
- ▶ Good intentions, but 100% over the top with

- additions on Battams road.
- I am not in favour of the current proposal and would like to see alternative options or see the road maintained as is.
- I applaud the efforts to reduce "rat-runs" and reduce and calm traffic, and no doubt much thought has gone into all the aspects. I especially appreciate the consideration for cyclists. However the result seems somewhat over-the-top. It will no doubt reduce traffic from rat-runs, but at some inconvenience for many local residents, such as myself. This is to some extent inevitable, even for those of us who are not currently adversely affected by the ratrunners, but who use these streets frequently for access between our properties and the nearest main roads - Lower Portrush Road or Payneham Rd. I trust the research has been done about how much traffic calming is necessary to dissuade a sufficient number of rat-runners, for the benefit to outweigh the inconvenience to local residents. Presumably as traffic volumes and delays inevitably continue to increase over time, people will have more temptation to resort to rat-runs, despite discouragements such as these, so that some "over-engineering" in the first instance is understandable.
- I attended the breifing at the community center, and was amazed at the traffic survey results for "Rat Runners". I expected that figure to be much considering for the amount of action being taken. My comment is that the survey called a vehichle entering Marden and leaving Royston park a "Rat Runner". But surely a resident of Joslin, who resides down 9th 10th and the

- areas toward the river are not "Rat Runners" but simply taking a journey to there home. Are these people supposed to drive along Lower Portrush Rd to Payenham Rd the choose a street that goes through to their home. It is not possible for these residents to get to their homes without passing through Royston Park. Which takes you Rat Runner number even lower. To me this entire process seems to be based on a false assumption. I do agree that A lot of traffic passes along Battams road and Sixth Avenue but is it a it a lot more than just residents of the area bounded by Lower Portrush, Payenham and Stephen Terrace and the River?
- I believe there is absolutely no changes needed to the local area. The community are respectful and drive at the correct speed limit and any attempts at trying to slow down or obstruct motorists from the area come from elderly residents who are misconstruing speed limits and how fast cars appear to be going (I know this from personal experience and interactions!). Please don't waste government money on inconveniencing our community.
- I fail to understand why this is required at all, and question 1. How many pedestrian or cyclist accidents have been reported over say the last 5 years? I would suugest, very few if any 2. If speeding is the concern, then institute enforcement of the speed limits. Residents obey to the best of my understanding, so it is the rat runners that need to comply 3. On most days, there are barely any pedestrians or cyclists using Battams Road. The majority of the traffic comes at peak times in mornings and evenings,

- caused by people taking short cuts through our neighbourhood - not ideal, but not that big a problem all the same 4. Battams road is a delightful, wide, tree lined street that we all enjoy. Please don't ruin it for everybody.
- I have lived in Marden since 1975 (first in Grivell Rd and now in Willow Bend) I have no problem with the cars driving through (at 40km would be better). As a local resident I am going to be inconvenienced and have access to my home blocked. The lovely wide streets of St Peters, Joslin and Royston Park will not be impacted at all. A 40km speed limit would be better.

I have enclosed a written version of my response to your survey on the planned traffic management designs for Marden and Royston Parle. Please be advised that I did fill a survey on line but was unable to save a copy for myself and received no acknowledgement to say that you have received it.

I have lived in Marden since 1975, first in Grivell Road and now in Willow Bend. My home backs on to Beasley Street. My overall impression on the traffic management proposals is that it will block my access to many of my local streets especially the plans for Battams Road. It seems to me that the ""problem"" is just being shifted to other streets.

I can see sense in some of the proposals e.g. pedestrian island on the comer of River St and Lower Portrush Road and a pedestrian island on the comer of Beasley St and Lower Portrush Road as well as the Wombat crossing near the retail area on Battarns Road. I can even live with some of the angled slow down

- points and painted median strips, however the total blocking of Battams Road will impact on those people who live there e.g. backing trailers and caravans etc. as well as access to our local community. "
- I have lived in the area for 20+ years and have never observed or had an issue with excess traffic through the streets. This whole Traffic Management Device Installation proposal in Marden and Royston Park is a complete waste of rate payers money. It seems that a minority of residents, who probably don't venture out of the neighbourhood have complained about excess traffic through the area. I only see locals and their visitors driving through the area. This proposal will create a problem for locals who generally do the right thing by adhering to road rules when driving. By having all these devices installed, it will just annoy local residents rather than solve a problem, which in my opinion, is not even a problem!
- Is this area really used as a shortcut through the suburbs? I have noticed excessive speed on that lovely straight road which is Battams road but the other changes seem a bit overdone to me.
- It seems to me that as a resident in Marden since 1975, initially in Grivell Road and now at Willow Bend, that we are the ones who will find all these measures inconvenient. My place backs on to Beasly Street and I don't have a problem with the amount of traffic coming through. You only need to have a 40km speed limit to assist with traffic management, and perhaps a few extra roundabouts on Battams Road not denying locals the access to our local streets.

Other than the few areas I have mentioned above I can't see the point in spending so much money for a problem which I do not believe will be fixed by all the restrictions that are planned. It will only shift and intensify the problem in the other streets that people will need to use instead of the current situation. The lovely wide streets in St Peters, Joslin and Royston Park are fabulous as they are and they are not affected by plans of slowing down the cars. Why are these measures being directed to this small section of Marden which, other that Battams Road, already has narrow streets. There seems to be negative connotations put on people i.e."Rat Runners" driving through but all that will happen is that others will be impacted by the proposed solutions. Once again I will point out that reducing the speed limit to 40km would be a more sensible solution. Also, as a resident in Willow Bend, it is hard for our guests to find a park nearby, so I am against further disruption to parking in the proposed areas.

- Leave it all as is, there are no great problems as is, lots of problems if change.
- No problem. Leave it alone. Really don't see the rat running but even if there is so what. That's what roads are for. You will just force people onto main roads and make them even more congested. Stephen terrace is already a nightmare especially if you want to turn right.
- Not sure whose problem you are trying to solve here. If you are trying to reduce traffic on Battams Road - this should not be done at the expense of all of the ratepayers who rely on access from River Street. Have there been any

- accidents that would trigger all this work?
- Overall I think the whole situation is a joke and the streets & roads of Royston park & Marden are Perfectly Fine the way they are I have lived For 24 years and and we never Had an Issue so I OBJECT TO TO ANY ANGLED POINTS SLOW POINTS / BUILDOUTS / WOMBAT CROSSING ETC. in our area
- ▶ The number of changes proposed seem unnecessary and will cause a greater deal of disruption to local residents. Slowing traffic in built up areas also causes congestion, and therefore increasing the difficultly to cross the street or make right-hand turns safely. Creating congestion in one area will then move the problem to another area of the suburb/s - people will find ways to avoid the parts they don't like. Are you going to install "devices" on every street to combat this? Council funds would be better spent addressing dangerous intersections, such as Payneham Rd and Stephen Tce, where there is an accident or close call almost every week. The most recent was only last night - 14 March around 5pm. Please find more constructive ways to utilise council funds.
- There is simply no need for this. The money could be spent elsewhere and if we gauge the current condition of the new refurb median strip on St. Peter's St it would end up look worst then it currently does. The median strip on St. Peter's St has become full of weeds and rubbish.
- This is a complete outrage and i'm disgusted to even see and hear about this traffic

- management plan. You clearly have taken no consideration for the locals and whatever learning challenged people came up with to this plan are a complete disgrace. LEAVE THE AREA ALONE.
- This proposal is, simply put, absolutely ridiculous and I cannot believe that our tax paying dollars are being wasted on this rubbish. Deal with the street that is making the complaints, and don't punish the rest of us. If they're not happy, they can sell and buy a house elsewhere. Why are we dealing with an issue that doesn't exist? There have been no accidents on these streets, nor mishaps so what is the issue other than people using the roads for what they're supposed to be used for? TRAVELLING!!!! This bandaid fix will not solve issues only create more. Do better.
- Traffic is fine. As a local resident, I have no concerns that require intervention.
- Traffic nuisance is part of the life here and we can learn and adjust our life accordingly. Because of few incidents let us not try to solve a problem that is minimal. FYI I had one of my cars parked in front was hit by a motorist travelling thru' because drug abuse and has got nothing to do with the traffic and I am not in favour of changes just try and discourage passing motorist to use Battams road. Thank you Kindly.
- What percentage of the total number of residents affected by these proposals do the previous respondents to community consultation represent? We have been told the decision to vote for proceeding to this point in council was based on a "narrow majority being

in favour of traffic management changes" in the previous round of consultation. I do not believe that those who participated represent a majority of residents. Nowhere have we been informed of how many people actually respond to these surveys and consultations. I believe this proposal stems from a vocal minority who have for years been lobbying for restricted access to these suburbs by people they perceive to be "rat racers" taking short cuts to avoid the problems posed by the major intersection of Portrush and Payneham Roads. What does not seem to be considered is the impact of a very large urban infill development along River Street and the contribution of that increased local population to increased traffic volume in the area. particularly between River Street and Second Avenue during peak hour. Wherever the traffic is coming from the streets are only busy for a short period of the day and it does not pose enough of a problem to warrant the draconian level of over engineered traffic management structures proposed, especially along Battams Road, where access by residents to their houses and to every street except 6th and 2nd Avenues will be blocked by the median strip. I am deeply concerned that the repeated need to double back on every trip into and out of the area and the number of people who will have to do U turns to reach their homes will exacerbate traffic congestion not ease it. I am also concerned by the squandering of council rates on the building and maintenance of numerous garden beds on these roads when there are many roads in the area that need a surface upgrade.

Why spend our money for something that

- doesn't need to be fixed.
- I live on Beasley St which is listed as one of the higher traffic areas, and I rarely have to wait for more than one car when trying to back out of my drive. This is a solution for a problem that locally doesn't exist. If 1st Ave people are unhappy, then multiple speed bumps along that street would be the easiest solution. Making build-outs on wide roads where there is 2-way traffic (9th, 6th, 32nd, 1st Aves) would make more sense than obstructing already narrow streets, but there are no controls outside of Marden being proposed. Utterly ridiculous. There is apparently a plan for introduction of 40kph residential limits at the end of the year city-wide, making many of the safety/calming concerns even less valid.

### General comments of support

- I) This is only MARDEN area traffic management it will not calm traffic speeds through-out the connected areas of Royston Park, Joslin and St Peters, bounded by Payneham Rd and Stephen Tce. It is mis-leading to call this "Marden & Royston Park Traffic Management Stage I" 2) GET A MOVE ON it is 2024 there has been traffic issues for I0+ years. Council needs to move with the times and better allocate capital to where it is needed. 3) The "painted" medians are a waste of time and ugly. Garden beds improve separation, provide
- Although a resident of St Peter's I am affected by the huge volume of passing through traffic that goes down First Avenue where we live. I

- think this plan is an excellent way to overcome this and would love to see it implemented tomorrow!!
- As a former resident of the area, I am impressed by the Council's proactive approach to traffic management in this area. The proposal makes these areas attractive places for residents and others to utilise, given the landscaped median, careful consideration to traffic management, and pedestrian / cyclist friendly walkways. With so many families and children around (particularly given the schools) it is important that the Council continues to foster a safe and welcoming environment.
- Excellent plan and the Council should be congratulated.
- Excellent proposal. After moving into the area in December 2023, we have noticed significant through traffic from Payneham Road down Battams Road through Beasley Street and River Street to bypass the traffic lights on Payneham Road and Lower Portrush Road. We welcome any measures to mitigate and reduce the through traffic. We noticed that this was Stage I of the plans - are there tentative plans for Stage 2 and beyond that can be shared to local residents?
- Fully support all changes. While they will result in minor inconveniences for resident motorists, they will improve the livability of the suburb for families, pedestrians and cyclists. Based on the concept art should also improve the aesthetics of the area. It would be good if this opportunity could also be taken to extend the paved

- footpaths to the end of Battams Rd / Payneham Rd intersection.
- Fully support the changes despite minor inconveniences. Further consideration of completing paving on battams would be appreciated. Hopefully the vehicle data will be repeated post any changes.
- Denerally I think the Council have done a good job with the planning to prevent the 'rat-run' from major roads, and appreciate the effort to prevent the problem. I attended the meeting at the Payneham Community Centre and noticed quite a few of the 'wingers' don't even live on Battams Road, Beasley Street, or River Street, where the traffic problem is?
- Given that residents don't want River Street closed to through traffic, the proposal for angled slow point landscaped with single lane for vehicles is an excellent compromise.
- Glad this is being worked on. The speed and volume of cars rat running on River St is extremely high. And the drivers are aggressive and rude when you maintain speeds appropriate and reasonable for a residential street. Drivers have yelled profanities at us when we are driving too slow for their liking on River St. This is a super project that is much needed for safety.
- Happy with current proposal, regardless something needs to be done in our area urgently.
- I am in favour of all suggested changes outlined in the Information pack - Marden and Royston Park Traffic Management Stage I.

- I am urging that these proposals are adopted in full, and that construction begins as soon as possible. The traffic situation is unbearable for residents of Beasley during peak traffic periods. During other times it is nothing more than a racetrack.
- I believe these changes would have real impact on through traffic and I support the proposals as set out.
- I have been noticing a clear division among those who support this and those who don't. The ones that don't seem to be misinformed and do not understand fully the benefits of this change, other than to slow down the traffick. There are all these other positive outcomes from it that should be expressed by the council to help with this transition. Moreover, I hope traffick management during roadworks will be well regulated because parking on battams street is hard as it is and I feel road works may make that a bit more challenging.
- I like it a lot to reduce through traffic, which is excessive and noisy (as I live at Battams/Beasley corner!).
- I look forward to seeing this completed. It is needed in this lovely residential area that is no place for speeding drivers. It is not safe for children. Thank you.
- I really like the plan, which I think will have a positive impacct on reducing traffic in our suburb.
- I repeat all in Battams Rd section. I implore you (and politely beg) to have this plan implemented. No plan to deal with what is a definite traffic

- problem comes without 'cons' (opposed to just pros). People need to understand this and live with compromise. I am more than happy to live without being able to turn right out of my driveway (which is currently 90% of time) to receive the obvious benefits of the proposal. Lastly, please remember the haters always scream the loudest. They are often a misrepresentation of the view of the whole. The no voice is loud while those who are agreeable will not speak up and with the same energy. Thank you for all you have put into this.
- I support proposal.
- I support the greening of the area also, akin to Ninth Ave and St Peter's St. The greening with plants and flowers in these areas has significantly improved the appearance of these areas, and I hope the same can be done for Marden and Royston Park.
- I support the plan.
- I think the other improvements would be beneficial however the buildouts in Battams road would majorly slow down traffic
- I think the overall proposal is a great idea.
- In general I'm in favour of the proposed management conditions.
- Increasing the amount of mature trees on Battams Road will be more aesthetically pleasing, and more to the standard of the avenues.
- It's great to see changes being proposed to increase rider and pedestrian safety in the suburb.

- Keep up the good work.
- Long awaited for and will make others want to relocate to our area. Currently it feels like a racetrack, rat run and very unsafe especially at peak hour times. Hope the works progress as quickly as possible.
- Look I think these solutions (except for the emu crossing) are a good attempt to deal with the long standing traffic issues. My current concern is that the retail area owners and current tenants appear to be coordinating submissions to knock down the idea of planted median strips and crossings this does not really take account of the reality of Battams Road given that they are in location for a limited number of hours. Hopefully there submissions will not have a greater weighting than those of residents. Thanks for everyones work.
- Looking forward to a new landscaped Battams Rd and slower traffic in our area.
- Love it. Appreciate the work being done to reduce car dependency and increase walkability and cyclability. Don't listen to the nimbys.
- No more comments & totally agree with all the proposals.
- Please build these proposed slow points ASAP, since we have been waiting them for 5 years. By installing them you will save lots of native birds, since speeding cars hit and kill hundreds of them each year. Kind Regards and big thanks.
- Proceed asap.
- Sooner the work starts to solve the issues the better.

- In Thank you for listening to the residents.
- Thank you for trying to alleviate the dangers and noise of speeding drivers.
- Thank you. We as I'm sure many in the adea are excited for this to proceed.
- The large volume of traffic along Second Ave and Battams Rd, as estimated by Council, over 3000 cars and trucks is having an effect on residents health (air pollution) I have a lung condition which aggravate it. At certain times we cannot open our windows. Most cars speed down Second Ave, having no regard to safety, and lastly the roundabout corner of Battams and Second is an accident waiting to happen. A restriction suggesting an angle slow point on Second and First Ave East of Lambert Road would slow down traffic and restrict it considerably.
- The whole of the proposed plan is appropriate and will greatly alleviate the use of first Avenue and Battams Road and other streets in the area as a shortcut to avoid the use of Payneham Road and lower Portrush Road. We believe the plans are ideal and overcome the current problems of excess speed and noise.
- There are too many speeding cars and trucks in the area taking short cuts from the intersections. Needs to be managed better than it is now.
- These measures, along with the proposed 40kph limit would greatly improve safety and reduce unnecessary through traffic, but the speed limit would need to be actively policed when introduced and then at irregular intervals ongoing. Hopefully the easier and quicker parts

- of the plan will be implemented quickly, things like concrete centre line sections to stop corner cutting. This has been a problem for many years, it is great to finally see it happening, the sooner the better.
- Very supportive of making streets safer for children and older people. Current speeding cars on these roads are very dangerous. More trees and plants will be great for the environment. Please go ahead with plans as soon as possible!
- We look forward to the changes, anticipating big reducing in the hoons that speed down Battams Rd from 2nd ave roundabout and screech into Beasley Street.
- Yes to the proposal. Sooner the better.
- Overall I welcome these changes. I supported this proposal in 2022. These changes will hopefully make the environment more hospitable to live in and more attractive too. It would seem some drivers are not very considerate to how they drive through someone's neighbourhood. My parents live on First Avenue, Royston Park I hope they get some improvements as well.

### General comments against

- Absolutely terrible decisions when residents of this area have been complaining about the same problems for years and we are yet to have them fixed. It is ridiculous.
- Scrap the Battams Road proposal and amend.

### **PHONE COMMENTS**

- In an information pack, including examples of similar devices built elsewhere in Adelaide would be beneficial. All information should be provided in hard copies.
- This is the first time we are hearing about this project and we did not receive any notifications in 2022. This project only benefits residents in Joslin and any residents outside of the immediate area should not have been consulted. Hard copies of the consultation materials should be provided to all residents.
- Interested in technical background to this study.
- I want to see what residents actually wanted this project? It is not plausible that anyone would want these devices. Movements of the residents will be restricted, you are hammering and compressing them. We should not be penalised, we are not the problem. The project will cause traffic increase in Grivell Road and this is of major concern.
- People have a difficulty reading extensive technical information, they do not really understand the drawings. The speed or volumes of traffic are not really an issue. Speed reduction to 40 km/h and mobile speed cameras would solve all the issues. I oppose installation of devices.
- I am very supportive of the proposal how fast can this be implemented? I am very keen to see this completed. This is so great that Council is proceeding with local traffic management, it is about time traffic was calmed in our grea.

- Everything is connected of course we need changes to Battams Road for the whole scheme to work. I recognise that roundabouts are not great for cyclists. There are general safety issues in this area and sometimes cars travel here at 80 km/h. Traffic calming will be great.
- I am fully supportive and think that inconvenience is minor compared with the benefits. Well done to Council, obviously a lot of thought has gone into this.
- I am very confused about the leaflet received, which ridicules the proposal why is traffic calming not supported? The proposal will slow down the traffic and will make the area better, people should not be winding up others against it. I am supportive of the proposals.
- You also need to address annual Christmas congestion associated with Christmas lights, it is impossible to get through and the situation will get worse. I am a cyclist and a motorcyclists and I will much prefer additional roundabout in the area, like in St Peters, not the median or slow points.
- I was at the information evening last night. I just wanted to say that I thought you handled it really well, given what I thought was not a very good atmosphere from residents. You certainly did a great job and I think it's a great traffic management idea except for one thing in Battams Road. Well done, OK? I just wanted to send my support.
- I am supportive of the proposal. Something needs to be done: cars are going so far, they are screaming now. Cars are just screaming past.

- Wanted to find out about implementation of 40 km/h what is the timescale, is it a confirmed project, when will it go ahead, can it halt if LATM project does not go ahead. Some people drive at 80 km/h down the street. Can the Council not enforce the speed limit? Arabella Court near Tippett Avenue these residents drive very fast and do not slow down at all. It's them we need to worry about.
- I have great concern about the traffic changes in Grivell Road Marden. All you are doing is creating a rat run along some streets by forcing traffic from other areas. The cost of all this change is enormous when there is an effective way of managing traffic by reducing the speed limit to 40kph which has been effective in other suburbs. As well, the raised humps are another option. The cost of your extravagant proposal is ridiculous when apparently funds are scarce. I oppose this change vehemently as it will convert what is now a peaceful and relatively quiet street to a very busy short cut.
- The community does not give a damn about any changes. We do not find people speeding here, so people are driving under 40 kph. Council will implement stuff here no matter what, won't they? They won't listen to us. Most people here are not interested. I hope the Council will make the right decision here. I hope they will leave it as it is. Hardly anyone crosses Battams Road. If they do, they look both ways.

### WRITTEN SUBMISSIONS

This section contains received written submissions. Those provided in editable formats have been integrated into the report. Submissions in PDF or other non-editable formats have been appended at the conclusion of the section.

Note that personal information was redacted from the written submissions wherever possible. Redactions in the report are denoted by the following symbol: [...].

### Sent: Monday, March 11, 2024 11:11 PM

To:

Cc: Townhall <a href="mailto:Townhall@npsp.sa.gov.au">
Subject: Royston Pk Marden traffic plan consultation feedback</a>

I am writing to provide my feedback on the proposed Marden and Royston Pk traffic management plan. I am strongly AGAINST the proposed package.

I have lived ...[in] Royston Pk for 6 years so I am directly impacted by this proposal. Before that I lived for a number of years on Dix Avenue, Marden and I have lived in NPSP my whole life. I [...] make frequent trips within our local community including twice daily to school (Walkerville primary). Along with our elderly neighbours, parking out the front of our houses and ambulance access is very important to us.

Along with many residents, I did not support

blocking off River St at Lower Portrush Rd as I believed that would be too great an inconvenience to local residents including myself. I agreed with the proposal of landscaped traffic slowing devices at that time, but when I read this latest information package I was shocked at the extent of the proposal. It feels incredibly heavy handed for the "rat running" problem and will cause major inconvenience to myself and other local residents. Also I voted for traffic SLOWING devices, not BLOCKING devices that prevent turning. These are two quite different propositions in my opinion. I am also concerned by the number of parking spaces lost.

I am not opposed to installation of some landscaped kerb protrusions and one lane angle slow points. However the proposals that I am most strongly opposed to are the blocking of almost all right hand turns along the length of Battams Road, and the loss of parking spaces along Battams Road. These two things will be a MAJOR inconvenience and frustration and feel hugely out of proportion to the problem being addressed.

I am surprised that some alternative options don't appear to be being considered eg:

- median strip down some of Battams Rd with roundabouts rather than blocking off right hand turns (similar to St Peters Street)
- 40kmph zone within the suburb and then reassess traffic once this has been implemented
- Consideration of not allowing right hand turns from Lower Portrush Rd to River Street from 7-9am on weekdays via a sign rather than physical blockade, with policing of this. And then reassess after some months. I would not block

Beasley St as well, I think residents have to have at least one option to get into their own suburb rather than having to join a long queue at the Portrush/Payneham intersection

Our pocket of Royston Park and where I previously lived at Dix Ave Marden is already somewhat difficult to get to with limited options to turn in off Lower Portrush and Payneham Roads. I think "rat running" could be addressed via only a few single lane slow points (say two in River St and one on Beasley St) and a 40kmph zone, rather than this much more restrictive and obstructive proposal. If this package were implemented it would be a big inconvenience to residents and I would be quite concerned about ease of access for emergency vehicles. I realise the document says multiple measures work in concert with one another but as a package it feels much too heavy handed and I am opposed to it.

I sincerely hope my feedback will be taken into account.

Sent: Wednesday, February 28, 2024 2:45 PM

# MARDEN AND ROYSTON PARK TRAFFIC MANAGEMENT DESIGNS SURVEY

5. Please share your comments regarding the traffic management proposal for Battams Road.

Thank you for the opportunity to comment on the Marden and Royston Park Traffic management designs survey. [...]

In formulating this report we have consulted the tenants of the retail centre who are in agreeance with the following points.

Please be aware that the centre operates as an important community gathering point due to the tenancy mix. We are of the opinion that the TMP in relation to the 3 points outlined below will disrupt this vibrant social and trading hub in a negative way.

I would like to direct your attention to the following concerns that I will further elaborate on, namely:

- The proposed location of the wombat crossing
- A section of the proposed landscape kerbed median
- · Rubbish collection constraints

1. The proposed location of the wombat crossing means the removal of 6 car parks, which is extremely detrimental to the continued operation of the retail centre. These car parks are used by retail customers who frequent the shops. These car parks are also used by some service vehicles to load goods through the front of the shops. We believe the majority of customers drive to this location based on our tenants.

Our current tenancy mix is: Café, Hairdresser, Beautician, Eyebrow Technician and Maryannes Kitchen (Meal delivery service). These tenancies rely heavily on customers that frequent the centre by vehicle and require these retail spaces to park in. Included are elderly customers that are mobility impaired and rely on these close short term parks to access the hairdresser and beautician.

Included are Meal delivery vehicles which require these car parks for quick loading and dispatch of their food to their elderly clients in the area.

There are no other retail centre car parks in the area. None on Addison and none on Sixth Avenue. There is currently no retail parking within the shopping centre as these parks are used by the tenants to avoid crowding the retail street parking.

The roundabout already causes a restriction in speed due to its natural function, so a wombat crossing is not necessary. This area also has very little pedestrian traffic in general.

Alternative: No wombat crossing in proposed location as it removes the retail car parks and is unnecessary for slowing down traffic. If it is still required move it further South to T3.

2. The proposed landscape kerbed median (8m section) immediately in front of the retail centre driveway. This will inhibit service vehicles (trucks) loading and unloading goods via the retail centres driveway / loading area on Battams Road. They use the width of the existing lane including median strip (where a section of the proposed landscape median will be) to manoeuvre and reverse into the driveway.

There is also a stobie pole on the edge of the driveway. I am concerned that service trucks will have difficulty avoiding the stobie pole when reversing into or out of the retail centres driveway should there be a 2.6 metre wide median strip located at this entry/exit point. The reduction in road width will dramatically affect ther manouverability.

Alternative: Instead of a landscaped kerbed median, have a flat painted median in its place for approximately 8m to allow the reversing and manoeuvring of trucks in and out of the retail centre driveway (loading area) on Battams Road.



**3. Rubbish collection constraints on Battams Road.** Please be aware that the centres rubbish bins are collected on Mondays and that there are as many as 10 wheely bins on the footpath. This service will be severely hampered by the construction of the 2.6 median strip and the wombat pedestrian crossing.

### Sent: Friday, February 23, 2024 2:00 PM

Here is my thoughts on the Proposed traffic management solutions for Battams Road Royston Park.

I would assume that you and your company did not come up with this plan all by yourself without some input by the NPSP council.

The proposed plan is not what we were originally shown in 2021 and 2022. They were unacceptable then and more-so now.

I have lived in Royston Park all my 66.5 years and have seen Battams Rd from dirt to bitumen and many changes over the years, mostly for the good. I currently reside in [...].

I have spoken to many people since the letter drop came to us explaining the new proposal and haven't seen anyone agreeing to this current proposal. This proposal has just impacted and severely hampered Royston Park residents on how they can use Battams Road, all for the sake of Rat Runners and some speedsters.

I agree in some part on what you would like to do on Battams rd but not allowing people to do any Right turns onto or from Battams Rd is unacceptable. You pride yourself on your Holistic Street Design and considerations, but unfortunately for Royston Park and Marden residents this falls well short. This Traffic Management Solution you have proposed was never mentioned to residents before or proposed off in a drawing that I can remember, only closing off Battams Rd and River Street was proposed and all I spoke to were not in favour of it then. I am unsure how the council, in their words exactly (400 survey responses relating to this stage of the community consultation and the majority of the respondents were in support of traffic management devices in order to address

safety concerns.) I'm sure the majority of residents in Royston Park and Marden wouldn't agree to any currently proposed road closures or any closures to manage this so-called Rat Runners issue or Speedsters.

What has also been misleading to residents is, again in their exact words. The Council is now at the stage of installing these devices. So, for us to review your proposed traffic management designs and provide comments is not going to do us any good, there mind is set now. This consultation with the Council has been misleading/dishonest from the get-go and by rights the local member of government should be informed. Maybe this might be a next step if the installation issue is not halted before a proper consultation meeting with residents is undertaken.

Many voters/residents are not in a position to make email responses or access the internet to get more information or respond. Why was there not a proper package sent out to all residents with the full proposed design not just a bit of it. Since the council letter was given out, all the people I have spoken to were not aware of the major road access closures and I have had to explain it to them along with other issues. To put it bluntly THEY ARE NOT HAPPY.

As said, I live in [...] and this problem of speedsters past my place is virtually non-existent. Yes I do get the occasional one, but so does every area, only noisy motor bikes and cars doing quick throttle ups to legal speed is more the problem. Rat Runners do not worry me as it is low volume.

Where are the actual figures for;

- 1. Where did most of the complaints come from. No Names Please.
- 2. What are the actual numbers for and against.
- 3. How many voters agreed with the road closures.
- 4. How many voters agreed to the speed restrictions.
- 5. How many voters agreed to Angled slow pointlandscaped with Single-Lane for Vehicles, buildoutlandscaped.

Most resident in the new housing units on River Street have complained about the speedsters and Rat Runners, and if they did their homework before buying into this area would have known that River Street is a commonly used road for traffic along with Beasley Street to access Lower Portrush Road, Marden, Royston Park, Joslyn and St Peters to Stephens Terrace.

All people Rat Run, who wouldn't. It's common to bypass traffic lights in busy periods down, side streets into suburbs or to get from A to B quickly. Anyone to say they don't do it are being deceitful.

I worked as a heavy diesel mechanic for 23 years and then moved into the DIT Radio Room for 25 years till I retired just over 3 years ago. In that job I had to issue traffic signal and road lighting faults out to Contractors statewide and Department Technicians daily for Council Sites and DIT sites along with many other duties. Part of my duties was reading Intersection connection charts, duct drawings and signal drawings, road drawings. I also organised having them updated if required along with personally updating our asset register systems for all DIT road assets.

I have seen some bad designs in that time and many good complex drawings of intersections from Prelim to As Built such as the ACH, T2T, Northern Expressway, Northern Connector, Southern Expressway (stage I @ 2 to current) etc.

I know Battams Road is not a DIT road and is a Council Road. But I think this is kneejerk proposal that only suits the residents of River Street. From the Northern side they will have no issue accessing their homes from Lower Portrush road or via Broad Street. Access from the Southern side will be via Ninth Avenue up Battams Road to River Street. Or down Sith Avenue to Addison Rd left onto Tippett Ave to River Street. Everyone else suffers.

You have now closed any R/T traffic into River Street from or to Battams or from Seventh Avenue.

You have effectively now created another headache, By.

- I. Having "So-called" Rat Runners that turn into River Street from Lower Portrush Road go down Broad Street into Addison Avenue increasing their traffic flow exponentially.
- 2. Having "So-called" Rat Runners that turn into Beasley Street from Lower Portrush Road turn right onto Broad Street or Caleb Street Across Grivell Road to Addison Avenue, now increasing those residents traffic flow exponentially as well.
- 3. If I was a resident there, I would be livid. You need to keep River Street open at Battams Road along with Beasley Street, No Exceptions.

I have no issues with slowing down speedsters but what you have done in Stage I of proposed 3 stages is unacceptable and will devalue houses not, increase value due to side road access issues from Battams Road or to Battams Road.

The proposed plans will inconvenience the many residents of Marden Royston Park more-so than the very few Speedsters and Rat Runners. Just imagine trying to back a trailer, boat or caravan into a driveway if these changes are made on Battams Road.

If you go ahead with the proposed traffic management solutions for Battams Road once motorists have crossed over Battams Road onto Sixth Ave or Second Ave roundabout all bets are off for speedsters. Will Lambert Road be the next victim to this madness.

Would be very interesting to see how many River Street residents complainers come off Stephens Terrace along side streets to access their homes or even Hooking Avenue to Stephens Terrace, rather than going along Payneham Rd down Lambert Road or Battams Rd. To me that is being hypocritical. If I can make a solution, Do nothing, I'm happy the way things are at the moment. Or if it must be done??

- I. Install the Wombat Crossing (No Flashing Lights), That's a good Idea for older people accessing the coffee shop.
- 2. Put in Angled slow point-landscaped with Single-Lane for Vehicles. Also see dot point 6.
- 3. If Possible, Remove Angled slow point-landscaped

with Single-Lane for Vehicles in Beasley Street, that street is narrow as it is. that street needs to have heavy vehicle access. Installed slow points will impact those vehicles that are required for Building materials, and Semi-trailer deliveries.

- 4. If Possible, make larger Angled slow pointlandscaped with Single-Lane for Vehicles in River Street that can handle heavy vehicle access and Semi-trailer deliveries. Vehicles that are required for Building materials into building sites.
- 5. Remove the Median Landscape at the Payneham Rd Battams Road intersection, that will be dangerous just have Median-Painted. That is a busy turn into Battams Rd.
- 6. Install 100mm x 6m raised pedestrian crossings between some side streets with Buildout-landscaped. Make sure they are far enough away from the intersection as to not impact turning semis and long heavy trucks turning into or from Battams Rd.
- 7. Make sure Buses are not impacted when doing Buildouts-landscaped.
- 8. Install mobile speed cameras operate in this area signs.
- 9. Install Appropriate Speed Signs, preferably 50k but 40k maybe best with all the 100mm x 6m raised pedestrian crossings installed.
- 10. Don't over complicate the Proposed traffic management design and follow the KISS principle.11. We do not need an overpriced high maintenance expensive Median Landscape on Battams Road with side roads blocked!!
- 12. Keep the side Street Right Turns accessible from Battams Rd and vice versa!

### Letter received on 14 March 2024

# Marden and Royston Park Traffic Management Plan

[...]

We have lived in River Street since 2014.

Since moving to River Street, we have noticed that it has a high flow of traffic, given that it is one of only two roads linking the suburb of Marden with Lower Portrush Road and has a high number of medium density housing units on its northwestern side.

Although we have noticed that drivers sometimes speed through the street between Battams Road and Lower Portrush Road, the inattentive and careless driving by our neighbours within the housing units northwest of River Street is more concerning to us than through traffic.

I note that, as part of the Marden and Royston Park Traffic Management Plan, an angled slow point is proposed to be placed directly in front of my property. I wish to submit a strong objection to this proposal for the following reasons.

### 1. Parking

Locating a slow point outside our property will mean that my wife and I will be unable to park outside our house. Our dwelling has only a single garage and over the course of the day both my wife and I come and go frequently due to various school and work commitments, and it is more convenient for us to park on our driveway and within the parking bay outside our house instead of entering and exiting the garage for short visits to our home. Also, we

have three young children, one of whom has special needs (receiving NDIS support) and we need to park as close to our property as possible to ensure their safety. Our daughters have a tendency to run away and on more than one occasion one has run onto the footpath and road (given that they outnumber us) and the prospect of having to park across the road or further down the road raises serious safety concerns for us.

### 2. Safety

The design of the proposed slow point will direct all through traffic to use the section of the road directly in front of our driveway, given the angled nature of the device. This concerns us because we have to reverse out onto River Street, potentially into the path of all vehicles. This places us in danger every time we exit our property. Also, given that between 400 and 600 vehicles use River Street in peak hour, statistically this leaves us with only 6 seconds to reverse into a gap in traffic (but probably less of a time gap between cars given that they will have to slow down to drive through the proposed device and will expect us to give way to them). I honestly don't see this is as safe or workable from an accessibility perspective.

I note that the design of the slow point includes a bicycle bypass. As a real estate agent, I am no expert on the design of traffic control devices, however I have done some internet research into best practice for bypass design at slow points and have come across direction from Western Australia ("Planning and Designing for Active Transport in Western Australia - Providing for Bike Riding in Local Area Traffic Management Schemes") which states that

"cycle bypasses should terminate after a motor vehicle has straightened (my emphasis) and is back in its normal position on the road". The photo below from this document illustrates the hazard. The proposed design for River Street appears to be inconsistent with this design advice and this may constitute a significant risk for Council should the design illustrated in the consultation concept plans be adopted.

Source: Main Roads WA (2019).

Source: Main Roads WA (2019).



### 3. Amenity

The proposed slow point will require vehicles to slow and accelerate adjacent our property, which will create noise impacts (braking and exhaust) as well as potential for crashes and loss of control (of vehicles). All of this will impact our sense of safety and the enjoyment of our property.

### 4. Property value

As a real estate agent, I know full well that

availability of on street parking significantly contributes to property value. By removing parking, the Council will devalue my property with no compensation proposed. This is deeply concerning to me and, should the Council resolve to proceed with this scheme, I will investigate all legal avenues available to me to redress any loss incurred.

My family therefore has multiple reasons to oppose the proposed traffic management scheme for River Street and I urge the Council and its consultants to have regard to the following statement contained within the "Traffic Management in Marden and Royston Park - Community Consultation and Recommendations" document:

"Local area traffic management initiatives need to consider all street users, including all types of vehicles, access/service requirements".

I don't feel that the proposed scheme considers the impacts to my family (including our access requirements) and alternative options should be considered.

Please feel free to contact me if you'd like to discuss this matter further.

### Letter received on 29 February 2024

As was mentioned in our phone call, I am concerned about a pedestrian crossing being installed at the front of my property. This is because I currently have no driveway to access the front of my property, and was considering putting a driveway, - next to my neighbours fence [...]. A pedestrian crossing would prevent me from doing so.



1 5 MAR 2024

CITY OF NORWOOD PAYNEHAM & ST PETERS



14th March 2024

Chief Executive Officer
City of Norwood Payneham & St Peters
175 The Parade
Norwood
South Australia

Dear

### MARDEN AND ROYSTON PARK TRAFFIC MANAGEMENT STAGE 1

Thank you for once again allowing the community to 'vent' their anger; against what paid consultants think, as opposed to what long standing members of the community know.

I am now in my forty-sixth (46<sup>th</sup>) year of residence in First Avenue, and in Second Avenue one has whose residence eclipses that of mine in Royston Park. Our combined knowledge of the area is far greater than any paid consultant.

Except for Pollock Avenue, Addison Avenue and Part Broad Street (Adelaide Metro Bus Routes) the comments made in this submission relate to the total area being covered.

### **MEDIAN STRIPS**

As I mentioned in my submission of 29<sup>th</sup> April 2022 <u>I am against any form of Median strips whatsoever</u>. What I said then is repeated below.

"We are talking about residential streets, and in these areas there exist many properties where there exist a trailer or caravan or both; have you ever tried reversing a trailer across a median strip?

There are times that one requires the full width of the road to successfully maneuver a caravan or trailer through a gateway. The depth of gutter and curvature of the road are also significant factors in maneuvering successfully.

The length of a caravan, and / or trailer, are also factors.

Median Strips reduce the space for reversing these vehicles".

The current handout on the "Battams Road West" page indicates that a 3.2m lane width allows for a reverse parallel parking manoeuvre. That is insufficient space for reversing a long caravan or a long boat trailer through a gateway!

On another note I have had expressed to me, from other people, that a Median Strip in Battams Road is separating Royston Park from Marden. [It could be described as a 'Mini Berlin Wall'! Ed]

### SPEED LIMIT - 40 KPH

What has happened to the downgrading of the speed limit to 40 Kilometres per Hour not just for the surveyed area but for the total area bounded by Lower Portrush Road, Payneham Road, Stephen Terrace, and the River Torrens?

This <u>MUST BE THE FIRST OPTION</u>, before we waste money on other options unnecessarily!

It also <u>MUST BE POLICED</u> in First Avenue and in Second Avenue for the first two weeks between 0700 and 0900 hours for Adelaide bound traffic, and 1600 and 1800 hours for traffic exiting Adelaide. These are the peak periods.

So what is the hold-up? Why do we not see any progress?

### POLLOCK AVENUE

The short Pavement Bar at the junction of Broad Street and Pollock Avenue to reduce turning speeds is a good idea, as I have seen a number of vehicles "cut" that corner. I had a Double Layout installed at the junction of First Avenue and Battams Road many years ago, and that successfully both stopped the corner being 'cut' and reduced the speed of cornering.

The proposed landscaped one lane slow point at the junction of Pollock Avenue and Battams Road is **NOT REQUIRED** Firstly it goes against Council Policy of Greening the suburbs by the removal of two trees, and secondly as First Avenue and Pollock Avenue are not directly opposite, a roundabout at that intersection would be more effective than what has been proposed

### ADDISON ROAD AND PART BROAD STREET

These roads form part of some Adelaide Metro bus routes, and it proposed that they have installed Landscaped Buildouts opposite each other. Will the gap between one Buildout and its directly opposite Buildout be sufficient for an Adelaide Metro bus to pass unscathed, both now and in the future? One must also consider that Adelaide Metro sometimes use articulated vehicles on these routes.

Another consideration is that the Landscaping of these Buildouts cannot have large plants, such as trees, that their future growth will cause safety problems for Adelaide Metro.

### LANDSCAPED ROUNDABOUTS (aka TREE ISLANDS)

<u>I support</u> the installation of <u>Roundabouts in Battams Road</u> at each junction with First Avenue, Blanden Avenue, Beasley Street, Grivell Road, and River Street. There already exists one at Second Avenue, and one at Sixth Avenue. This means that we only require an additional five roundabouts.

(Fourth Avenue does not connect with Battams Road; Third Avenue and Fifth Avenue provide minimal amounts of traffic).I

First Avenue would incorporate Pollock Avenue because they are so closely aligned.

Blanden Avenue has a fast turn right going downhill into a fast straight road and needs entry speeds reduced..

Beasley Street has a single layout on both sides of its entrance that does little to slow entering turning traffic.

Grivell Road, only because there is plenty of room, and will further slow downhill traffic.

River Street to control the speed of traffic emanating from the close intersection of Seventh Avenue, from which most of the evening traffic emanates.

Roundabouts DO SLOW the speed of the traffic, and provide for safer intersections.

Roundabouts DO NOT DIVIDE COMMUNITIES, as does a Median Strip!

Roundabouts are consistent with the precedent set by St Peters Street, and by Winchester Street that has a roundabout at each intersection with the "Avenues". That has proven itself over the years to be a good measure to calm the speed of vehicles, and to provide a measure of safety.

### LANDSCAPED SINGLE LANE SLOW POINTS AND BUILDOUTS

Single Lane Slow Points and Buildouts that are Landscaped are preferred as we are talking about residential streets, and if the location is correctly chosen can complement a resident's footpath garden that exists presently.

I think that the local community has been playing their individual part in greening their footpath verges. For example the lady at 152 First Avenue Royston Park has led the way in making footpath gardens; she not only established her own, as well as her next door neighbours, and she has now also established gardens on the other side of the road.

I have also seen copies of her gardens in other locations, and my neighbour directly opposite me has established her own footpath garden.

Warning: Should Bicycle Bypasses be provided at Single Lane Slow Points, one must remember that the bicycles of today are often motorised and attain considerable speed. Should the gap provided be too wide then that may permit fully-fledged motor bikes to access those gaps without having their speed calmed, at all!

### MANHOLES

Has any one made a survey of Man Holes that exist in Battams Road? Well I have taken a drive down the hill.

What I found is that there exist three (3) Manholes between Second Avenue and First Avenue that lay in the centre of the road, or very close to centre. I also observed that below Second Avenue there exist a number of Manholes which could be considered too close to the proposed Median. There is nothing mentioned in the Handout about Manholes.

These Manholes will no doubt increase the costs of installing the proposed Median.

### **AUSTRALIA POST**

Close to the corner of Grivell Road, in Battams Road there exists an Australia Post 'Pillar Box' which is cleared on a regular basis. The driver of the vehicle who clears that box has a Security Route that they have to follow. Should a Median Strip prevent them to follow their Security Route, then it is possible that Australia Post may remove such box entirely. That would then be a calamity to the local community.

People are aware of Adelaide Metro routes and the roads upon which they run, but few will be aware of the Security Routes that Australia Post utilises.

Obviously no-one has bothered to check.

### PAINTED MEDIANS - (aka DOUBLE LINES)

The Artist's impression of the entry to Battams Road from Payneham Road portrays some double white lines, over which no vehicle may trespass! So what are the residents in the Royston Park houses supposed to do if they wanted to turn left on to Payneham Road? Drive downhill until they can turn at the Second Avenue Roundabout, or simply just drive across the painted lines and hope the hell that no Traffic Police are passing at the time!

As well as the houses, this includes the Air Conditioning firm on Payneham Road because its Customer car park is entered and exited via Battams Road.

Note: River Street will also have double white lines, over which no vehicle may trespass!

### **IMPROVED STREET LIGHTING**

This is essential where Roundabouts and Landscaped Single Lane Slow Points, and Buildouts have been installed, otherwise the night-time driver may not see them.

### IMPROVED STORMWATER DRAINAGE

I am not aware of any existing problems, however we need to mindful when we install Roundabouts, Landscaped Single Lane Slow Points, or Buildouts that we do not create a problem where none existed hitherto.

### STOPPING THE RAT-RUNNERS

There is nothing in the handout to stop the rat-runners. To hinder those people, all that has been suggested is to install some Angled Slow Points in River Street and in Beasley Street.

By only choosing those two streets, the rat-runners will only divert to other streets that do not have Angled Slow points.

All of the streets that connect Battams to Broad need the same protection, and those streets are Dix Avenue, Blanden Avenue, and Grivell Road; they too need to be considered for Angled Slow Points..

(That just slows the rat-runners, it does not get rid of them. The only way to stop the rat-runners is to close certain key streets!)

Why are we only installing landscaped slow points in part of the Marden area? Why are we not installing landscaped slow points in First and Second Avenues in Joslin and Royston Park?

We too, in Joslin and Royston Park, want the Rat-Runners slowed!

### **MIS-INFORMATION**

On various "Key Plans", Willow Bend is shown as having a road connection to Lower Portrush Road. That is not true. There is, however, a footpath that passes through a green park that connects with Lower Portrush Road.

"Battams Road – retail area – Key Plan" has a notation of a "U-turn facility (between Beasley St and Blanden Ave)". When one turns the page to "Battams Road – central" there is no information of a U-turn. Will there be one, or not?

### IN SUMMARY

\* Many years ago there was an attempt to change that part of Marden between Lower Portrush Road and Battams Road (formerly known as West Marden) to Royston Park. Unfortunately that attempt was defeated because the residents of Royston Park were afraid that their property valuations would decrease. This left an ill feeling by the residents of Marden against those in Royston Park.

The current proposal to install a Median Strip down Battams Road has reignited some of those former bad feelings.

Council should be seen to be keeping peace between its neighbouring suburbs, not reigniting bad feeling. As I expressed earlier, are we building a "Mini Berlin Wall"?

- \* I believe that Council could have done better by employing a consultant to <u>door knock</u> all of the Residents in Battams Road as to their preference for Roundabout or Median Strip! It may have been cheaper, and let us face it, <u>those people</u>, are those most mal-affected.
- \* A letter dated 12 February 2024 told us that... "The Council is now at the stage of installing these devices and you are invited to review the proposed traffic management designs in Marden and Royston Park....", and invited us to a "Drop-in Session". At the Drop-in Session there was no specific information whatsoever concerning Royston Park, and according to some of the people in Marden, they see the people of Royston Park as not contributing to a solution!
- \* The period of Consultation was stated from Friday 16 February 2024 to Friday 15 March 2024 being a period of 29 days, with a Drop-In Session on day 20 of the consultation period. I believe that that session should have been earlier in the consultancy period. It was the first time that those of us who attended saw for the first time the detail what was proposed.

I attended that session, and asked questions of a lady (I later became aware that she was the 'Project Lead') who failed to answer, and moved to a group of other people. After the session had finished I felt that it was not a 'Consultancy'; but a 'Hard-Sell'.

### IN CONCLUSION

\* <u>I SUPPORT</u> The INSTALLATION OF A SHORT PAVEMENT BAR AT THE JUNCTION OF BROAD STREET AND POLLOCK AVENUE, (or a DOUBLE LAYOUT) to reduce turning speeds is a good idea, as I have seen a number of vehicles "cut" that corner.


\* I SUPPORT The INSTALLATION OF ROUNDABOUTS AT

FIRST AVENUE WITH BATTAMS
BLANDEN AVENUE WITH BATTAMS
BEASLEY STREET WITH BATTAMS
GRIVELL ROAD WITH BATTAMS
RIVER STREET WITH BATTAMS,


as it will be a cheaper alternative in the long term, and one that the residents will accept, as it will appear to be in line with the proven precedent set by St Peters Street and by Winchester Street.

\* I <u>DO NOT SUPPORT</u> the installation of any Median Strip <u>WHATSOEVER</u> in Battams Road, (Marden or Royston Park, whichever), as it will be a defining barrier between the people of Marden and the people of Royston Park! Expressed in short as a modern 'Berlin Wall'!

Without prejudice.



E.& O.E



ADOLITYOU

# **YOUR SAY SURVEY**

# MARDEN AND ROYSTON PARK RAFFIC MANAGEMENT DESIGNS

Before completing this survey, please review traffic management designs presented in the information pack via our consultation webpage:

https://www.npsp.sa.gov.au/our community/community consultation

Are you a (please tick all that apply to you):
Resident of Marden/Royston Park
Property owner in Marden/Royston Park
Visitor to Marden/Royston Park
Worker in Marden/Royston Park
Travel through Marden/Royston Park
Your

### YOUR FEEDBACK—

### 1. Please share your comments regarding the traffic management proposal for River Street:

I would like to have a 40 kph speed limit for River Street and suggest, in fact, all off Marden, Royston Park, Joslin, & St Peters should be the same.

River Street between Lower Portrush Road & Broad Street:

- 1) I agree with 3A, landscaped pedestrian island.
- 2) I do not agree with 3B, instead I would like to see two "Flat top road bumps" installed along this section. Perhaps combined with possible road narrowing.

I would like to discourage traffic wanting to enter this road.

I do not want angled slow points on River Street, between Broad Street and Battams Road, If vehicle thoroughfare is made too difficult in one street, it will only divert the traffic to the next easiest street to traverse. Instead I would suggest a combination of raised speed bumps combined with road narrowing, up to three bumps along this section.

I would like to see median strips at all T intersections to slow traffic.







# MARDEN AND ROYSTON PARK TRAFFIC MANAGEMENT DESIGNS SURVEY

### 2. Please share your comments regarding the traffic management proposal for Broad Street:

As stated for River Street (section 1), I would like to see similar traffic calming all the way along Broad Street, right up to Payneham Road. Cars come down the top of Broad Street way too quick and need to be slowed. Once again, I would like to see median strips at the Broad Street and Beasley Street intersection combined with a 40 kph speed limit to slow traffic







### 3. Please share your comments regarding the traffic management proposal for Beasley Street:

As stated for River Street, I would like to see similar traffic calming all the way along Beasley Street, right up to Battams Road.

I would like to see at least four "Flat top road bumps" along this section, with possible road narrowing.





### 4. Please share your comments regarding the traffic management proposal for Addison Avenue:

The traffic treatment along Addison Avenue is reasonable, but you should consider also putting in "Flat top road bumps"

### 5. Please share your comments regarding the traffic management proposal for Battams Road:

I am totally against the proposal for Battams Road. The median strip at 2.6 m wide is ridiculous over large. It's a beautiful wide road, as are many roads in the Joslin/St Peters area. The current proposal is way too cluttered.

I am not against a narrower strip for example, 800 mm or so wide median strip down the center would be acceptable.

A bicycle lane way needs to be clearly marked between the parked cars and the moving cars.

## MARDEN AND ROYSTON PARK TRAFFIC MANAGEMENT DESIGNS SURVEY

I am totally opposed to blocking right hand turns on Battams Road.

I like the wombat crossing near the shops but there needs to be three to four more along the total length of Battams Road and more "Flat top road Bbmps" along this section, with possible road narrowing.

I would like to see Median strips at all T intersections to slow traffic and reduce speed around corners.

Once again a 40 kph speed limit needs to be introduced.



Please share your comments regarding the traffic management proposal for Pollock Avenue:

I don't agree with the Marden and Royston park Traffic Management Designs as proposed. I suggest two "Flat top road Bumps" with road narrowing would be a better option.

### 6. Do you have any further comments about traffic management in Marden or Royston Park?

I live on Grivell Road and have done so all my life. My house is on the W90/91 bus route which already poses risk to traffic when the bus is negotiating turns with parked cars or/and oncoming traffic. The traffic volumes in my area are not of a concern to me. The only change would be 50 kph to 40 kph as per other areas within this council. If there is a choice between your current plan proposal or nothing at all – then I vote for **nothing at all**.

Surely there is some middle ground, that it is not severely impact the locals and be far cheaper. The road treatment you are currently proposing will only increase traffic down Grivell Road (my street), Caleb St and Tippet Ave. It will also hinder emergency vehicles, especially fire brigade. Residents with trailers and/or caravans will have trouble reversing into their driveways in many of the areas in the proposed design.

Currently, I have to contend with the buses constantly coming around my corner. A few years ago, they changed where the buses stop and start from which increased bus volume by 25-30%. Before any of these road proposals were surveyed, a 40 Kph speed limit should have been implemented as per the majority suburbs in the Norwood/Payneham & St Peters Councils area. It should then have been analysed at a later stage, and if necessary, then review other methods of calming traffic.

I work and depending upon what route I take home I come across many road calming devices through the back streets. I have no problems with "Flat top road bumps" with or without road narrowing, speed humps etc. They work well when installed properly. If people are going the speed limit and their cars are roadworthy there will not be extra noise.

We are a house hold of 4 adults, all with cars. Many house-holds have 2 cars. A lot of the traffic in our area are just locals going about their daily work, school drop offs etc.

To sum up I do not want what you are currently proposing. The implementation of 40 kph speed limit should calm traffic and reduce the risk to pedestrians.

Regards




City of Norwood Payneham & St Peters 175 The Parade, Norwood SA 5067

City of Norwood Payneham & St Peters Email Website Socials

Telephone 08 8366 4555 townhall@npsp.sa.gov.au www.npsp.sa.gov.au @cityofnpsp


Thank you for your time in completing this survey, it is much appreciated!



**Photo No.:** 1 – looking north.

View of driveway exit of 46 Battams Rd.

Note position of stobie pole in line with fence boundary.



**Photo No. 2 –** looking west towards 6<sup>th</sup> Avenue.

View of vehicle reversing out of driveway. Only when front of car is in line with stobie pole can turning steering wheel to the left start.



White tape showing boundary location of proposed 2.6M wide landscaped kerbed median.

**Photo No. 3 –** looking west towards 6<sup>th</sup> Avenue.

View of vehicle reversed out of driveway. Note that rear wheels have already "breeched" the proposed new boundary. An additional reverse/forward manoeuver may be needed to negotiate the narrower street width. This would be a safety concern.

# APPENDIX: CONSULTATION MATERIALS DISTRIBUTED IN THE STUDY AREA

The consultation materials comprised a tenpage information pack and a survey, both accessible online and in hard copy. Hard copies were distributed to residents upon request, either through hand delivery or made available for collection at the information session.w




# **Attachment D**

Consultation Report for Proposed Traffic Management Devices in Marden and Royston Park

15/3/2024

Mayor Bria, Councillors Holfeld and Knoblauch,



Please accept the enclosed petition opposing the proposed Median Strip in Battams Road. At the Community meeting to discuss the proposed traffic management plans for this area it became apparent that you often hear from some dissatisfied residents about increased traffic flows and speeding in the area.

Of course you do not have people who are satisfied with the level of traffic on roads into and within our suburbs, regularly ringing or writing to say they are content with how things are going, or how much they enjoy the easy access to their homes, businesses and parks by car, bicycle and on foot that is afforded by the wide streets in our suburbs because people only act when they have a problem.

Mr. Knoblauch indicated to me that he would give more weight to a letter against the proposal if it was from more than one person, so I placed this petition in the Marbella Cafe during the final week of the community consultation period and collected 35 signatures for your consideration in future discussions of this matter.

I understand that in order to satisfy the complaints you have received, to respond to concerns about the speed of some drivers, and to utilise the efforts and financial investment expended on design and consultation some traffic management in the area will be required.

The community feedback in 2022 indicated that the majority of respondents were not in favour of road closure devices. The proposed unbroken median strip across every intersection except 2nd 6th and 9th Avenues amounts to a road closure device, not the 'landscaped islands' that respondents were positive about.

Most residents of Battams Road will not have access to their homes or anything on the other side of the street without driving around additional blocks to get to their side of the road. This will increase traffic flows on both 2nd Avenue and 6th Avenue and other side streets, not decrease them.

People with a caravan or similar vehicle will not be able to reverse it into their driveway. Loss of parking particularly in central Battams Road which is already in short supply will have a negative impact on the businesses there.

Lack of any ability to overtake cyclists, (who are forced into the path of traffic), pass a rubbish truck, or go around any maintenance of street trees or power lines without taking a detour because there will be no room in Battams Road to pass the trucks, will all cause delays and frustration to residents and danger to cyclists.

I am one of many residents who sincerely hope this part of the proposed traffic management strategy will be rejected. It will be a burden on residents, it will be impractical, not result in less traffic, and will be very expensive to install and maintain.

at Mycho

Yours sincerely

Anna Mycko 92 Battams Road Marden annamycko@adam.com.au

We the undersigned residents of Marden and Royston Park hereby inform NPSP Mayor and our Council Representatives that we are opposed to the installation of an unbroken median strip in Battams Road.

By blocking every side road except Sixth Avenue and Second Avenue this road treatment will cause significant inconvenience and disruption to residents accessing their homes and will result in increased traffic flows on Sixth Avenue, Second Avenue, Pollock Avenue, Broad Street, Dix Streets, and Hooking Avenue as all direct routes are blocked off and residents are forced to find other routes to enter their homes and to exit and enter our suburbs.

We hereby ask you to vote against the installation of this road treatment in future Council meetings.

Name	Address	Signature
Deanna Avery	59a Battams Rd, Royston PK	Nia.
Anna Mycke	92 Battoms Rd Mardon	a's Mychro
Danielle Angelino	59a Baltams Rd Rayston PK	Of-
Amanda Meshov	123 Second Ave Royslan PK	allesh
Sarah Mestroli	123 Second Ave Royston Park	Restros
Pattaras. + Grang Metal	59 2 Botton Rd Royston PK	A
HTAN	141 Third Are Naycher Bu	Mr.
Giften, Chris	59a Batlams Rd.	
L. STALTARI	59 Barlams Rd	L La
anna potto	7th Ave	Av potto
Wicolas PICHOW		TOWN
Corinna Koch	28 Vagnoni Avenue PARADISE 121 Third ALL ROYSTA PORK	CHR
Michael Janitz	I Wer Court Marden 50%	ab Jank
Margaret Santz	1 word card Na Jen 5870	M Garity.
		SRanderson
Pavid Anderson Petlef Phodrya	Well's Coxent Vally View	
	Words Rd Hampston Edle	
Sam Anderfen	17 Batenell Rd Elandale	Stadyon
grace pervotta.	59 Baltams Road	Elmoke.
carpin fundher	59ê Balburs Road	Colo 11
Chril Cooper	Besupar 1 am	Cong!
HOWARD NORWAN	11000	
Teresa Mitolo	15 Redford St., Vale Park	ed me
Frank Mitolo	15 Redford St, Vale Park	xus_
Mingjun Wei	16 George Ce, Adelarde	Mingjun
RAY LEWIS	15 Carnet PL W/Vale	Offen
		RPL.
Jom Avery	14 Hephurn street Broodview	TIA
Chris Angeline	50 Balton Asa Hamilang lave	C. Aaro
Avagueni	78 Battama Rd Marden	A Jalpan
Julia Orisena	46 Thomas Ave ST MORRIS	

Name	Address	Signature
perer I.	Dair Driver	of the
andy Pationa	92 Extans Pol Marden	Attaket

### 4. OTHER BUSINESS

(Of an urgent nature only)

### 5. **NEXT MEETING**

Tuesday 15 October 2024

### 6. CLOSURE